
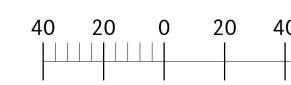
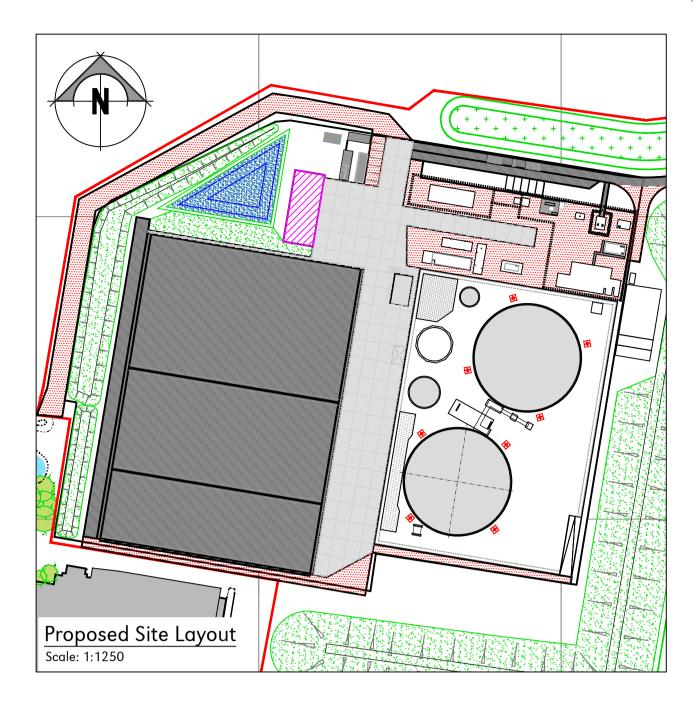


Proposed Manure Store Floorplan Scale: 1:50

1:50-DRAWING SCALE REFERENCE (m) 1:1250-DRAWING SCALE REFERENCE (m)







GENERAL NOTES:

- 1. All dimensions noted are in meters unless stated otherwise. 2. All levels to be above Ordnance Survey Datum defined levels (A.O.Dm) unless noted otherwise.
- Do not scale from this drawing, if dimensions are not clear ask.
 This document has been created in accordance with Plandescil Ltd. Terms & Conditions along with the scope of works provided by the client to Plandescil Ltd. Any use of this document other than for its original purpose is prohibited, Plandescil Ltd. accept no liability for any third party uses of this document. 5. Plandescil Ltd. to be immediately notified of any suspected
- omissions or discrepancies. 6. This drawing is to be read in conjunction with all other relevant
- documents relating to the project. 7. Refer to Plandescil Ltd Drawing '27249 - 620 Rev B - Proposed Manure Store Elevations'.

KEY Proposed Manure Store 24m x 10m					
		FOI	R P	LANNING	
B A O Rev	22-06-22 06-09-21 26-08-21 Date	MJP MJP - Rev By	OAJ OAJ OAJ Chkd	Minor Amendments To Site Layout Minor Amendments To Site Layout First Issue Description	
	ρ	la		descil	
		•	ad Attle	borough Norfolk NR17 2BW 52001 Fax: (01953) 456955	

civil / structural / environmental / surveyir

Client

Burden Bros

Project

Proposed AD Plant, Deal Farm, Kenninghall Road, Bressingham, Diss, IP22 2HG

Drawing Title

Proposed Manure Store Floorplan

Scale U.N.O. D	ate Drawn	Ву
As Noted (A1) A	ugust 2021 JM	
Drawing No. 27	'249/621 ^{Rev} I	В