

Cabinet

Agenda



Members of the Cabinet:

Cllr J Fuller (Chairman)

Cllr K Mason Billig (Vice Chairman)

Cllr A Dearnley

Cllr R Elliott

Cllr G Minshull

Cllr L Neal

Cllr A Thomas

Leader, External Affairs and Picy

Governance and Efficiency

Finance and Resources

Customer Focus

Clean and Safe Environment

Stronger Economy

Better Live

Date & Time:

Monday 26 September 2022 9.00 am

Place:

To be held in the Council Chamber at South Norwich, NR15 2XE

Contact:

Claire White tel-(01508) 53 69

Email: committee.s. \(\text{\text{kandbroadland.gov.uk}}\)

Website: www.southneolkandbroadland.gov.uk

PUBLIC A TEN ANCE:

This eting to be live streamed for public viewing via the following link:

ps://www.yolybe.com/channel/UCZciRgwo84-iPyRImsTCIng

a member of the public would like to observe the meeting in person, or speak on an ago ada item, please email your request to

committee.snc@southnorfolkandbroadland.gov.uk, no later than 5.00pm on Wednesday 21 September 2022.

Large print version can be made available

If you have any special requirements in order to attend this meeting, please let us know in advance.



AGENDA

- 1. To report apologies for absence;
- 2. Any items of business which the Chairman decides should be considered as a matter of urgency pursuant to section 100B(4)(b) of the Local Government Act 1972. Urgent business may only be taken if, "by reason of special circumstance" (which will be recorded in the minutes), the Chairman of the meeting is opinion that the item should be considered as a matter of urgency
- 3. To receive Declarations of interest from Members

(Pleas see grance - age 4)

4. To confirm the minutes from the meeting of Cabin theld on 11 3 2022

(attached – page 6)

5. Starston Neighbourhood Plan - Consideration of Examiner's Report;

(attached – page 16)

6. Tivetshall Neighbourhood Plan – Conteration f Examiner's Report;

(attached – page 70)

- 7. Diss and District Neighbothood Plan Submission; (attached page 136)
- 8. Update to the page 298)
- 9. South Shalk Allocations Scheme: Family Connection; (attached page 319)
- 16 Awarding Contracts in Relation to the Mobilisation of the Horizon Centre;

(attached – page 323)

11. Ising Intelligence to achieve a First-Class Customer Service;

(attached – page 327)

12. Annual Re-Ratification of Strategy for Norfolk Strategic Flood Alliance;

(attached – page 338)

13. Public Space Protection Order – Dog Fouling; (attached – page 346)

14. Cabinet Core Agenda;

(attached – page 355)

15. Exclusion of the Public and Press;

To exclude the public and press from the meeting under Section 100A of the Local Government Act 1972 for the following items of business on the grounds that they involve the likely disclosure of exempt information as defined in paragraph 3 of Part Schedule 12A to the Act (as amended)

16. Stray Dog Collection Contract;

(NOT FOR PUBLICATION by virtue of paragraph 3 of Part 1 of Schedule 12A t the Local Government Act 1972)

(Nort Cached page 358)

17. Options on Provision of a Future Fraud Service

(NOT FOR PUBLICATION by virtue of paragraph 3 of Part of Schedule 12A of the Local Government Act 1972)

(report attached – page 362)

DECLARATIONS OF INTEREST AT MEETINGS

When declaring an interest at a meeting Members are asked to indicate whether their interest in the matter is pecuniary, or if the matter relates to, or affects a pecuniary interest they have, or if it is another type of interest. Members are required to identify the nature of the interest and the agenda item to which it relates. In the case of other interests, the member may speak and vote. If it is a pecuniary interest, the member must withdraw from the meeting when it is discussed. If it affects or relates to a pecuniary interest has, they have the right to make representations to the meeting as a member of the public but must then withdraw from the meeting. Members are also requested when appropriate make any declarations under the Code of Practice on Planning and Judial makers.

Have you declared the interest in the register of interests as a ped niar nterest2 If Yes, you will need to withdraw from the room when it is discussed.

Does the interest directly:

- 1. affect yours, or your spouse / partner's financial position
- 2. relate to the determining of any approval, consent, licent registration in relation to you or your spout / partner?
- 3. Relate to a contract you, or your spore / parer have with the Council
- 4. Affect land you or your spouse / partner own5. Affect a company that you or your partner own, on the a shareholding in

If the answer is "yes" to any of the above, likely to be pecuniary.

Please refer to the guidance ven on declaring ecuniary interests in the register of interest forms. If you have a cuniary interest, you will need to inform the meeting and then withdraw from the me it is discussed. If it has not been previously declared, you will also need to notify the Marian Officer within 28 days.

or relate any pecuniary interest you have already Does the interest declared, or an intent you have dentified at 1-5 above?

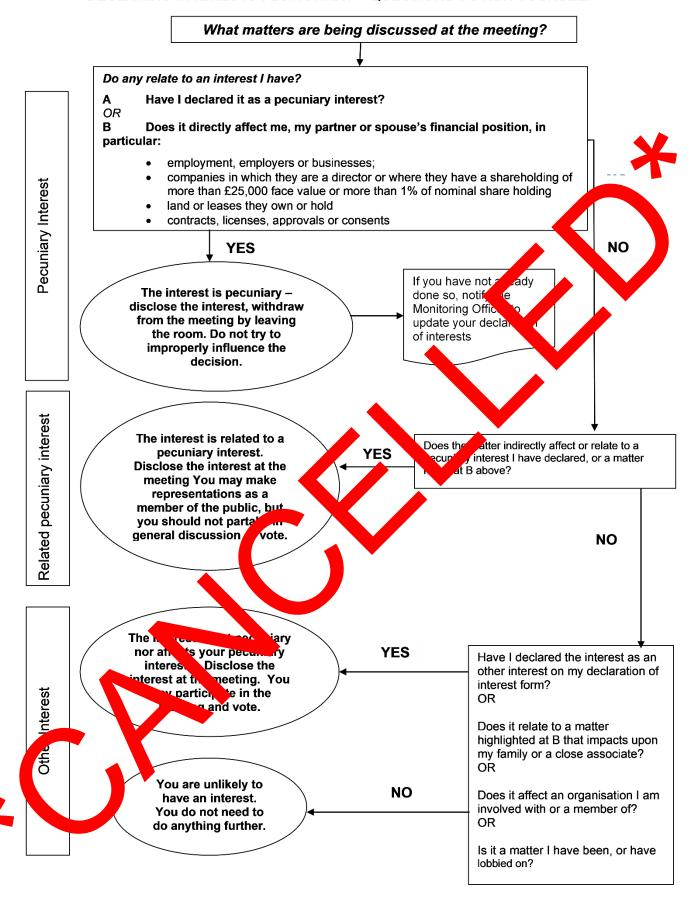
If yes, you eet inform e meeting. When it is discussed, you will have the right to make repreentation the meeting as a member of the public, but you should not partake in general discussion or vote.

is the interest it related to any of the above? If so, it is likely to be an other interest. You will ne to declare the interest, but may participate in discussion and voting on the m.

Have you made any statements or undertaken any actions that would indicate that you have a closed mind on a matter under discussion? If so, you may be predetermined on the issue; you will need to inform the meeting, and when it is discussed, you will have the right to make representations to the meeting as a member of the public, but must then withdraw from the meeting.

FOR GUIDANCE REFER TO THE FLOWCHART OVERLEAF. PLEASE REFER ANY QUERIES TO THE MONITORING OFFICER IN THE FIRST **INSTANCE**

DECLARING INTERESTS FLOWCHART – QUESTIONS TO ASK YOURSELF





Agenda Item: 4

CABINET

*

Minutes of a meeting of the Cabinet of South Norfolk Council, held or Monday 11 July 2022 at 9.00 am.

Committee Members

Present:

Councillors: J Fuller (Chairman), A Deaney, R Ellic

K Mason Billig, G Minshull and A Tharas

Apologies: Councillor: L Neal

Other Members in

Attendance:

Councillors: T Laidlaw

Officers in The Managing Director (T Holden), to Director of Place Attendance: (P Courtier), the Assistant Director for Community

Services (S Prelan), the resistant Director for Economic Growth (Governon) the Assistant Director of Finance (R Fincham), the Assistant Director of Individuals and Families (M Freshouse) the Assistant Director for Regulatory (N Freshouse), the Deputy Monitoring Officer (Mockford), the Schior Community Planning Officer (R Stuires), the Logramme Manager – Economic Growth (Degillie-Murgen) and the Democratic Services Manager

C M

members of the Council's Peer Review team were also in attendance.

APC GIES

A loges were received from Cllr L Neal.

3023 DECLARATIONS OF INTEREST

Cllr A Thomas declared an "other" interest" as the local member for Long Stratton, with regard to minute 3027, the Greater Norwich Strategic Investment Fund, and discussion relating to the Long Stratton bypass.

3024 MINUTES

With regard to minute number 3012, regarding the East Anglia Green Project, the Chairman requested that the typographical error in the eight paragraph, be corrected to read Mr (not Cllr) Spratt.

Subject to this change, the minutes of the meeting of the Cabinet held June 2022 were agreed as a correct record.

3025 REDENHALL WITH HARLESTON NEIGBOURHOOD PLANCE CONSIDERATION OF THE EXAMINER'S REPORT

Members considered the report of the Senior Community Parting Officer, which presented Cabinet with the Independent Examiner's report in relation to the Redenhall with Harleston Neighbourhood Plant

The Senior Community Planning Officer reminded Calmet of the background to the report and explained that following the six-week consultation period, twenty representations had been received. These, along with the Plan, had been submitted to the independent examiner to consideration. In response to a query, he explained that could Counet approve the recommendations as detailed in the examiner's report onen the subsequent referendum would take place in mid to english explain.

Members noted that the examine and made only a few recommendations and that officer were content with the suggested modifications.

The Chairman companded all those involved in the production of the Plan, which he can be the references to the sense of place and green environment, in addition to the place infrastricture of the buildings.

Calchet Jems, is endorsed the Chairman's comments, and it was suggested that a document was a good example for other towns and parishes wanting to formulate their own Neighbourhood Plan. Members also acknowledged the hope abount of work carried out by volunteers in producing the Plan, and hoped that the referendum would bring a positive outcome for the town.

it was then unanimously

RESOLVED:

Tο

- 1. Approve each of the recommended modifications to the Redenhall with Harleston Neighbourhood Plan, as detailed within the examiner's report.
- Agree to publish a Decision Statement setting out the Council's response and announcing the intention for the Neighbourhood Plan to proceed to a referendum.

The Reason for the Decision

Cabinet is satisfied with the recommended modifications from the independent examiner.

Other Options Considered

None.



3026 GREATER NORWICH LOCAL PLAN GYPSY AND TRAVELLER FUSED CONSULTATION

Members considered the report of the Principal Planning office, which cought Cabinet approval to undertake a public consultation regarding the possible allocation of Gypsy and Traveller sites in the Greater Norwich Lead. lan (GNLP).

Cabinet noted that the proposed consultation would run be freen 25 July and 7 September and the results would then a considered by the independent inspectors who were running the examination of the CALP.

The Chairman explained that by did not accept that the responsibility for the consideration of the consultation responses should fall to the inspectors, as he believed it was not a modification in the Plan, but an entirely new "limb". He was further dissatisfied that the inspector had indicated that unless pitches were identified and consulted upon, the entirety of the Local Plan would fail. He felt this was unreadonable and prossly disproportionate and should be challenged.

Turning to the proposed pitches, the Chairman referred to GNLP 5007, a 62-hectare sixtured where it was proposed that 1 hectare be allocated for Gypsy are Traveller sites. The Chairman felt it unacceptable that there we no indicate of where the 1-hectare site would be located, and also that the 18 pulpes we contingent to the allocation of the rest of the site for 1800 hours. The chairman strongly opposed this proposal and stressed that this was contingency site only and had been consulted upon on that basis.

The Clairman therefore stressed that he could not support the consultation in its surrent form, and he believed instead that a single-issue review should be urgertaken. He referred to the Council's excellent record in the provision of ones and stressed that the work to find suitable sites should continue.

Cabinet members echoed the concerns of the Chairman and emphasised the need to find sites through an open and transparent process. Despite not wishing to proceed with the consultation, members stressed that their commitment in finding appropriate sites remained undiminished.

Cllr T Laidlaw, local member for Costessey, advised that the Town Council had been surprised at the proposal GNLP 5007, explaining that it was currently involved in negotiations for new allotments and a community centre

at the north west area of the site. There had been concerns that these new proposals would impact on these negotiations. There were also concerns that the proposed site was very near the existing Roundwell site, and that there was too much of a concentration of sites in one area.

In response to queries, the Director of Place confirmed that the consultation could not proceed without agreement from all of the Greater Norwich authorities. He believed that the risk in failing to consult at this stage, was mitigated by the Council's clear commitment to finding sites.

RESOLVED:

- 1. That the Council does not support the Focused Consultation port a rafted;
- 2. To recommend to the Greater Norwich Development Partry ship that a single-issue review is undertaken, taking in to account the points alsed at South Norfolk Council's Cabinet meeting

The Reason for the Decision

That appropriate sites be found through a clear and enspared process, which would not unfairly impact on the rest of the Local decision.

Other Options Considered

To proceed with the consultate

3027 CITY DEAL BORROTING AND THE TABLISHMENT OF THE GREATER NORWICH STRATE IC INVESTMENT FUND;

Members considered the sport of the Director of Place which sought agreement from Cocceil to give authority to Norfolk County Council to draw down on the Public Work Loans Board, to create a recyclable fund to support to al infrastructure projects, as agreed in the Greater Norwich City Deal.

The Direct of Place explained that the proposals would allow the lead authority to invest in specific projects and that they would then be responsible for securing the repayments, which would be paid into the new Strategic Investment Fund. Members noted that the repayments to the Public Work Lons Board would be paid from the Infrastructure Investment Fund, which was funded through the receipt of Community Infrastructure Levy (CIL).

Cllr A Thomas expressed her support for the proposals, explaining that the proposed funding structure would enable the Long Stratton bypass project to progress.

RESOLVED:

TO RECOMMEND THAT COUNCIL

1. Gives authority to Norfolk County Council, as the Greater Norwich Growth Board's Accountable Body, to drawdown up to £20m from the Public Work

Loans Board to create a recyclable fund to support local infrastructure projects as agreed in the Greater Norwich City Deal, subject to the following conditions:

- The loan is used to create a fund, which will accelerate the delivery of infrastructure projects within the parameters defined within Community Infrastructure Levy legislation.
- Repayment to be made from the Infrastructure Investment Fund pooled CIL.
- The fund will be available to any of the Greater Norwich partners and as lead authority and secured in a borrowing agreement with Norfac County Council, which will include an agreed repayment schedule and book stop date.
- Repayments from the lead authority would be made into a new recycle.
 Strategic Investment Fund.
- Due diligence and legal arrangements regarding the ben fit ary project will be the responsibility of the lead authority.
- 2. Agrees the draft legal agreement that will combound future pooled Community Infrastructure Levy income as repayment against the drawn own of up to £20m through the Greater Norwich City Deal (amount of be drawn in stages see Appendix D and E)
- 3. Subject to recommendation 2 upon each state draw down totalling no more than £20m, the GNG to be granted delogated authority to sign the legal agreement together with the s151 of cers, under the direction of Norfolk County County, the Arguntaille Body and in accordance with their signed Joint Vorking Agreement.
- 4. Agrees that the GIVB be given delegated authority to manage the allocation of the City sall borr wing and later, governance of the Strategic Investment Fund to line which the draft Terms of Reference Appendix A and B.

The Reason the Decision

To llow accelerated delivery of strategic infrastructure projects.

Othe Options Considered

Nd e.

3028 REGULATORY ENFORCEMENT POLICY

Members considered the report of the Environmental Protection Manager, which sought Council approval for a new overarching Enforcement Policy.

The Portfolio Holder, Cllr G Minshull, commended the report to members, explaining that the new policy was based upon good practice demonstrated by other councils across the country.

The Assistant Director of Regulatory referred members to the proposed policy at Appendix 2 of the report. He explained that the Council was still awaiting the results of a legal review, and although he was not expecting any major changes, he proposed that the approval of any minor amendments be delegated to himself in consultation with the relevant portfolio holder.

Members welcomed the new policy and noted that as a joint policy with Broadland, it would also provide efficiencies for the One Team.



During discussion, the Chairman referred to paragraph 9 of the document, and it was suggested that where examples of categories were give, a caveat of "not limited to" should be included.

It was

RESOLVED:

TO RECOMMEND THAT COUNCIL

- 1. Agrees the adoption of the proposed overarching Enforcement Policy at Appendix 2 to replace the existing overarching entocement policy, retaining its other existing thematic enforcement policies.
- 2. Delegates authority to the Assignant Director of Regulatory in consultation with the Portfolio Holder for Cean and Sa. Epinonment, to enact any amendments advised by the Legal cam, foliowing the completion of its review.

The Reason for the **Ecision**

To establish good practice and positive enforcement.

Other Options Co. iderec

None

3029 SHEREP SERITY FUND INVESTMENT PLAN

Memiors considered the report of the Strategic Growth Project Manager and the Programme Manager – Economic Growth, regarding the submission of an investment plan in order to access South Norfolk's UK Shared Prosperity End (UKSPF) allocation.

The Chairman explained that the Council had been allocated £1,570,485 of the Shared Prosperity Fund, subject to a compliant investment plan being submitted. Members noted that the proposed plan would focus on three principal interventions; one from each of the following investment priorities:

- Communities and Place
- Support for Local Business
- People and Skills

The Programme Manager outlined in more detail the objectives of each investment priority and the areas where funding would be directed. She explained that the apportionment of funding was still being worked through, although it was estimated that one third would be directed to business support, a half to support the Pride in Place work programmes and the remainder to be invested in People and Skills.

Clir A Dearnley welcomed the proposals but also queried the apportion of capital and revenue spend, and also whether the necessary dearnes could be met over the three-year period. The Programme Manage agreed that very careful financial monitoring would be required. She divised but the amount of capital spend could be increased, should there has a need and too reason for doing so.

The Chairman commended the proposed investment plan an suggested that it added value to existing work streams. It was

RESOLVED:

To

- 1. Approve the principal areas of restment as some within this report.
- 2. Delegate to the Director of Place; consults on with the Section 151 Officer, the Managing Director and the Lead of the Council, for the sign off and submission of a three year investment, can to meet the requirements of the UKSPF.
- 3. Delegate to the Director of to finalise the initial and ongoing Governance arrangements for the UKSPF.
- 4. Delegate to the Director of Place, in consultation with the Section 151 Officer, the maging Director and the Leader of the Council, to make any non-substantial banges to the investment plan as required the Department of Leveling up Housing & Communities and to sign the contract and accept the terms of the UKSPF, subject to appropriate legal advice.

De gate to the Director of Place, in consultation with the Section 151 Officer, the Managing Director and the Leader of the Council, for the commitment and expenditure of the Council's allocation of UKSPF in line with the investment plan.

The Reason for the Decision

To ensure that the Council is able to access the UK Shared Prosperity Fund.

Other Options Considered

None

3030 ECONOMIC GROWTH STRATEGIC PLAN

Members considered the report of the Programme Manager – Economic Growth and the National Management Trainee, which presented members with the Economic Growth Strategic Plan 2022-27, for approval.

The Programme Manager outlined the key areas of the Plan, explaining it focussed on the actions that needed to be taken over the next five years to secure long-term success. Members noted that progress against tions would be presented in future as part of the Council's existing performance management structure.

The Chairman commended the Plan, which he felt to be control of concine, providing a clear path for future delivery. He suggested that the use a local photographs to provide real life examples, would enhance the formula of the concine.

It was

RESOLVED:

TO RECOMMEND THAT COULCIL approves the adopts the Economic Growth Strategic Plan 2022 – 327 are use of the South Norfolk Summary as an externally facing document, so ct to mirror amendments.

The Reason for the ecision

To address local parries to grow and to ensure local priorities and opportunities are address.

Other Opening ted

Nadopt the plan

EGY PROCUREMENT

Member's considered the report of the Leisure Business Development Marager, which sought approval to install an EGYM suite into the fitness ace at the Wymondham Leisure Centre, utilising S106 monies, specifically designated for use at the leisure centre for improvement initiatives.

Members noted that an exemption from procurement procedures was required, with EGYM being the sole supplier of equipment which could connect with the Council's existing cardiovascular equipment.

The Portfolio Holder, Cllr R Elliott, commended the report, explaining that the new equipment would give the Council a competitive edge to attract and

retain new members. It would also provide the opportunity to obtain referrals for rehabilitative exercise work.

Members welcomed the proposals, and it was

RESOLVED:

To grant a procurement exemption for the purchase of an EGYM suite on the grounds that EGYM is a unique supplier and the only supplier of this type equipment that connects to the current cardio equipment that South orfolk Leisure have in all centres.

The Reason for the Decision

To ensure that the Council's leisure facilities remain contitive

Other Options Considered

None

3032 CABINET CORE AGENDA

Members noted the latest verton of the Cabinet ore Agenda.

It was noted that the submission of the Wyslondham Neighbourhood Plan had slipped from early Sectember to late the poer.

Members suggested but following the earlier decision regarding the Greater Norwich Local Pla Gypt and Laveller Focused Consultation, an update regarding the Local can might be appropriate in late September. It was also noted that tech regarding to the move to the Horizon Centre might also be required at the same meeting.

3033 EXELUTION THE PUBLIC AND PRESS

It was **ESOLVED** to exclude the public and press from the meeting under Section 100A of the Local Government Act 1972 for the following item of but ness on the grounds that it involved the likely disclosure of exempt information as defined in paragraph 3 of Part 1 of Schedule 12A to the Act (as amended)

3034 GARDEN WASTE DISPOSAL CONTRACT PROCUREMENT

Members considered the *exempt* report of the Internal Consultancy Lead – Waste, regarding the joint procurement for the processing of garden waste, with Broadland, Breckland and Norwich City Councils.

It was

RESOLVED:

To agree the recommendations as outlined at paragraph 8 of the report

The Reason for the Decision

To secure a garden waste processing contract.

Other Options Considered

None.

(The meeting concluded 10.10m)

Chairman



Agenda : 5

Cabine

26 Screems r 2022

Starston Neighbourhood Plan – Consideration of Examiner's Report

Report Author(s): Richard Squires

Senior Community Planning Cicer

(01603) 430637

richard.squires@southnorfolkandbandland.gov.uk

Portfolio: External Affair and Police Stroper Economy

Ward(s) Affected: Beck Dick burgh Scole

Purpose of the Report

South Norfolk Council has received the irrependent examiner's report in relation to the Starston Neighbourhood Programmer suggests several recommended modifications to the Neighbourhood Plan and concludes that, subject to these modifications, it should programme referendum. South Norfolk Council should now decide whether it is satisfied with these recommendations.

Recommendations:

1. Calchet approve each of the modifications to the Starston Neighbourhood Plan as so out within the proposed Decision Statement (Appendix 3) and to publish this Statement, announcing the intention for the Neighbourhood Plan to proceed to a cerendum subject to these modifications.

1. Summary

- 1.1 South Norfolk Council has now received the report of the independent examiner appointed to inspect the submitted Starston Neighbourhood Plan (see Appendix 1). In accordance with paragraph 12 of Schedule 4B of the Town & Country Planning Act 1990, South Norfolk Council should now decide on what action to take in respect of each of the examiner's recommendations.
- 1.2 The examiner has recommended nine modifications to the Neighbourh of Pracin order to ensure it meets the Basic Conditions of neighbourhood planting. On the basis that these modifications are made, the examiner is satisfied that the Plan should proceed to a referendum.

2. Background

- 2.1 The submitted Starston Neighbourhood Plan (which can be viewed here) was approved by South Norfolk Council in January 2022. This was to will by a statutory six week publication period in which the run and its supporting documents were made available for inspection and seriect to representations from the public and stakeholder bodies. This was in accordance with Regulation 16 of the Neighbourhood Planning (General) Regulations 2012.
- 2.2 During the six week publication period, which tack place between 21st January and 4th March 2022, a total of the y-one opresentations were received from fourteen different organisations/in living als (click here for details of responses). These representations were submit of, along with the Neighbourhood Plan and supporting information of the independent place xaminer, Mr Derek Stebbing, the appointment of whom has confirmed by south Norfolk Council in early March.
- 2.3 The examination has conducted your written representations during April/May 2022 (the examiner deciding that the large would not be required).

3. Current pos ion/finama

- 3.1 The remember modifications are set out in the examiner's report (see Appendix 2), we'ver, for ease of reference, all of the examiner's recommendations and the proposed responses from South Norfolk Council are set out in a Decision Statement, comprising Appendix 3 to this report.
- 3.2 Eac of the recommendations involves modifying the wording of policies/ supporting text within the Neighbourhood Plan, in order to bring the document in with the Basic Conditions of neighbourhood planning, as set out in paragraph 8(2) of Schedule 4B to the Town and Country Planning Act 1990. None of the Neighbourhood Plan policies have been recommended for deletion.
- 3.3 During the regulation 16 publication stage, South Norfolk Council submitted eight representations relating to different elements of the submitted Plan. These representations, the examiners recommendations relating to the respective elements of the Neighbourhood Plan, and some subsequent commentary from Council officers for the purposes of this report, are available to view within

Appendix 2. Based on the concerns raised by the Council during the Regulation 16 consultation stage, officers do not consider that these issues would necessitate a proposal being made by the Council to take a different view to that of the examiner. Officers are satisfied that the examiner's modifications meet the Basic Conditions.

- 3.4 There are two minor, factual errors which officers have identified, relating to Port STA7 'Local Green Spaces' and the associated Appendix C. These amendments are required in order to correct the references to paragraph numbers in the National Planning Policy Framework.
- 3.5 Following the examiner's report being issued, discussions took place between Council officers and the Neighbourhood Plan steering group to discuss the effect of the Inspectors recommendations. Following these discussions the Neighbourhood Plan Steering Group has indicated it is prepare to accept the modifications. It is this process that has caused the slight delay to the caminer's recommended being reported to Members.
- 3.6 For the reasons set out in Appendix 2, officers do not possible recessary to take a different view to the examiner in respect of the recommend modifications.

4. Proposed action

- 4.1 It is proposed that South Norfolk Source approves the examiner's recommended modifications as detailed in his report in addition to the two minor, factual amendments discussed bove, and a thorities the Neighbourhood Plan to proceed to a referending within the neighbourhood area.
- 4.2 For the purpose of clant. Appendix 4 sets out the proposed boundary to Policy STA5, based on the recommendary modification of the examiner.
- 4.3 Following this ficers will publish the Council's Decision Statement on its website at Inotify State on Parish Council and those individuals and organisations with responded at the Regulation 16 publication stage.
- 4.4 This will full the Norfolk Council's obligations in terms of paragraph 12 of School 4B of the Town & Country Planning Act 1990.

5. Other options

- So in Norfolk Council could decide not to approve either one of the examiner's recommendations, should it wish, and make alternative proposals. However, such action would only be justified where there was a clear and justified reason for making the alternative proposal based on the need to ensure the Neighbourhood Plan meets the Basic Conditions.
- 5.2 Furthermore, should the local planning authority propose to make a decision that differs from any of the examiner's recommendations (and the reason for the difference is wholly or partly as a result of new evidence or a new fact or a

- different view taken by the authorities about a particular fact) then the local authority:
- (a) is required to notify all those identified in the Neighbourhood Plan consultation statement about this position and invite representations over a six week period;
- (b) may refer the issue to an independent examination if it is considered appropriate.
- 5.3 As set out in Section 3 of this report, officers do not consider that are of the examiner's recommended modifications would prevent the Neighbour god Plan from meeting the Basic Conditions set out in paragraph 8 of Scredule 4. of the 1990 Act.

6. Issues and risks

- 6.1 **Resource Implications** Officers will be required a publish the Locision Statement online and send a copy to the Parish Council and provious consultees.
- The preparation for and holding of the local referendum was demand a significant amount of officer time, particularly free within the Electrical Services team and, to a lesser extent, the Place Shaping cam. This is the place from the existing staff resource.
- The Council is required to per for the referencem and this will be met from within the existing budget. The average cost of a deighbourhood Plan referendum is approximately £4,500 of is worth noting that the Council is currently able to claim £20,000 from DLUHC or each Neighbourhood Plan that has been approved to proceed to a referendum.
- 6.4 **Legal Implications** the procedures highlighted within this report follow legislation are highlighted Planning (General) Regulations 2012 (as amended) and Schedule 4B of the Town & Country Planning Act 1990.
- 6.5 **Equality polications** An Equalities Impact Assessment has been completed on the sub-rine Neighbourhood Plan.
- 2.6 Environmental Impact Habitats Regulation Assessment and Strategic Environmental Assessment Screening Reports have been produced for the Plan and greed with the Environment Agency, Historic England and Natural England.
- 6. The Plan is not likely to have any impacts on crime and disorder, nor is it likely to have any impacts on disadvantaged groups.
- 6.8 **Risks** No other particular risks associated with the Neighbourhood Plan are identified.

7. Conclusion

7.1 It is proposed that Cabinet approve each of the modifications as detailed within the proposed Decision Statement (Appendix 3) and approve the Neighbourhood Plan for a referendum within the neighbourhood area, subject to these modifications.

8. Recommendations

8.1 Cabinet to approve each of the modifications to the Starston Neighbourhood Palas set out within the proposed Decision Statement (Appendix 3) and to publish this Statement, announcing the intention for the Neighbourhood Plan a proceed a referendum subject to these modifications.

Background papers

Starston Neighbourhood Plan – Submission Version
Starston NP Regulation 16 Consultation Responses

Appendix 1: Starston Neighbourhoo Plan Impepende Examiner's Report

Appendix 2: South Norfolk Council Representations and examiner responses

Appendix 3: Starston Neighbourhood Plan Proposed Decision Statement

Appendix 4: Proposedrevision to Police STA5 boundary







Independent Examiner: Derek Stebbing BA (Hons) DipEP MRTPI

Date of Report: 26 May 2022

Contents

Main Findings - Executive Summary	3
1. Introduction and Background	3
Starston Neighbourhood Development Plan 2022-2042	3
The Independent Examiner	
The Scope of the Examination	_
The Basic Conditions	
2. Approach to the Examination	6
Planning Policy Context	6
Submitted Documents	
Preliminary Questions	8
Sita Vicit	Q
Written Representations with or without Public Hearing	9
Modifications	9
3. Procedural Compliance and Human Rights	9
Qualifying Body and Neighbourhood Plan Area	9
Plan Period	9
Neighbourhood Plan Preparation ar Consulation	
Development and Use of Land	11
Excluded Development	11
Human Rights	12
4. Compliance with the Basic Conditions	
EU Obligations	12
Main Assessment	13
Overview	14
Specific Issues of Compliance	
Develome, and De. gn	15
Environ er and windscape	18
Business and Employment	21
Community Ation Projects	22
Other Maders	22
ncluring Remarks	22
5. Conclusions	22
Summary	22
The Referendum and its Area	23
Overview	
Appendix: Modifications	
Intelligent Plans and Examinations (IPE) Ltd. 3 Princes Street, Bath BA1 1HI	

Main Findings - Executive Summary

From my examination of the Starston Neighbourhood Development Plan (the Plan) and its supporting documentation including the representations made, I have concluded that subject to the modifications set out in this report, the Plan meets the Basic Conditions.

I have also concluded that:

- the Plan has been prepared and submitted for examinating by a qualifying body – the Starston Parish Council (the Parish Juncil);
- the Plan has been prepared for an area properly designated the Starston Neighbourhood Area, as identified on the map at page of of the Plan;
- the Plan specifies the period to which it is to take ffect from 2022 to 2042; and,
- the policies relate to the development and use of land designated neighbourhood plan area.

I recommend that the Plan, once modified, proceeds proceeds basis that it has met all the relevant legs requirements.

I have considered whether the recrendum at a shall extend beyond the designated area to which the pain relates and have concluded that it should not.

1. Introduction and Background

Starston Neighbourhood De lopment lan 2022-2042

- 1.1 The Parish of Starst in South Norfolk is to the north-west of the market town of it yes. The principal settlement is the village of Starston, with other settle areas largely comprising small hamlets around the many faces in the parish. The parish had a population of 331 persons at the 2011 casus, with was estimated to have grown very slightly to 335 pel ons 1, 206. The number of households in 2011 was 143.
- The perish was recorded in the Domesday Book of 1086, and its earliest name corded is *Sterestuna* or Steerstown, possibly referring to the railing of cattle in the village. Most of the parish comprises good quality agricultural land, and agriculture still remains as the principal land use and anomic activity within the parish. The centre of Starston is designated as a Conservation Area and the Grade I listed St. Margaret's Church, dating from about 1300, occupies a commanding position within the Conservation Area. For a parish of its size, there are a significant number of other listed heritage assets, comprising 28 Grade II listed buildings and a Grade II listed scheduled monument which is an historic wind pump.

- 1.3 The village of Starston is in three separate parts, with a stream, The Beck, flowing through the central part of the village. The Beck is an important watercourse and drainage channel and is a tributary of the River Waveney. Within the village, The Beck is characterised by adjoining water meadows which are a further important part of the Conservation Area.
- 1.4 The landscape of the parish is largely within the Waveney Tributary Farmland Character Area as classified in the Landscape Character Assessment, 2001. There are two areas of ancient woodland in the There is a network of Public Rights of Way within the parish, par cularly to the south of the village, and part of the National Cycle Network route 30) crosses the south of the parish.
- 1.5 The parish has few community facilities. There is no school or re-schoprovision, and children travel to schools in Harleston and other villages. Harleston is also the main focus for retail and primary have a care facilities serving Starston. There are local bus services to Harleston and Marwich. The principal community hub is the Jubilee Harlyhich is convered from a former cowshed.
- 1.6 There are no designated Sites of Special Scientific Intensit (SSSI) or Local Nature Reserves within the parish, but it is within the impact zones of two SSSI's beyond the parish boundary. There are two ion-statutory County Wildlife Sites within the parish

The Independent Examiner

- 1.7 As the Plan has now eached the example attended as the example of the Plan by South Norfolk Council (SNC), with the agreement of the Parish Council.
- 1.8 I am a chartered teen planter, with over 45 years of experience in planning there work d in both the public and private sectors and have experience of example both local plans and neighbourhood plans. I have also see ed on a Government working group considering measures to convert the scal plan system and undertaken peer reviews on behalf of the Propring Advisory Service. I therefore have the appropriate qualifications and experience to carry out this independent examination.
- 1.9 I am dependent of the qualifying body and the local authority and do not have an interest in any of the land that may be affected by the Plan.

The Scope of the Examination

- 1.10 As the independent examiner, I am required to produce this report and recommend either:
 - (a) that the neighbourhood plan is submitted to a referendum without changes; or

- (b) that modifications are made and that the modified neighbourhood plan is submitted to a referendum; or
- (c) that the neighbourhood plan does not proceed to a referendum on the basis that it does not meet the necessary legal requirements.
- 1.11 The scope of the examination is set out in Paragraph 8(1) of Schedule 4B to the Town and Country Planning Act 1990 (as amended) ('the 1990 Act'). The examiner must consider:
 - Whether the plan meets the Basic Conditions.
 - Whether the plan complies with provisions under .38A and s.38
 the Planning and Compulsory Purchase Act 206 (as ar ended) (ne 2004 Act'). These are:
 - it has been prepared and submitted for examination by a qualifying body, for an area that has been properly esignated by the local planning authority;
 - it sets out policies in relation to the development and use of land;
 - it specifies the period during which as effect;
 - it does not include promons appolicies for 'excluded development and
 - it is the only neighbourhood plan for the area and does not relate to land outside the designated neighbourhood area.
 - Whether the reference boundary should be extended beyond the detect are should the plan proceed to referendum.
 - Such antters as prescribed in the Neighbourhood Planning (General Regulations 2012 (as amended) ('the 2012 Regulations').
- 1.12 I have considered only matters that fall within Paragraph 8(1) of Scheme 4B to the 1990 Act, with one exception. That is the requirement that the Plan is compatible with the Human Rights Covertion.

the Basi Conditions

- 1.13 The 'Basic Conditions' are set out in Paragraph 8(2) of Schedule 4B to the 1990 Act. In order to meet the Basic Conditions, the neighbourhood plan must:
 - have regard to national policies and advice contained in guidance issued by the Secretary of State;

Intelligent Plans and Examinations (IPE) Ltd, 3 Princes Street, Bath BA1 1HL

- contribute to the achievement of sustainable development;
- be in general conformity with the strategic policies of the development plan for the area;
- be compatible with and not breach European Union (EU) obligations (under retained EU law)¹; and
- meet prescribed conditions and comply with prescribed maters.
- 1.14 Regulation 32 of the 2012 Regulations prescribes a further dasic andition for a neighbourhood plan. This requires that the making the Neighbourhood Plan does not breach the requirements of Charler 8 of Part 6 of the Conservation of Habitats and Species Regulations 2017 ('the Habitats Regulations').²

2. Approach to the Examination

Planning Policy Context

The Development Plan for this part of South Norfax Council, not including 2.1 documents relating to exclude minerals and sate development, consists of the adopted Joint Core Strangy CS) prepared by the Greater Norwich Development Partnership (GND), comprising a partnership of Broadland District Council, Norwin City Council, No rolk County Council and South Norfolk Council) and wo parts of the Laopted South Norfolk Local Plan (SNLP) comprising the Site Specific Allocations and Policies Development Plan Document (SSAP) and the Development Management Policies DPD (DMPD), both or thich are at pted in 2015. The adopted Development Plan documents all over the period up to 2026. The JCS is the strategic element. Development Plan covering the period from 2008 to 2026. and was in fally adopted in March 2011, and then subsequently adopted again in January 2014 following amendments to the Broadland part of the Policy ea. It sets out the spatial planning vision and objectives stra for the development and growth of the Norwich Policy Area. It a posts out the scale of housing and employment development required within the Policy Area over the plan period. It contains a suite of 23 streegic policies, the most important of which in respect of Starston is Policy (Other Villages) which states, inter alia, that the Other Villages including Starston will have defined development boundaries to ommodate infill or small groups of dwellings and small-scale business or services, subject to form and character. The SSAPD has defined the

¹ The existing body of environmental regulation is retained in UK law.

² This revised Basic Condition came into force on 28 December 2018 through the Conservation of Habitats and Species and Planning (Various Amendments) (England and Wales) Regulations 2018.

- settlement boundaries for Starston and these are shown at Figure 18 in the Plan.
- 2.2 The adopted JCS will be replaced in due course by the emerging Greater Norwich Local Plan (GNLP) being prepared by the Greater Norwich Development Partnership (GNDP) and which was submitted for Examination in July 2021. For villages in South Norfolk, the SSAPD will be replaced in due course by the emerging South Norfolk Village Clusters Housing Allocation Plan.
- 2.3 The Basic Conditions Statement provides an overview assessment on pages 2-5 of the compliance of the Plan with the legal requirement more detailed assessment is provided in the tables on parter 6-14 or the policies proposed in the Plan have regard to nation, policy and are general conformity with the relevant strategic policies, the dopted Development Plan. The tables on pages 14-18 further s ow the an has sought to take into account the emerging strategic GN polities, thus having regard to the advice in the Planning Postice Guidance PG) that it is important to minimise any conflicts between plicies in a neighbourhood plan and those in an emerging local plan.³
- The planning policy for England is set of principally in the National Planning Policy Framework (NPP). The Prooffers Juidance on how this 2.4 policy should be implemented a revised NProves published on 20 July 2021. All references in this port are to the 2021 NPPF and its accompanying PPG.

Submitted Documents

- 2.5 I have considered a colicy, guidence and other reference documents I consider relevanto to examination, including those submitted which comprise:
 - Neighbourhood Development Plan 2022-2042 Sub-ission Version (November 2021) and its Appendices;
 - the Stategic Environmental Assessment Screening Report (July
 - (May bitats Regulations Assessment Screening Report (May
 - the Sustainability Appraisal Report (June 2021);
 - the Basic Conditions Statement (November 2021);
 - the Consultation Statement (November 2021);
 - Starston Design Guidelines and Codes (AECOM) (June 2021); and
 - all the representations that have been made in accordance with the Regulation 16 consultation.4

³ PPG Reference ID: 41-009-20190509.

⁴ View at: Starston Neighbourhood Plan - Broadland and South Norfolk (southnorfolkandbroadland.gov.uk)

Preliminary Questions

- 2.6 Following my appointment as the independent examiner and my initial review of the draft Plan, its supporting documents and representations made at the Regulation 16 stage, I wrote to SNC and the Parish Council on 17 March 2022 seeking further clarification and information on three matters contained in the submission Plan, as follows:
 - Firstly, with regard to the emerging South Norfolk Village Clusters
 Housing Allocation Plan, I sought confirmation from SNC that the
 content of paragraph 2.10 on page 10 in the Plan remains a curate
 and up to date regarding its statements concerning Starston.
 - Secondly, STA5 places a restraint on significant development (a set out in Policy STA1) within the proposed Strategic Gar between Starston and Harleston. In that respect, I considered that olicy STA would require an additional clause to clarify that such a distraint proposed in that Strategic Gap, as it departs from the core general support that is expressed within Policy STA1. I therefore provide the Qualifying Body to provide me with draft text for such an additional clause which could be considered as a potential modification to the Plan.
 - Thirdly, with regard to sustainable evelopment, Noted that the draft Plan states, at paragraph 1.8, that a undamental principle underpinning the planning statem is the chief ement of sustainable development. However, It posider at that the Plan does not presently contain a sufficiently clear statement, objective or policy which addresses this national requirement, and applies to the Plan area. I therefore invited the Qualifying lodge to consider providing some suitable text in other to address the point, either as a statement for inclusion in Section 4 or as a specific policy for inclusion in the Plan, which could be considered as a potential modification to the Plan.
- 2.7 In response to my letter. March 2022, the Parish Council and SNC provided re with responses to the three preliminary questions listed above on 2 March 10.5 I have taken full account of the additional information intained in these responses as part of my assessment of the december 2 March 2022, the Parish Council and SNC provided responses to the three preliminary questions listed additional information in these responses as part of my assessment of the december 2 March 2022, the Parish Council and SNC provided response to the three preliminary questions listed above on 2 March 2022, the Parish Council and SNC provided response to the three preliminary questions listed above on 2 March 2022, the Parish Council and SNC provided response to the three preliminary questions listed above on 2 March 2022, the Parish Council and SNC provided response to the three preliminary questions listed above on 2 March 2022, and the provided response to the three preliminary questions listed above on 2 March 2022, and the provided response to th

Site Visit

2.8 I mad an unaccompanied site visit to the Neighbourhood Plan Area on 7 April 2,22 to familiarise myself with it and visit relevant sites and areas referenced in the Plan, evidential documents and representations.

⁵ View at: Examiner Procedural Matters and Questions - Starston NP 170322 with Answers (southnorfolkandbroadland.gov.uk)

Written Representations with or without Public Hearing

2.9 This examination has been dealt with by written representations. I considered hearing sessions to be unnecessary as the consultation responses clearly articulated the objections and comments regarding the Plan and presented arguments for and against the Plan's suitability to proceed to a referendum. I am satisfied that the material supplied is sufficiently comprehensive for me to be able to deal with the matters raised under the written representations procedure, and that there was not a requirement to convene a public hearing as part of this expeniation. In all cases, the information provided has enabled me to reach conclusion on the matters concerned.

Modifications

2.10 Where necessary, I have recommended modifications to 12 Plan (Ms) in this report in order that it meets the Basic Conditions and over egal requirements. For ease of reference, I have list d these modifications in full in the Appendix.

3. Procedural Compliance and Human Thits

Qualifying Body and Neighbourhoo lan Area

- 3.1 The Plan has been prepared and albmitted for examination by the Starston Parish Council. An application of SNC for the Parish Council area to be disignated a reign ourhood planning area was made on 13 July 20 18 and was approved by SNC in August 2018, following public consultation.
- 3.2 The designated Neighbourhood Area comprises the whole of the Parish of Starston, and sign and area is shown on the map at page 6 in the submission van. The starston Neighbourhood Plan is the only neighbourhood plan in the designated area.
- 3.3 Staston at the Council is the Qualifying Body for the preparation of the Plan 2 ie preparation of the Plan has been led by a Steering Group, which was established in September 2018, with up to 12 members complying Parish Councillors, a number of local residents and other interested persons.

n Par.od

3.4 The draft Plan specifies (on the front cover) the period to which it is to take effect, which is for the period 2022 to 2042. The Plan period encompasses the remaining part of the plan period for the adopted JCS

Intelligent Plans and Examinations (IPE) Ltd, 3 Princes Street, Bath BA1 1HL

⁶ View at: <u>Starston Neighbourhood Plan – Broadland and South Norfolk</u> (southnorfolkandbroadland.gov.uk)

and SNLP (up to 2026) and the plan period for the emerging GNLP (up to 2038). I make a recommendation (see paragraph 4.47 below and proposed modification **PM9**) with regard to the future review of the Plan to take account of the Development Plan reviews now being undertaken by the GNDP and SNC.

Neighbourhood Plan Preparation and Consultation

- 3.5 The Consultation Statement and its Appendices sets out a comprehensive record of the Plan's preparation and its associated engagement and consultation activity between Autumn 2018 and Summer 2021. The decision to undertake the preparation of the Neighbourhood Plant's taken in July 2018, with an initial workshop for Steering group members being held on 1 September 2018. The preparation of the Plant and the associated community engagement and consultation in invalved five stages, as follows:
 - Stage 1: Initial work and consultation (Authmn 2018).
 - Stage 2: Further data collection and consult ion (Winter/Spring 2019).
 - Stage 3: Testing policy ideas (Spring/Summer 2 9 dd Spring 2021).
 - Stage 4: Pre-submission consultation on the draft reighbourhood Plan (Regulation 14) (Summer 202).
 - Stage 5: Submission to SNC Regulation 6 consultation and examination (Autumn 2021 to Wir er 2021 2).
- 3.6 Stage 1 included a drop in even seld on 7 November 2018 at the Jubilee Hall to establish key issues indicatenes in the parish, which was attended by 67 people. Key themes that were identified at this event included broadband, nome work g, a strategic gap between Starston and Harleston, the apportunce of the Beck, traffic calming, new footpaths, infill, scale of development the es of housing and the location of housing. During this stage the Steering Group also developed the draft vision, aims and object the stan.
- 3.7 During Stage work focused on data collection and surveys, together with a stings hald with key local stakeholders. A business survey was uncertaked and the Scoping Report for the Sustainability Appraisal was prepara, containing key data about the parish.
- 3.8 Work uring Stage 3 focused on developing possible policies for the Plan and included a Policy Ideas Workshop held on 27 April 2019 attended by 64 eople. Other work during early-2019 included consideration of the clions for a review of the settlement boundary and a Housing Needs Survey, with information and survey forms being sent to every household in the parish on these topics. Appendix 6 of the Consultation Statement contains fuller details of the work undertaken. A further phase of work then took place in Spring 2021 with regard to the development of the Starston Design Guidelines and Codes document which supports the draft Plan.

- 3.9 The principal consultation event during Stage 4 was the publication of the Regulation 14 draft Plan for public consultation between 9 July and 30 August 2021. The consultation was accompanied by local publicity across the parish with an exhibition being held in the Jubilee Hall at the start of the consultation period. Various statutory and non-statutory consultees were contacted separately, including SNC, Norfolk County Council, adjoining Parish Councils and utility providers. Appendix 7 of the Consultation Statement sets out a comprehensive record of the Regulation 14 consultation, the responses received, and the amendments may be the draft Plan following those responses.
- 3.10 The Consultation Statement provides a full record of the consultation and engagement work that was undertaken during the preparation of the Plan This includes the actions that were taken to amend or nodify the drain Plan following consultation responses at key stages in the Plan's preparation, particularly at Appendix 7d which records the amendments made to the draft Plan following the Regulation 14 consultation between 9 July and 30 August 2021.
- 3.11 The Parish Council duly resolved at its meeting her on 15 November 2021 to submit the Plan to SNC for examination under regulation 15, and the Plan was formally submitted in November 2021. Regulation 16 consultation was then held for a period of the week from 21 January to 4 March 2022. I have taken account of the 31 perionses then received, as well as the published Consultation Statement. I am satisfied that a transparent, fair and inclusive profitation process has been followed for the Plan that has had a good to a vice in the PPG on plan preparation and engagement, and is notedurally commant in accordance with the legal requirements.
- 3.12 I have noted the one response eceived at the Regulation 16 consultation stage expressed a recens charding local publicity about the consultation, both before and duning the six-week period, particularly for those without internet a ress. In the presentation during the six-week period.

Developit ent a. Use a Land

I an extisfied that the draft Plan sets out policies in relation to the development and use of land in accordance with s.38A of the 2004 Act.

Excluded evelopment

from my review of the documents before me, the draft Plan does not include policies or proposals that relate to any of the categories of excluded development.⁷

⁷ The meaning of 'excluded development' is set out in s.61K of the 1990 Act.
Intelligent Plans and Examinations (IPE) Ltd, 3 Princes Street, Bath BA1 1HL

Human Rights

3.15 Neither SNC nor any other party has raised any issues concerning a breach of, or incompatibility with Convention rights (within the meaning of the Human Rights Act 1998). From my assessment of the Plan, its accompanying supporting documents and the consultation responses made to the Plan at the Regulations 14 and 16 stages, I am satisfied that the Plan has had regard to the fundamental rights and freedoms guaranteed under the European Convention on Human Rights and complies with the Human Rights Act 1998. I consider that none of the objectives and policies in the Plan will have a negative impact or groups with protected characteristics. Many will have a positive impact.

4. Compliance with the Basic Conditions

EU Obligations

- 4.1 SNC issued a Strategic Environmental Assessment (SEA) Scheening Report in accordance with the Environmental Assessment (SEA) Scheening Report in accordance with the Environmental Assessment (SEA) Scheening Report in accordance with the Section Section Section 6 and this was subsequently updated in ally 2011. This Screening Report is submitted alongside the draft Plan and concluded at Section 6 that the policies in the pre-submission araft Plan will remove significant negative effects on the environment, and therefore a full SEA is not considered to be required. The Screening Report was the subject of consultation with the Environment Agency, Natural anglace and Historic England during June/July 2021.
- 4.2 I have considered the SEA methodology set out in the Screening Report (at Section 4) are process by mich the Plan was duly screened to determine whether he Plan is likely to have significant environmental effects, are not in more also that the policies in the adopted JCS and the SNLP, were subject to astainability appraisal at the relevant stages. Overall, I am natisfied that a proportionate approach has been taken and the case Plan was screened to take full account of any potential effects up a interest of environmental, landscape, historic and heritage importance.
- 4.3 The Plan was also screened by SNC in order to establish whether the Plan repliced HRA under the Habitats Regulations. There is one site of European importance within 20 kilometres of the Plan area boundary, that being the Waveney & Little Ouse Valley Fens Special Area of Conservation (SAC) site. The HRA Screening Assessment, which is contained within the Screening Report, concluded (at paragraph 5.1) that the draft Plan does not include any proposals that would be likely to adversely affect the integrity of the European site or in combination with other projects and plans and that a full HRA Appropriate Assessment of the Plan is not required. I have noted that Natural England's response, dated 16

- September 2021, has not raised any concerns regarding the necessity for an HRA.
- 4.4 Therefore, I consider that on the basis of the information provided and my independent consideration of the SEA and HRA Screening Reports and the Plan itself, I am satisfied that the Plan is compatible with EU obligations under retained EU law.
- 4.5 A Sustainability Appraisal (SA) report dated June 2021 has also been prepared for the Plan and was the subject of consultation at the Regulation 14 consultation stage. This followed the preparation of a SA Scoping Report for the Plan which was the subject of consultation with the Environment Agency, Natural England, Historic England, bouth Norrolk Council and Norfolk County Council in February 2019, without SNC advised that a SA was not required for the production of this Neighbourhood Plan, a full SA report has been prepared for a I have taken note of its conclusion (at paragraph 5.1) that "the appraisal has wealed that when measured against the Sustainability Appraisal objectives, the Neighbourhood Plan should perform well and whichelp to deliver sustainable development in the parish to meet the feeds of the community".

Main Assessment

- 4.6 The NPPF states (at paragrap 29) that "Neighbourhood planning gives communities the power took velop a planed vision for their area. Neighbourhood plans consulape, whech and help to deliver sustainable development, by influencing local planeing decisions as part of the statutory development plan" and also that "Neighbourhood plans should not promote less development to in set out in the strategic policies for the area, or underfine the strategic policies". The NPPF (at paragraph 11) also sets out the pasumputation favour of sustainable development. It goes once that (at paragraph 13) that neighbourhood plans should support the deliver, contained in local plans; and should shape and direct development that is outside of these strategic possess.
- 4.7 Having chief ed above whether the Plan complies with various legal and productal requirements, it is now necessary to deal with the question of whether it complies with the remaining Basic Conditions (see paragraph 1.18 of this report), particularly the regard it pays to national policy and gurance, the contribution it makes to sustainable development and whether it is in general conformity with strategic development plan olicies.
- 4.8 I test the Plan against the Basic Conditions by considering specific issues of compliance of the Plan's nine policies, which address the following themes: Development and Design; Environment and Landscape; and, Business and Employment. As part of that assessment, I consider whether the policies in the Plan are sufficiently clear and unambiguous,

having regard to advice in the PPG. A policy should be drafted with sufficient clarity that a decision maker can apply it consistently and with confidence when determining planning applications. It should be concise, precise and supported by appropriate evidence.⁸ I recommend some modifications as a result.

Overview

- 4.9 The Plan is addressing the period from 2022 to 2042 and seeks to rove a clear planning framework to allow Starston to grow sensitively and sustainably, enhance the sense of community, protect and main vin the natural environment of the Plan area and identify community need for the use of developer contributions over that period. Section 5 of the lan contains specific policies in respect of each of the there's lister above.
- 4.10 Section 1 of the Plan provides an introduction to the Plan Howing the designation of the parish as a Neighbourhood Area in Augus 2015 and includes a synopsis of the neighbourhood planting process uncertaken in Starston.
- 4.11 Section 2 contains a short history of Sarston parish to relevant key data. It includes a map of the designate area (on page 6). It also describes the relevant spatial and strategic lanning context for the Greater Norwich area, South Marfolk and for the ston.
- 4.12 Section 3 provides a full description of how the Plan has been prepared since 2018, and the fire stuges of community engagement and consultation which are summarised daragraph 3.5 above.
- 4.13 Section 4 sets out the Vision and Key Objectives for the Plan. The Vision for the future of stars on is that Starston will continue to be a small and vibrant rural parish with a chong sense of community. As a distinct settlement from Ham ston, it will have a variety of appropriate housing that meet local meeting d is in keeping with the character of Starston. The natural environment will be safeguarded. Opportunities for walking a character to like, work and visit into the future".

The n contains four Objectives, as follows:

- to support a small amount of appropriate new housing development for a mixed economy;
- to encourage well-designed and well-located development that complements the distinctive character of Starston;
- to protect and enable access to the countryside; and
- to encourage and support new and existing businesses.
- 4.15 The Basic Conditions Statement (at Sections 4 and 5) describes how the Plan, and its objectives and policies, has regard to national policies

-

⁸ PPG Reference ID: 41-041-20140306.

Intelligent Plans and Examinations (IPE) Ltd, 3 Princes Street, Bath BA1 1HL

contained in the NPPF and contributes to the achievement of sustainable development. Section 6 sets out how the Plan, its vision and its policies, contributes to the achievement of sustainable development. Pages 6-18 of the Basic Conditions Statement set out how each of the Plan's nine policies are in general conformity with the strategic policies in the adopted Development Plan (and take into account the emerging GNLP).

- 4.16 As noted at paragraph 2.6 above, upon my initial assessment of the Plan, I noted that the draft Plan states, at paragraph 1.8, that a fundamental principle underpinning the planning system is the achievement sustainable development. However, I considered that the Plan tres not presently contain a sufficiently clear statement, objective of polic, which addresses this national requirement, as it applies to the Flan area. If therefore invited the Qualifying Body to consider provious some suital text in order to address this point, either as a statement for aclusion in Section 4 or as a specific policy for inclusion in the Plan, such could be considered as a potential modification to the Plan. The Parks Corncil's response proposes a new paragraph (4.5) to be added to Section 4, following the Objectives listed above. I consider that this addition addresses the matter, and I therefore recommend podification PM1 accordingly.
- 4.17 Overall, subject to the further modification I recommend to specific policies below, I am satisfied that individually and collectively the Plan's policies will contribute to the chievenent of sustainable patterns of development. There are also a vector of citailed matters which require amendment to ensure that the pursies have the necessary regard to national policy and are in general conficultions in this report in order to address these matters.

Specific Issues of Complexes

4.18 I turn now to constant och of the proposed policies in the draft Plan, which are contained in Sections 5 of the Plan, and I take into account, variable appropriate, the representations that have been made concerning the policies.

lopme and Design

- 4.19 Section 5.1 of the Plan addresses the theme of Development and Design in le Plan area and contains four policies (Policies STA1-STA4). Two of the Plan's objectives cover this theme, and these are to support a small amount of appropriate new housing development for a mixed community and to encourage well-designed and well-located development that complements the distinctive character of Starston.
- 4.20 Policy STA1 (Location and scale of residential development exception policy) concerns the development of new residential development within the Plan area. It states that proposals for a limited amount of new small-

Intelligent Plans and Examinations (IPE) Ltd, 3 Princes Street, Bath BA1 1HL

scale residential development will be supported outside the existing settlement boundaries. It further states that up to 10 dwellings will be supported across the parish during the lifetime of the Plan, i.e. up to 2042.

- 4.21 The defined settlement boundaries for Starston are contained in the adopted SSAPD (at Map. No. 077) and are shown in the Plan at Figure 18 The Plan does not propose any amendments to those boundaries.
- 4.22 The policy is described as an exception policy. This is inconsisted with the usual understanding of that term, which is normally used to support the development of rural affordable housing schemes beyond settlement boundaries. Furthermore, there are other inconsistencies within the policy and its justification. Paragraph 5.1.32 states that the cale of row development, up to 10 dwellings, is for a ten-year period, i.e. potentially up to 2032, rather than up to 2042 as stated in the policy self. The policy states that "up to 2 dwellings per location will be supported but I do not identify any specific site-planning considerations, or included any site assessments, that would lead to such a limitation. In that respect, I do not consider that the narrative set out at paragraph 5.1.17, which reflects an early stage of consultation in the proparation of the can, provides sufficient justification for the policy limitation.
- 4.23 Upon my initial assessment of the Plan, I not do at Policy STA5 in the Plan places a restraint on significant development (as set out in Policy STA1) within the proposed Strange Gap between Starston and Harleston. In that respect, I consistent that policy 6.A1 would require an additional clause to clarify that such a restraint is proposed in that Strategic Gap, as it departs from the core general support that is expressed within Policy STA1. I therefore in ited the Qualifying Body, as part of my preliminary questions (see paragraph 2.6 above), to provide me with draft text for such an additional plause than could be considered as a potential modification to the paragraph 2.6 above), to provide me with draft text for such an additional plause than could be considered as a potential modification to the paragraph. I take account of the Parish Council's response on this matter as part of my recommended amendments to the paragraph which are explained in the following paragraph. I also take account of the paragraph considered that a target of an additional 10 new dwell as in the parish is excessive.
- 4.24 I can be rethat the policy, as drafted, is flawed in a number of respects an does require amendment in order to have regard to national policy actice, including the need to contribute to the achievement of sustainable evelopment, and in order to be in general conformity with the strategic policies of the adopted SNLP (and minimise conflict with the emerging GNLP). It presently fails to identify rural affordable housing schemes as an appropriate form of development, and prescribes development limitations which, in my assessment, are not justified by the evidence supporting the Plan. I therefore recommend modification **PM2** which encompasses a

- number of amendments to the policy and to its supporting justification, in order to address the defects summarised above.
- 4.25 Policy STA2 (Type of residential development) sets out the range of housing types that will be encouraged in the Plan area. It reflects the outcomes of the Housing Needs Survey undertaken in 2019.9 In my assessment, the policy requires some amendment as the types of development to be encouraged are not sufficiently consistent with both national policy guidance and the strategic policies of the SNLP. Fa example, the term 'starter homes' is no longer a recognised Gozannent' policy initiative, having been replaced by the recently introduce First Homes policy. I therefore recommend some amendments the licy to ensure that it provides clear and appropriate guidance for users of the Plan. These amendments are addressed by recommer ed more cation PM3.
- 4.26 Policy STA3 (Conservation Area and listed buildings) states hat development proposals within, or within the seting of, the designated Conservation Area (which is shown on Figure 19 should proserve or enhance its character and appearance. It also stars the roposals that affect listed buildings, or their setting should preser or enhance their special architectural or historic interest. Uthough the policy largely duplicates both national and location, and satisfied that in the context of the justification for the police, set out in page aphs 5.1.27-5.1.30, and the Objectives of the Plan, it important that the Plan reflects the clear importance of the Conservation of a and the listed buildings to the overall character of the village character and the parish as a whole.
- 4.27 Policy STA4 (Design of development) states that all new development within the parish multiple demonstrate high quality design, reinforce local distinctiveness of han no adverse impact on the rural character and appearance of Staton, a ned in the Village Character Appraisal ptained a Appendix B to the Plan. Subject to one clarificatory which dressed by recommended modification **PM4**, I amendme ' wnice consider that the policy has regard to national policy and guidance and is peral commity with the strategic policies of the JCS and the SNLP.
- 4.28 Will regarded modifications PM2-PM4, I consider that the Plan's section on Development and Design and its accompanying policies (STA1-STA4 is in general conformity with the strategic policies of the JCS and SMLP, as regard to national guidance, would contribute to the evement of sustainable development and so would meet the Basic ditions.

⁹ See Appendix 6d of the Consultation Statement.

Environment and Landscape

- 4.29 Section 5.2 of the Plan addresses the theme of environment and landscape in the Plan area and contains four policies (Policies STA5-STA8). The introduction to this section notes that any development in the area must respect the character of Waveney Tributary Farmland and its landscape features. The key objective for this theme is to protect and enable access to the countryside, and in this respect, it states that it is particularly important to protect the countryside between Starston and the town of Harleston to the east. Policies for protecting the countryside gap, protecting important public local views and views, the designation of four Local Green Spaces and preventing surface was a flooding are included in the Plan.
- 4.30 Policy STA5 (Strategic gap) defines a proposed strategy gar between the village of Starston and the town of Harleston which lies a control distrace to the east beyond the parish boundary. It states that all development should respect and retain the generally open and undevelope mature of the separation between Starston, the surrounding villages and Harleston town. It further states that there should be no significant sevelopment between Starston and Harleston, east of Starston Language Railway Hill/Middle Road, on an area of land develop on Figure 23 and notated as the Strategic Gap.
- 4.31 I have given very careful consideration to this policy, and in particular to the definition of the proposed ary of e Strategic Gap. I visited the area and assessed the stial hadications of the policy on the future planning of the area uring the coun my site visit. I have also taken account of the representations that have been made concerning the policy. My primary concern regarding the policy is that the supporting justification provides a clear explanation of the precise definition of Figure 23, which in simple terms has been the Strategic Gap Junua. drawn to rever a broad area of land at the south-east corner of the parish. The only bar except that I can identify for the definition of the boundary is pp 105/106 of the Consultation Statement where it is in response to a Regulation 14 consultation response made by , the "the area is defined by the (1) the parish boundary, (2) the set empt end of Harleston, (3) natural gateways, (4) the dispersed naturally of the village (STA1) – further justification in the supporting text". It is the case, however, that the supporting text in the Plan does not pravidesuch further justification. I also observed from my site visit that the are no significant changes in the landscape character of the contryside proposed to be within the Strategic Gap and the countryside eyond it.
- 4.32 My overall assessment is that the principle underlying the policy is sound, and that the protection of the open character of the land between Starston and Harleston is desirable in order to maintain the local distinctiveness of Starston parish and the village and to prevent the possible coalescence of settlements. In that respect, I am conscious that Harleston is an

expanding settlement, with significant additional allocations of land for new development in the emerging GNLP. However, the definition of the boundary of the proposed Strategic Gap is not, in my assessment, fully justified. I therefore consider that the policy and accompanying Figure 23 do require amendment to set out a broader level of restraint upon new development within the sensitive area of countryside that lies between Starston village and Harleston, and to be consistent with Policy STA1 (as recommended for modification - see PM2). I therefore recommend necessary modifications to the policy and to Figure 23, and these addressed by modification **PM5**.

- 4.33 Policy STA6 (Important public local views and vistas) sets out 10 reations within the Plan area where there are important public local views and vistas, which are shown in photographs at Figure 25 and by notations Figures 26 and 27. The Policy states that development rope als that might affect the identified views and vistas should ensure that they take account of the view or vista concerned, and that developments which would be overly prominent and/or have unacceptable or advent impacts on the landscape or character of the areas covered by those views and vistas will not be supported.
- 4.34 I have assessed each of the views and stas during the course of my site visit and consider that they all justify inclusion within the policy. I also consider that the policy is appropriately drawn of ind justified.
- 4.35 Policy STA7 (Local Green Space) proposes the designation of four Local Green Spaces within the chage of Starston. They are defined on Figure 28, with full descriptions and justification for their designation being at Appendix C to the Plan. The proposed Local Green Spaces are The Glebe Meadow, including the wooded varge with Low Road, the Water Meadow to the south of the Bernand up to the boundary of the Conservation Area, a small area of law between Low Road and the Beck bridge where the Starston sillage sign stands and the St. Margaret's churchyard. I visited each of these site of the great the course of my site visit to familiarise myself with their specific characteristics. I also have taken full account of the natural contained at Appendix C to the Plan, and to the confirmation (at paragraph 6.9 on the Basic Conditions Statement) that the relevant landown is the notified of the proposed designation of each of the sites as a scal Green Space. 10
- 4.36 From Ly site visit, I observed that The Glebe Meadow is a former grazing me dow that is now owned and managed by the Starston Village Jubilee Hz Trust on behalf of the Starston community. It is used for a range of mage events and community activities, and is a very attractive, well maintained and accessible green space that is at the heart of the village. The Water Meadow just to the west of The Glebe Meadow is privately owned, but has the benefit of informal, permissive public access and this facilitates links. Together with the Glebe Meadow, the Water Meadows

Intelligent Plans and Examinations (IPE) Ltd, 3 Princes Street, Bath BA1 1HL

¹⁰ PPG Reference ID: 37-019-20140306.

contributes significantly to the setting of the village of Starston and forms a part of the key characteristics in the Starston Conservation Area Character Appraisal. The small area of land between Low Road and the Beck bridge is owned by the Parish Council. It is central to the village and is within the Conservation Area. It is the site of the village sign and is clearly a space that is much valued by the Starston community. The churchyard of the Grade I listed St. Margaret's church is a peaceful and tranquil space containing various wildlife habitats. I note that the proposed Local Green Space (as defined on Figure 39) excludes the Church building.

- 4.37 Paragraph 102 of the NPPF states that Local Green Space disignations should only be used where the green space is in reasonably close proximity to the community it serves; is demonstrably special if a local community and holds a particular local significance; and is local in character and not an extensive tract of land. In addition, to ragraph 101 states that Local Green Space should be capable of enduring beyond the end period of the plan. The PPG advises that thether to designate land is a matter for local discretion, but that the area will need to meet the criteria set out in the NPPF. In my assessment, such of the proposed Local Green Spaces in this policy meets the criteria in resignation set out in the NPPF.
- 4.38 However, with regard to the parcy text, and partically in relation to managing development with a Loca Green Space, this should be consistent with those for Green Rock (NPPP paragraph 103), and development should not approved except in very special circumstances. In a dition, in the actuace of evidenced local justification, the policy cannot im ose more merous requirements than national policy¹², such as extending restrictions to land adjacent to Local Green Space or seeking to constrain the application of NPPF paragraph 149. I recommend that the policy local be amended to reflect the national policy position threether was certain other necessary amendments to the supporting text and appendix C.
- 4.39 If the my conclusion that, having regard to NPPF paragraphs 101-102 and the guidance in the PPG, the four sites identified within the Plan should be designated as ocal Green Spaces and that the policy (as proposed to be modeled) meets the Basic Conditions. Recommended modification **PM6** addresses the necessary amendments to Policy STA7 and to other parts of the Plan.
- 4.40 Poccy STA8 (Surface water drainage) concerns the impact of new evelopment on surface water drainage in the Plan area, and particularly at three locations (identified on Figure 30) where localised flooding occurs.

¹¹ PPG Reference ID: 37-013-20140306.

¹² See *R* on the Application of Lochailort Investments Limited v Mendip District Council. Case Number: C1/2020/0812.

The policy states that future development must not cause or contribute to new flooding or drainage issues, exacerbate existing issues, or cause water pollution, and should mitigate its own flooding and drainage impacts. Norfolk County Council, as Lead Local Flood Authority, has made detailed representations concerning this policy and its supporting justification. I have taken account of those representations, and others that have been made concerning the policy, and I consider that the policy and its justification require modification in order to provide clearer and more comprehensive policy guidance for future users of the Plan. therefore recommend modification **PM7** to address this matter

4.41 With recommended modifications PM5-PM7, I consider that the Plan's section on Environment and Landscape and its accompaning policies (STA5-STA8) is in general conformity with the strategic policies of the JCS, has regard to national guidance, would contribute to the achievement of sustainable development and so would meet the Basic annition

Business and Employment

- 4.42 Section 5.3 addresses the theme of business and employment in the Plan area and contains one policy (Policy \$149). The introduction to the section notes that, at the 2011 Ceasus, 12.2% of residents aged between 16 and 74 in the parish were economically active across a wide range of employment sectors. The Plans key objective for this theme is to encourage and support new and existing businesses, in order to ensure that the parish remains vibrant, where people of all ages can choose to live.
- 4.43 Policy STA9 (Business development) sets out the environmental criteria that will be assessed or the sup ort of new business and employment developments in the Fig. area and includes support for the incorporation of high-speed broadband, catric car charging points, low carbon heating and enegative resurces and rainwater harvesting where possible.
- 4.44 I am satisfie that the policy is clear and is consistent with current not hall policy and guidance particularly in respect of its promotion of gold design and Justainable forms of development. However, there is an error of the apporting justification, at paragraph 5.3.6, which should be corrected, and I address this point by recommended modification **PM8**.
- 4.45 With recommended modification PM8, I consider that the Plan's section on Bu ness and Employment and its accompanying policy (Policy STA9) is in general conformity with the strategic policies of the JCS, has regard to ational guidance, would contribute to the achievement of sustainable development and so would meet the Basic Conditions.

¹³ Modifications for the purpose of correcting errors is provided for in Paragraph 10(3)(e) of Schedule 4B to the 1990 Act.

Community Action Projects

4.46 Section 6 of the Plan sets out a range of projects that were identified during the various consultative stages in the preparation of the Plan, and which are now included in the Plan as Community Action Projects. These do not constitute land-use planning policies and have not formed part of my examination of the Plan. The Plan states that further such projects may also be developed by the Parish Council over the lifetime of the Plan.

Other Matters

- 4.47 There is the likelihood that there will be a need for formal review during the Plan's period, particularly following the adoption of the DNLP and the emerging South Norfolk Village Clusters Housing Allocations Plan. Station 7 covers the implementation and monitoring of the Plan, and revagraph 7.6 addresses updates to the Plan. However, I consider that this paragraph needs to be extended to also state that the Plan will be subject to review at regular intervals up to 2042 to ensure that its plicing remain suitably aligned to national and local policy, are responsive to a mate and other environmental changes and are meeting the overall strategic vision for the future of Starston. I therefore recommend codification **PM9** to address that matter.
- 4.48 The Plan contains a number of references with MPF, for example on pages 9 and 45. For clarity in the future, it is the vised that such references should be to the "RPF (1.21)" with any references to earlier versions, e.g. 2012, being delegated A reference to the "the Environmental Bill (2020)" on page 4 concild be mented to read "the Environment Act (2021)". These can be undertaken a connor, non-material changes. As an advisory comment, when the Plan is being redrafted to take account of the recommended medifications in this report, it should be re-checked for any typographic terror and are other consequential changes, etc.

Concluding Re

4.49 I conclude that, with the recommended modifications to the Plan as superised above and set out in full in the accompanying Appendix, the Station and Station and Plan 2022-2042 meets the Basic Conditions for neighbourhood plans.

5. Condusions

mm

5.1 The Starston Neighbourhood Plan 2022-2042 has been duly prepared in compliance with the procedural requirements. My examination has investigated whether the Plan meets the Basic Conditions and other legal requirements for neighbourhood plans. I have had regard to all the

Intelligent Plans and Examinations (IPE) Ltd, 3 Princes Street, Bath BA1 1HL

¹⁴ PPG Reference ID: 41-106-20190509.

- responses made following consultation on the Plan, and the supporting documents submitted with the Plan together with the parish and SNC's responses to my preliminary questions.
- I have made recommendations to modify certain policies and other matters to ensure that the Plan meets the Basic Conditions and other legal requirements. I recommend that the Plan, once modified, proceeds to referendum.

The Referendum and its Area

5.3 I have considered whether or not the referendum area should be intended beyond the designated area to which the Plan relates. It is not use the other Starston Neighbourhood Plan 2022-2042, as modified has no colicy of proposal which I consider to be significant enough to have a simpact beyond the designated Neighbourhood Plan boundary, retaining the referendum to extend to areas beyond that boundary. I the offer recommend that the boundary for the purposal of any future carerendum on the Plan, should be the boundary of the designated Neighbourhood Plan Area.

Overview

It is clear that the Starston Neighbour and Process the product of much hard work undertaken since 2.18 by the Parish Council, its Neighbourhood Plan Steering Good and the many individuals and stakeholders who have contribute to the preparation and development of the Plan. In my assessment, the Plan effects the land use aspirations and objectives of the Starston community for the future planning of their parish up to 2012. The output is a Plan which should help guide the area's development over that period claking a positive contribution to informing decision-making or planning applications by South Norfolk Council.

Derek Stebbin

Examiner

Appendix: Modifications

Proposed modification number (PM)	Page no./ other reference	Modification
PM1	Page 19	Section 4 - Vision and Objectives
		Add new paragraph 4.5 to read as follows:
		"The Starston Neighbourhood clan is in conformity with the National Funning Policy Framework, in particular toking a positive approach that effects the presumption in favour of sustainable development."
		(As contained in the Parish Courses response to the examiner restions of 17 March 2022). 15
PM2	Page 28	Policy STA1 – Location and scale of Residential Development – Exception Policy Delice the lards "Exception Policy" in the title of the policy. The policy is a series of the policy of the policy of the policy. The policy is a series of the policy of the policy of the policy. The policy is a series of the policy of the policy of the policy. The policy of the policy. The policy of the pol
		exception of proposals situated within the sensitive gap between Starston village and Harleston which is subject to Policy STA5, where it can be demonstrated that: • the proposals will have no adverse impacts upon the character and
		nature of the existing settlement pattern in the Plan area and upon the landscape character of the area; there is good accessibility to local services and shops; the design of proposed new dwellings is of high quality in

¹⁵ See notes added to the Annex to the examiner's letter: <u>Examiner Procedural Matters</u> and <u>Questions - Starston NP 170322 with Answers (southnorfolkandbroadland.gov.uk)</u>

Proposed modification number (PM)	Page no./ other reference	Modification
		accordance with the requirements of Policy STA4; • that the development will not legal to increased flood risk or have any adverse impacts upon surface water drainage in the area, indecordance with Policy STA8. All development proposes should take account of the Starster Design Guida ness and Codes (2021), which is a supporting document to the Plan." Paragraph 5.1.22 th delete existing text in full,
		"The limited scale or care residential development in the parish up to 2042 will enable 'slow and careful development', allowing Stars on to continue to be a small and corant rural parish, with a strong seese of community."
PM3	Pag 30	Policy A2 - Type of Residential Development Dete the existing six bullet point types of busing set out within the policy text, and replace with the following four bullet point types of housing: • small homes suitable for newly formed households and people wishing to downsize from larger homes; • affordable housing schemes,
		including the provision of First Homes for discounted sale; homes for agricultural workers, in accordance with South Norfolk Council policy; custom-build or self-build homes. Delete Footnote no. 22, and re-number Footnote Nos. 23-36 to 22-35.
PM4	Page 35	Policy STA4 - Design of Development

Proposed modification number (PM)	Page no./ other reference	Modification
		Delete the word "parish" within the first line of the policy text and replace with "Plan area
PM5	Pages 38	Policy STA5 - Strategic Gap
	and 39	Amend title of policy to read "Court ysia between Starston Village and carleston
		Delete existing policy text in all_an replace with:
		"Development proposals within the area of open countryside identification on Figure 23 between the settlements in Stanton and Harleston will be assessed to ensure that they respect an aretain the generally open and undeveloped in ture of that area. Proposals within that the eathat would clearly lead to the erosion of local distinctively as any the character of prairies, or these coalescence of tettlements, will not be supported."
		Fig. e 23 delete in its current form and replace the a larger scale map showing the full extent of land within the parish between Starston village and Harleston. A broad batched notation should be applied to the land extending between the Starston settlement boundaries (as defined on Figure 18) and the parish boundary (to the east and south-east). The notation should be applied such that it is not related to property or field boundaries, or to road/byway alignments, and that it represents an overlay above such features.
		The notation panel for Figure 23 should be amended to read "Area of countryside between Starston village and Harleston covered by Policy STA5".
PM6	Pages 44,	Policy STA7 – Local Green Spaces
	45 and 57	Delete the word "exceptional" in the second sentence of the second paragraph of policy text and replace with "special"; also delete the final sentence in the second paragraph of the

Intelligent Plans and Examinations (IPE) Ltd, 3 Princes Street, Bath BA1 1HL

Proposed modification number (PM)	Page no./ other reference	Modification
		policy: "Development on or adjacent to a Local Green Space that would adversely impact utilities special qualities will not be supported."
		Paragraph 5.2.13 – delete the words "Environmental Bill (2020) in the third sentence and replace with "Environment ct (2021)
		Appendix C – amend the second sent nce to read, "The criteria are lased on paidur ph 101 of the National Funning Policy Framework (July 2021)."
PM7	Page 46	Policy STA8 - Surface Water Lair .ge
		Amend title of poor to read "Surface Water Drainage and Floo Risk"
		Development roposals within the Plan real nould be accompanied by an appropriate assessment which dent assessment which dent assessment will not increase flood risk to the site or surrounding area from fluvial, groundwater, surface water or other water sources, and • that the development will have no adverse impacts upon surface water drainage in the area. Where appropriate, development
		proposals should incorporate Sustainable Drainage (SuDS) measures and any other necessary mitigations in order to reduce the risk of flooding, and include proposals for the future maintenance and
		management of those drainage measures."
		Paragraph 5.2.15 – delete second, third and final sentences.
		Paragraph 5.2.15 – add new second sentence

Proposed modification number (PM)	Page no./ other reference	Modification
		"Figure 30 shows the locations within the parish where surface water flooding events have occurred during receive years." Figure 30 – delete in its current form and replace with a map (also to be numbered Figure 30) showing the mole parsh and identifying the locations of received and documented surface water it oding eachts and issues in the parish during recent years, based on the datasets held by a Lead Local Flood Authority (LEFA) and the Environment Agency (as referenced in the representations submitted by the LLFA.
PM8	Page 48	Para graph 3.6 The mend reference Policy STA10 to read Policy STA9".
PM9	Page 52	Section 7 - Implementation Paragraph 7.6 Arrend title preceding this paragraph to read "uture Reviews"
		Delete first sentence of this paragraph in full, and replace with new first sentence to read:
		"The plan will be reviewed at regular intervals during the period up to 2042 to ensure that it continues to be consistent with national policy and the strategic policies of the Greater Norwich Local Plan and the South Norfolk Local Plan, or any other strategic plan covering the parish."
		Delete the word "update" in the second sentence of this paragraph and replace with "review".



	nood Flan – South Nortolk Council Reg. 10 Tepres	circultons and examiner responses	
Section of NP	SNC Reg. 16 Representation	Examiner Response	C Officer Commentary
STA1 Location and	At the Reg.14 stage South Norfolk Council raised	The policy is described as an exception policy. This is	In s response and
scale of residential	concerns that this policy conflicts with current	inconsistent with the usual understabling of at	remmended modifications,
development –	South Norfolk policy (DM1.3 – Sustainable Location	term, which is normally used to support the	examiner has addressed the
exception policy	of New Development) and the emerging GNLP	development of rural affordable housing themes	matters raised within the
	Policy 7.5, in particular the sentence 'To protect the	beyond settlement boundaries further more, there	Council's Reg. 16 consultation
	dispersed and spatial character of the village, new	are other inconsistencies within to olicy and	response.
	development should not take the form of an	justification. Paragraph 5.1.32 states at the scale	
	extension to an existing settlement boundary and	of new development up to 10 dwelling for a ten-	Paragraph 16 of the NPPF states
	should avoid altering the defined extent of the	year period, i.e. potentally up to 2032, rather than	that plans should "contain
	village core and its setting in open countryside.' In	up to 2042 as stated in the olicy it af. The policy	policies that are clearly written
	response to this, the Neighbourhood Plan	states that up to 2 dwellings cocation will be	and unambiguous, so it is
	Consultation Statement states that this policy goes	supported" do not identify any specific site-	evident how a decision maker
	beyond emerging GNLP policy 7.5. Whilst this might	planting considerations, andeed any site	should react to development
	be true in terms of numbers, given that the GNLP	ead to such a limitation. In	proposals".
	policy permits small scale residential development	hat research, I do not consider that the narrative set	
	adjacent to the development boundary, the Council	aragraph 1.19, which reflects an early	In other circumstances the
	still believes there is a conflict. Part 1 of the	stage f constration in the preparation of the Plan,	Inspector's proposed
	emerging GNLP is a strategy document. Pol 7.5.	provide cient justification for the policy	modifications referring to "new
	is therefore to be considered strategic and as an	ling ation.	small-scale growth" and "good
	emerging Local Plan policy, a material conservation	and the second s	accessibility to shops" may
	for the Neighbourhood Plan. Moreov while his	my initial assessment of the Plan, I noted that	have been considered to
	is an emerging policy, if the GNLP were to be	olicy STA5 in the Plan places a restraint on	conflict with this policy
	adopted after the Neighbour and Plan the ve	significant development (as set out in Policy STA1)	expectation.
	would expect that decisions collamning	within the proposed Strategic Gap between Starston	
	applications would be resolved in avour of the	and Harleston. In that respect, I considered that	However, given the rural form
	more recently adoption trategic policy in line with	Policy STA1 would require an additional clause to	and character of Starston, the
	NPPF paragraph 30.	clarify that such a restraint is proposed in that	reference to "small-scale" is not
	There is a second state of the second state of	Strategic Gap, as it departs from the more general	considered likely to result in
	There is a naisten between the policy	support that is expressed within Policy STA1. I	ambiguity leading to a wide
	wording, within the second paragraph, and the	therefore invited the Qualifying Body, as part of my	range of interpretation in this
	supporting text in program 5.1.22. The policy	preliminary questions (see paragraph 2.6 above), to	instances. Similarly, as there
	state. Up to 10 dweings will be supported across	provide me with draft text for such an additional	are no shops in the village,
	e pall in the life the of the Plan.' However,	clause which could be considered as a potential	the reference to shops can only
	variagraph and states, 'up to 10 dwellings	modification to the Plan, in order to maintain	reasonably be considered in the
	across the parish in a 10-year period'	consistency between the relevant policies in the	context of appropriate rural

There is also a query over the rationale of "up to 2 dwellings per location". It is not clear what is meant by "location" and, indeed, what the evidence/justification is for up to 2 dwellings. Clarification on these points is still required as there is a conflict with NPPF para 16(d) (and therefore the basic conditions), which states that when plan making, policies should be clearly written and unambiguous, so that it is evident how a decision maker should react to development proposals. I consider that the Pursy, as drafted, is to wed in a number of respects and sees required mendment in order to have regard to navigation and order to be in ged all conforms, with the strategic policies of the opted 5° P (and on mise conflict with the policy, and prescribes development limitate). Thick, in my assessment, are not justified by a evidence supporting the Plan. I therefore rememed modification PM2 which encompasses a name of amendments in supporting justification, in order to address the defects summarised above. Modification PM2: Delete the words "Exception Policy" in the title of the policy. Delete existing policy text in full and replace with: "Proposals for new small-scale residential development in the Plan area, including rural affordable housing schemes, will be supported, with the exception of proposals situated				
There is also a query over the rationale of "up to 2 dwellings per location". It is not clear what is meant by "location" and, indeed, what the evidence/justification is for up to 2 dwellings. Clarification on these points is still required as there is a conflict with NPPF para 16(d) (and therefore the basic conditions), which states that when plan making, policies should be clearly written and unambiguous, so that it is evident how a decision maker should react to development proposals. I consider that the province of the proposals is a three is a conflict with the proposals. I consider that the province of the proposals is unamble to the proposals is unamble to the proposals is unamble to the proposal is unamble to the policy of the particular and the human should avoid "unancessory duplication of policies that apply to a particular area". Arguably the insertion of the reference to respect a not contribule to the achievement of sus unamble to every advice, including to need to contribule to the achievement of sus unamble to the policy of the achievement of sus unamble to the proposal is unamble to the proposal is the proposal is unamble to the proposal is the proposal is the proposal is unamble to the proposal is the p	Section of NP	SNC Reg. 16 Representation	Examiner Response	SNC Officer Commentary
supported, with the exception of proposals situated	Section of NP	There is also a query over the rationale of 'up to 2 dwellings per location'. It is not clear what is meant by 'location' and, indeed, what the evidence/justification is for up to 2 dwellings. Clarification on these points is still required as there is a conflict with NPPF para 16(d) (and therefore the basic conditions), which states that when plan making, policies should be clearly written and unambiguous, so that it is evident how a decision maker should react to development	Plan. I take account of the Parish Council's remonse on this matter as part of my recommended amendments to the policy, which are explicited in the following paragraph. I also take a count to the representations that have been reade concerning the policy, a number of which unsidered that a target of an additional 10 new welling a in the parish is excessive. I consider that the purry, as drafted, is rewed in a number of respects and the required mendment in order to have regard to national procy advice, including to need to contribute to the achievement of sust binable development, and in order to be in general conforms with the strategic policies of the copted SM-P (and stornise conflict with the inverging GNLP). It presently fails to identify rural and table housing schemes as an appropriate form of development, and prescribes development limitation which, in my assessment, are not justified by the evidence supporting the Plan. I therefore recommend modification PM2 which encompasses a prober of amendments to the policy and to its supporting justification, in order to address the defects summarised above. Modification PM2: Delete the words "Exception Policy" in the title of the policy. Delete existing policy text in full and replace with: "Proposals for new small-scale residential development in the Plan area, including rural	settlements of Harleston and the Pulhams. raddition, paragraph 16 of the NPPF also states that plans should avoid "unnecessary duplication of policies that apply to a particular area". Arguably the insertion of the reference to rural exception sites conflicts with this policy expectation. However, as the acceptability of rural exceptions sites is already established in national and local policy the repetition does not conspicuously cause a detrimental conflict. Therefore, in this particular instances Officers do not consider there is a meaningful conflict with the NPPF. Therefore, it is considered appropriate to accept the
			The state of the s	
WITHIN THE CONCITIVE OF NOTWICE AND STATE OF A STATE OF	1		within the sensitive gap between Starston village	

Section of NP	SNC Reg. 16 Representation	Examiner Response	SNC Officer Commentary
		and Harleston which is subject to Policy STA	
		where it can be demonstrated that:	
		 the proposals will have no adverse imports upon 	
		the character and nature of the disting	
		settlement pattern in the Placerea and upon	
		the landscape character of the area:	
		there is good accessibility to accept crvices and	
		shops;	
		• the design of proposed new dwent as for high	
		quality in accordage with the requirements of	
		Policy STA4;	
		that the development value and to increased	
		flood it or have any advecte impacts upon	
		surface war drainage the area, in	
		ccordance with Polity STA8.	
		development plantsals should take	
		count of the Starston Design Guidelines and	
		Co (2021), you ch is a supporting document to	
		the Pit "	
		Palegraph 5.1.22 – delete existing text in full, and	
		replace with:	
		e limited scale of future residential	
		development in the parish up to 2042 will enable	
		'slow and careful development', allowing Starston	
		to continue to be a small and vibrant rural parish,	
		with a strong sense of community."	

STA2: Type of residential development

At the Reg. 14 stage South Norfolk Council raised some concerns regarding the terminology used in the bullet point list. Some of these have been addressed, but there a couple of points that still need to be clarified;

The Council commented that the term 'starter homes' is unclear and liable for some confusion with the government-defined (but never implemented) Starter Homes, now being replaced by First Homes. The response was to change this to 'Open market starter homes and homes for newlyforming households', which has been actioned in the policy itself. However, paragraph 5.1.24 and footnote 22 remain unchanged.

The policy refers to 'Lifetime Homes'. The Council commented previously that these standards were withdrawn by government in 2015 with a new approach introducing optional building regular requirements. Within the Consultation Statement, it is stated that this was due to be changed However this has not been actioned. This is a have been an oversight but this still needs.

the 're-use The Council also comment conversion of redundant farm, yildings. there is no test for what is considered redundant. There is an existing sopment Magement policy (2.10) and Pell itted slopment/Class Q for this type of development both, which provide ons. The Juncil's previous further M Its were that, as his policy is currently comm words, there is the oterial for a large number of barn poversions. The Council would still consider ris to the case and that the wording could lead s being followed, resulting in an o short te

In my assessment, the policy requires some amendment as the types of development to be encouraged are not sufficiently consistent with both national policy guidance and the strategic volicies of the SNLP. For example, the term 'strater how s' is no longer a recognised Government policy initiative, having been replaced by the recently introduced First Homes policy. I therefore a completed some amendments to the policy to ensure that it provides clear and appropriate guidance for ways of the Plan. These amendments are addressed by recommended modification **PM3**.

Modificate PM3:

Delete the exiting six bullet point types of housing set out within the policy to at, and replace with the powing four bullet and types of housing:

- h sehol and people wishing to downsize from ser homes;
- ffordable housing schemes, including the rovision of First Homes for discounted sale;
- nomes for agricultural workers, in accordance with South Norfolk Council policy;
- custom-build or self-build homes.

Delete Footnote no. 22, and re-number Footnote Nos. 23-36 to **22-35**.

The examiner has addressed the matters raised within the uncil's Reg. 16 consultation reconse.

appropriate to accept the examiner's response.

Section of NP	SNC Reg. 16 Representation	Examiner Response	SNC Officer Commentary
	over-abundance of barn conversions rather than long term needs being met.		
	As per our comments on STA2, the policy is ambiguous and conflicts with NPPF para 16(d) (and therefore the basic conditions) which states that when plan making, policies should be clearly written and unambiguous, so it is evident how a decision maker should react to development proposals.		
STA3: Conservation Area and listed buildings	At the Reg.14 stage we commented on whether there were any particular listed buildings which needed particular reference/protection within this policy. No specifics have been added, with the group citing all those listed in the Conservation Area Appraisal in its response to our comment. In line with NPPF Para 16(f), which states that when plan making, a policy should serve a clear purpose, avoiding unnecessary duplication of policies that apply to a particular area, and para 8(2)a d Schedule 4B of the Town and Count & Plank og Act 1990, which requires regard to be given to name all policies, we are still unclear as to what the policy adds to the existing Local Pilot in its in plane.	Although the policy largely cholics as both national and local solicy, I am satisfied that in the context of the judification for the policy, set out in paragraphs 5.1 7-5.1.30, and the Objectives of the Plan, it is apportant that the confects the clear importance of the Gouservation Area and the listed buildings to the reall character of the village of Starston and the purch as a whole.	The examiner has not considered it necessary to recommend any modifications to the policy, as suggested by the Council in its Regulation 16 response. Although it is acknowledged that this policy largely duplicates existing national and local policy, it should not create issues in the determining relevant applications. Officers therefore consider it appropriate to accept the examiner's response.

STA5: Strategic Gap

At the Reg.14 stage the Council asked what evidence there was for the specific boundary chosen as defined in Figure 22 and what makes this particular area important. The Consultation Statement states 'The area is defined by the (1) the parish boundary, (2) the settlement edge of Harleston, (3) natural gateways, (4) the dispersed nature of the village (STA1) – further justification in the supporting text'. The Council suggests that this response could form some of the supporting text in order to help justify this policy.

In the absence of clear evidence, in line with Paragraph: 040 Reference ID: 41-040-20130211 Revision date 11 02 2016 of the PPG on Neighbourhood Planning (https://www.gov.uk/guidance/neighbourhood-planning--2) which states that 'proportionate, robust evidence should support the choices made and the approach taken', it may prove difficult defend this policy when determining planning applications.

I have given very careful consideration to this policy. and in particular to the definition of the prop boundary of the Strategic Gap. I visited the rea and assessed the potential implications of the licy on the future planning of the area during the core of my site visit. I have also taken account of the representations that have beginning the policy. My primary concerning archeg the policy is that the supporting justification vides no ear evidence to support the precise definion and Strategic Gap bound on Figure 23, w. . . in simple terms has been win to cover a broad area of land at the south-east or per of the parish. The only clear sidence that I can stify for the definition of boundary is at pp 105/106 of the Consistation Stament y ere it is stated, in sponse to a Regulario 14 consultation response ade by NC, that "the area is defined by the (1) the Soundary the settlement edge of Harle on, (3' atural gateways, (4) the dispersed village (STA1) – further justification in nature . the upporting text". It is the case, however, that the supporting text in the Plan does not provide such ner justification. I also observed from my site visit that there are no significant changes in the landscape character of the countryside proposed to be within the Strategic Gap and the countryside beyond it.

My overall assessment is that the principle underlying the policy is sound, and that the protection of the open character of the land between Starston and Harleston is desirable in order to maintain the local distinctiveness of Starston parish and the village and to prevent the possible coalescence of settlements. In that respect, I am conscious that Harleston is an expanding settlement,

In his response the examiner has addressed the matter raised thin the Council's Reg. 16 consultation response, relating to vidence for the particular ea to be covered.

Following discussions with the Neighbourhood Plan steering Group, Officers have drafted a modification to figure 23 in line with the examiner's recommendation. This modification keeps as close to the original boundary consulted upon as possible.

Appendix 4 illustrates this proposed revision to the STA5 boundary.

Officers do not consider it necessary to take a different view to that of the examiner.

with significant additional allocations of land for new development in the emerging GNLP. However, the definition of the boundary of the proposers crategic Gap is not, in my assessment, fully justifie of therefore consider that the policy are accondinging Figure 23 do require amendments set out a broader level of restraint upon the development within the sensitive area of countryside that lies between Starston village and Handon, and to be consistent with Policy STA1 (as recondended for modification - see Park). I therefore recommend necessary modification is the policy and to Figure 23, and these are addressed by modification PM5.

Modification M5:

Amound title of paricy to road "Countryside between arston Valage and Valeston"

xisting poicy text in full and replace with:

"Development proposals within the area of open countrys to identified on Figure 23 between the set terments of Starston and Harleston will be assessed to ensure that they respect and retain the enerally open and undeveloped nature of that area. Proposals within that area that would clearly lead to the erosion of local distinctiveness and the character of Starston, or to the coalescence of settlements, will not be supported."

Figure 23 – delete in its current form and replace with a larger scale map showing the full extent of land within the parish between Starston village and Harleston. A broad hatched notation should be applied to the land extending between the Starston settlement boundaries (as defined on Figure 18) and the parish boundary (to the east and south-east).

Section of NP	SNC Reg. 16 Representation	Examiner Response	SinC Officer Commentary
		The notation should be applied such that it is not related to property or field boundaries, or or road/byway alignments, and that it represents an overlay above such features. The notation panel for Figure 20 should be amended to read "Area of countryside by week carston village and Harleston covered by a ccy STA5"	
STA6: Important public local views and vistas	At Reg. 14 the Council stated that views should be demonstrably special to the community and shouldn't simply seek to preserve open countryside. The response is that the views were identified through community consultation. However there does not appear to be specific justification included to explain why each of these views are demonstrably special. As per our comments for STA5, in the absence clear evidence in line with Paragraph: 040 Reference ID: 41-040-20130211 Revision (to 11)	Policy STA6 (Importational public local views and vistas) sets out 10 locations within the Plant sea where there are important public usal views and vistas, which are nown in photograph at Figure 25 and by notations on stures 26 and 27. The Policy states that developme improports that might affect the tentified rows and vistas should ensure that they take account of the view or vista concerned, and the evelopments which would be overly pronuent and/or have unacceptable or adverse impacts to the landscape or character of the areas covered by those views and vistas will not be	The examiner considers that there is appropriate justification for each of these views and has not therefore considered it necessary to recommend any modifications to the policy, as suggested by the Council in its Regulation 16 response. Given that the policy simply seeks to ensure that development 'respects and
	02 2016 of the PPG on Neighbourhand Planning (https://www.gov.uk/guidance/neigh.curhouplanning2) which states that 'proportion te, robust evidence should supply a choices hade and the approach taken', it may be difficult ply and justify this policy in the decision making process.	supported. Thave assessed each of the views and vistas during the course of my site visit and consider that they all justify inclusion within the policy. I also consider that the policy is appropriately drafted and justified.	takes account of the view or vista concerned', officers consider it appropriate to accept the examiner's response.
STA7: Local Green Spaces	At Reg. 14 the Council, of a that the policy reference is incorrect apper paragraph numbers and should instead refer to Paragraphs 101, 102 & 103. I was noted the thickwould be changed, in the Constration Statement. However, this remains inchanged. Therefore these references still need Ipdating in a 10.47 & Appendix C.	In my assessment, each of the proposed Local Green Spaces in this policy meets the criteria for designation set out in the NPPF. However, with regard to the policy text, and specifically in relation to managing development within a Local Green Space, this should be consistent	The examiner has, amongst other modifications, sought to amend the reference to the appropriate NPPF paragraph in Appendix C, as recommended in the Council's response. However, he has not

Section of NP SNC Reg. 16 Representation Examiner Response with those for Green Belts (NPPF paragraph and development should not be approved accept in very special circumstances. In addition, in each special circumstances. In addition, the amendment to the adjacent to Local Green Space with the policy value. In addition, the amendment to the text in Appendix C makes a reference to the wrong paragraph of the text in Appendix C makes a reference to the wrong paragraph of the text in Appendix C makes a reference to the wrong paragraph of the text in Appendix C makes a reference to the wrong paragraph of the text in Appendix C makes a reference to the wrong paragraph of the text in Appendix C makes a reference to the wrong paragraph to the text in Appendix C makes a reference to the wrong paragraph to the text in Appendix C makes a reference with the Second paragraph to the text in Appendix C makes a reference to the wrong paragraph to the text in Appendix C makes a reference with the text in Appendix C makes a reference with the text in Appendix C makes are reference with the text in Appendix C makes are reference with paragraph 101, when carries in the second paragraph to the				
with those for Green Belts (NPPF paragraph 1), and development should not a paproved, Kept In very special circumstances. In addition, in a graph two of the policy cannot impose more onerous reason adjacent to Local Green Space mements than national policy, such as extent in grestric ins to late adjacent to Local Green Space speel by to constrain the application of NPPF, agraph 1 I recommend that this policy text be an individual policy. Such as extent in the supporting text and to App. dix 6 or reflect the national in vity opisition, toget, or with certain other necessary mendment to the supporting text and to App. dix 6 or sils idents a hould be signed at as Local Green Spaces and that the policy law sposed to a modified) meets the Basic Cono. In S. P. commended modification PM66 address are in excessary amendments to Policy STA7 and to other parts of the Plan. M. dification PM6: Delete the word "exceptional" in the second sentence of the second paragraph of policy text and replace with "special"; also delete the final sentence in the second paragraph of the policy: "Development on or adjacent to a Local Green Space that would adversely impact upon its special qualities will not be supported." Paragraph 5.2.13 – delete the words "Environmental Bill (2020) in the third sentence and replace with "Environment Act (2021)"	Section of NP	SNC Reg. 16 Representation	•	SNC Officer Commentary
very special circumstances. In addition, in a absence of evidenced local justification, the process of evidenced local justification, the process of the motion of the policy winding. cannot impose more onerous rear vements than national policy, such as extent or greatrie instolal adjacent to Local Green Space seed of the constraint the application of NPPh, agraph 10.1 recommend that the policy text be an order to reference to the wrong paragraph number in the NPPP (referred the motional) rule; to reference to the action of the real transporting text and to App. rdix of reference to the action of the supporting text and to App. rdix of reference to the wrong paragraph number in the NPPP (paragraph 101 N 2 and of guidance in the PPG, or four sits identically and process and that the policy face posed to modified meets the Basic Contours. It commended modification PM6 address are necessary amendments to Policy STA7 and to other parts of the Plan. **Notification PM6:** Delete the word "exceptional" in the second sentence of the second paragraph of policy text and replace with "special"; also delete the final sentence in the second paragraph of the policy: "Development on or adjacent to a Local Green Space that would adversely impact upon its special qualities will not be supported." Paragraph 5.2.13 – delete the words "Environmental Bill (2020) in the third sentence and replace with "Environment Act (2021)" paragraph 5.2.13 – delete the words "Environmental Bill (2020) in the third sentence and replace with "Environment Act (2021)"			with those for Green Belts (NPPF paragraph 10-1),	recommended an amendment
absence of evidenced local justificate of, the purity cannot impose more onerous rearements that national policy, such as extenting restrict instead adjacent to Local Green Spaces regel grot constrain the application of NPPF paragraph 10 c. I recommend that the policy text be an old not reflect the national proxy position, toge, er with certain other necessary, bendment to the supporting text and to App. dix 6 c. four sits identification of the brigging of as Local Green Spaces and that the policy for effect of the segment of the segment of the signs of as Local Green Spaces and that the policy (an phosed to 2 modified) meets the Basic Conto. mps. 16 moment of the Plan. 1 diffication PM6: Delete the word "exceptional" in the second sentence of the second paragraph of policy text and replace with "special"; also delete the final sentence in the second paragraph of policy in the policy. "Development on or adjacent to a Local Green Space that would adversely impact upon its special qualities will not be supported." Paragraph 5.2.13 – delete the words "Environmental Bill (2020) in the third sentence and replace with "Environment Act (2021)" w ding: In addition, the amendment to the text in Appendix C makes a reference to the text in Appendix C makes a reference to the text in Appendix C makes a reference to the text in Appendix C makes a reference to the text in Appendix C moragraph 101, when the variation of the NPPF paragraph references with paragraph 101. 103 of the NPPF paragraph reference with paragraph 101-103 of the NPPF paragraph reference with paragraph of policy fext and replace with "special"; also delete the final sentence in the second paragraph of policy text and replace with "special"; also delete the final sentence in the second paragraph and the policy. "Development on or adjacent to a Local Green Space that would adversely impact upon its special qualities will not be supported." Paragraph 5.2.13 – delete the words "Environmental Bill (2020) in the third sentence and replace with "from a par			and development should not be approved cept in	the NPPF reference within
cannot impose more onerous rear mements that national policy, such as extent get grestric ins to all adjacent to Local Green Space needing to constrain the application of NPPF agraph 10 in recommend that the policy text be all ands to reflect the national piloty text be all ands to reflect the national piloty text be all ands to reflect the national piloty text be all ands to reflect the national piloty text be all ands to reflect the national piloty text be all ands to reflect the national piloty text be all ands to reflect the national piloty text be all ands to reflect the national piloty text be all ands to reflect the national piloty text be all ands to reflect the national piloty text be all ands to reflect the national piloty text be all and the policy for reflect the national piloty text be all and the piloty text be all and the piloty for reflect the national piloty for the piloty. The piloty for the piloty				
national policy, such as extending restrictions to land adjacent to Local Green Space used git to constrain the application of NPPPs, agraph 16. Liferommend that the policy text be already of reflect the national his cy position, toge, effective the restriction of NPPPs agraph 16. Liferommend that the policy text be already of reflect the national his cy position, toge, effective the tother necessary tendment to the supporting text and to App. dix 67. It is no conclusion that, having regard to NPPP par graphs 101. P2 and of equidance in the PPG, of effour sile is identically a solical Green Space and that the policy factorized in the pol			absence of evidenced local justification, the pricy	w ding.
adjacent to Local Green Space Space Space 1, 8 to constrain the application of NPPP, agraph 15. 1 recommend that the policy text be an old a to reflect the national he key position, together with certain other necessary enemement to the supporting text and to App. dix 7 or read "margarph 102 is that which sets out the relevant criteria). It is my conclusion that, having regard to NPPP pay graphs 101. 12 and the guidance in the PPG, we four sit is ident, a within the Plan should be be signed a sologal Green Spaces and that the policy (an oposed to emodified) meets the Basic Contournes. It is commended modification PMG address we necessary amendments to Policy STA7 and no other parts of the Plan. It dification PM6: Delete the word "exceptional" in the second sentence of the second paragraph of policy text and replace with "special"; also delete the final sentence in the second paragraph of the policy: "Development on or adjacent to a Local Green Space that would adversely impact upon its special qualities will not be supported." Paragraph 5.2.13 – delete the words "Environmental Bill (2020) in the third sentence and replace with "Environment Act (2021)" the text in Appendix C makes a reference to the wrong paragraph number in the PPPP paragraph unber in the PPPP paragraph preference out the proparagraph of 102 in the relevant criteria). Officers propose amending the NPPF paragraph references within the second strain accordance with paragraph solutions of the National Planning Policy framework." Officers also propose amending the NPPF paragraph need "Local Tree have on the period of the National Planning Policy framework." Paragraph 12. (6) (e) of Schedule 48 of the Town and Country Planning Act allows a local authority to make modifications for the purpose of correcting errors, it is considered that				
constrain the application of NPPF, agraph 1 1 recommend that the policy text be an end to reflect the national by Exp position, toget, er with certain other necessary, mendment to the supporting text and to App. vilx of It is my conclusion that, having regard to NPPF par graph 101. 2 and leguidance in the PPG, of four sit is ident within the Plan should be signal to as Local Green Spaces and that the policy (a. posed to a modified) meets the Basic Conclusion. In Commended modification PM6 address. In encessary amendments to Policy STA7 and to other parts of the Plan. M diffication PM6: Delete the word "exceptional" in the second sentence of the second paragraph of policy text and replace with "special"; also delete the final sentence in the second paragraph of policy. "Development on or adjacent to a Local Green Space that would adversely impact upon its special qualities will not be supported." Paragraph 5.2.13 – delete the words "Environmental Bill (2020) in the third sentence and replace with "Environment Act (2021)" reference to the wrong paragraph number in the NPPF paragraph 102 is that which sets out the relevant criteria). Officers propose amending the NPPF paragraph 102 of STA7 to read "in accordance with paragraph 101-103 of the National Planning Policy Framework." Officers also propose amending the NPPF paragraph references within paragraph of The Policy Framework." Officers also propose amending the NPPF paragraph references within paragraph of The Policy Framework." Officers also propose amending the NPPF paragraph 102 of STA7 to read "in accordance with paragraph 102 of STA7 to read "in accordance with paragraph 102 of STA7 to read "in accordance with paragraph 102 of STA7 to read "in accordance with paragraph 102 of STA7 to read "in accordance with paragraph references with paragraph 102 of STA7 to read "in accordance with paragraph references with paragraph references with paragraph 102 of the NPPF paragraph necessity are believed to the final sentence in the seco				
recommend that the policy text be an ord or reflect the national high position, toge, er with certain other necessary nendment to the supporting text and to App. dix? It is my conclusion that, having regard to NPPF par graphs 101: 12 and legislation of the supporting text and to App. dix? It is my conclusion that, having regard to NPPF par graphs 101: 12 and legislation of the PPG, a four sile is idented a within the Plan should be signed as Local Green Spaces and that the policy and posed to a modified) meets the Basic Condonans. P. kommended modification PM6 address or the parts of the Plan. It is my conclusion that, having regard to NPPF par graph references within the second paragraph of policy parts and the policy of the National Planning Policy Framework." It is my conclusion that, having regard to NPPF paragraph references within the second paragraph of policy paragraph 102 is that which sets out the relevant criterial. Officers propose amending the NPPF paragraph 101-103 of the National Planning Policy Framework." Officers also propose amending the NPPF paragraph reference within paragraph 102 of the National Planning Policy Framework." Officers also propose amending the NPPF paragraph reference within paragraph of policy text and replace with "special"; also delete the final sentence in the second paragraph of policy text and replace with "special"; also delete the final sentence in the second paragraph of policy framework." Paragraph 5.2.13 – delete the words "Environmental Bill (2020) in the third sentence and replace with "Environment Act (2021)"				The state of the s
reflect the national sucy position, toge, er with certain other necessary mendment to the supporting text and to App. dix G It is reflected by the sucy of the Plan of the supporting text and to App. dix G It is reflected by the sucy of the Plan of the sucy of the Plan of the suggest of the Plan of the Plan should be usign at as Local Green Spaces and that the policy (and possed to suggest of the Plan				
certain other necessary mendment to the supporting text and to App. dix? It is proconce from that, having regard to NPPF par graphs 101-0.2 and the guidance in the PPG, we four sit is identified to within the Plan should be assignared as Local Green Spaces and that the policy (an apposed to 1 modified) meets the Basic Conon ans. It commended modification PM6 address are necessary amendments to Policy STA7 and to other parts of the Plan. M. dification PM6: Delete the word "exceptional" in the second sentence of the second paragraph of policy text and replace with "special"; also delete the final sentence in the second paragraph of the policy: "Development on or adjacent to a Local Green Space that would adversely impact upon its special qualities will not be supported." Paragraph 5.2.13 – delete the words "Environmental Bill (2020) in the third sentence and replace with "Environment Act (2021)" paragraph 102 is that which sets out the relevant criteria. Officers propose amending the NPPF paragraph for STA7 to read ".in accordance with paragraph of STA7 to read ".in accordance with paragraph servence with paragraph servence with paragraph reference with paragraph of policy text and replace with "special"; also delete the final sentence in the National Planning Policy framework." Paragraph 12 (6) (e) of Schedule 4B of the Town and Country Planning Act allows a local authority to make modifications for the purpose of corrections for the purpose of corrections for the purpose of corrections.				
supporting text and to App. edix 6' It is micronic ion that, having regard to NPPF par graphs 101° 12 and be guidance in the PPG, de four sit is identically within the Plan should be assigned as Local Green Spaces and that the policy (an oposed tour modified) meets the Basic Conorums, Prommended modification PM6 address are necessary amendments to Policy STA7 and to other parts of the Plan. Medification PM6: Delete the word "exceptional" in the second sentence of the second paragraph of policy text and replace with "special"; also delete the final sentence in the second paragraph of the policy: "Development on or adjacent to a Local Green Space that would adversely impact upon its special qualities will not be supported." Paragraph 5.2.13 – delete the words "Environmental Bill (2020) in the third sentence and replace with "Environment Act (2021)" out the relevant criteria). Officers propose amending the NPPF paragraph of STA7 to read "Into the SPF paragraph of the NPPF paragraph of the National Planning Policy Framework." Officers also propose amending the NPPF paragraph references within paragraph of the NPPF paragraph reference w				
It is monotone on that, having regard to NPPF par graphs 101-12 and le guidance in the PPG, are four sits ident, to within the Plan should be resigned a sa Local Green Spaces and that the policy (a. in posed to a modified) meets the Basic Conotons. P. John mended modification PMG address. In encessary amendments to Policy STA7 and to other parts of the Plan. It dification PMG: Delete the word "exceptional" in the second sentence of the second paragraph of policy text and replace with "special"; also delete the final sentence in the second paragraph of the policy: "Development on or adjacent to a Local Green Space that would adversely impact upon its special qualities will not be supported." Paragraph 5.2.13 – delete the words "Environmental Bill (2020) in the third sentence and replace with "Environment Act (2021)" Officers propose amending the NPPF paragraph references within the second paragraph of STA7 to read "In accordance with national Planning Policy Framework." Officers also propose amending the NPPF paragraph 101-103 of the National Planning Policy Framework." Officers also propose amending the NPPF paragraph references within the second paragraph of the NPPF paragraph of STA7 to read "In accordance with national Planning Policy Framework." Officers also propose amending the NPPF paragraph references within paragraph one of Appendix C to read "The criteria are based on paragraph 102 of the NPPF paragraph ne of STA7 to read "In accordance with Interest one of STA7 to read "In accordance with paragraph so 101-103 of the National Planning Policy Framework." Officers also propose amending the NPPF paragraph preferences within paragraph of policy Framework." Officers also propose amending the NPPF paragraph preference with paragraph 102 of the National Planning Policy Framework." Officers also propose amending the NPPF paragraph preference with paragraph of policy Framework." Officers also propose amending the NPPF paragraph of the NPPF paragraph of the NPPF paragraph of the NPPF parag				
par graphs 101 2 and a guidance in the PPG, are four sit's ident or within the Plan should be assign at a Local Green Spaces and that the policy (as a posed to a modified) meets the Basic Conditions. Planning Policy Framework." Conditions. Planning Policy STA7 and to other parts of the Plan. Miffication PM6: Delete the word "exceptional" in the second sentence of the second paragraph of policy text and replace with "special"; also delete the final sentence in the second paragraph of the policy: "Development on or adjacent to a Local Green Space that would adversely impact upon its special qualities will not be supported." Paragraph 5.2.13 – delete the words "Environmental Bill (2020) in the third sentence and replace with "Environment Act (2021)" NPFF paragraph references within the Plan should be supting the NPF paragraph 101 of STA7 to read "In Paragraph 102 of the National Planning Policy framework." Paragraph 12 (6) (e) of Schedule 4B of the Town and Country Planning Act allows a local authority to make modifications for the purpose of correcting errors. It is considered that			supporting text and to Appendix C	out the relevant criteria).
within the second paragraph of STA7 to read "in accordance with paragraphs 101-103 of the National Planning Policy Framework." M diffication PM6: Delete the word "exceptional" in the second sentence of the second paragraph of of the policy with paragraph one of sentence of the second paragraph of the policy: "Development on or adjacent to a Local Green Space that would adversely impact upon its special qualities will not be supported." Paragraph 5.2.13 – delete the words "Environmental Bill (2020) in the third sentence and replace with "Environment Act (2021)" within the second paragraph of STA7 to read "in accordance with paragraphs 101-103 of the National Planning Policy Framework." Officers also propose amending the NPPF paragraph one of Appendix C to read "The criteria are based on paragraph 102 of the National Planning Policy Framework." Paragraph 12 (6) (e) of Schedule 4B of the Town and Country Planning Act allows a local authority to make modifications for the purpose of correcting errors. It is considered that				
asignated as Local Green Spaces and that the policy (as apposed to a modified) meets the Basic Conductors. Proceedings of the Mational Planning Policy Framework." Conductors of the Plan. Miffication PM6: Delete the word "exceptional" in the second sentence of the second paragraph of policy text and replace with "special"; also delete the final sentence in the second paragraph of the policy: "Development on or adjacent to a Local Green Space that would adversely impact upon its special qualities will not be supported." Paragraph 5.2.13 – delete the words "Environmental Bill (2020) in the third sentence and replace with "Environment Act (2021)" STA7 to read "in accordance with paragraphs 101-103 of the National Planning Policy Framework." Officers also propose amending the NPPF paragraph reference within paragraph one of Appendix C to read "The criteria are based on paragraph 102 of the National Planning Policy Framework." Paragraph 12 (6) (e) of Schedule 48 of the Town and Country Planning Act allows a local authority to make modifications for the purpose of correcting errors. It is considered that				
(as a posed to a modified) meets the Basic Condomns. Posemmended modification PM6 address of the excessary amendments to Policy STA7 and to other parts of the Plan. Midification PM6: Delete the word "exceptional" in the second sentence of the second paragraph of policy text and replace with "special"; also delete the final sentence in the second paragraph of the policy: "Development on or adjacent to a Local Green Space that would adversely impact upon its special qualities will not be supported." Paragraph 5.2.13 – delete the words "Environmental Bill (2020) in the third sentence and replace with "Environment Act (2021)" with paragraphs 101-103 of the National Planning Policy Framework." Officers also propose amending the NPPF paragraph reference within paragraph one of Appendix C to read "The criteria are based on paragraph 102 of the National Planning Policy Framework." Paragraph 102 of the National Planning Policy Framework." Appendix C to read "The criteria are based on paragraph 102 of the National Planning Policy Framework." Paragraph S.2.13 – delete the words "Environmental Bill (2020) in the third sentence and replace with "Environment Act (2021)"				
Condomns, P. Commended modification PM6 address wie necessary amendments to Policy STA7 and to other parts of the Plan. M. dification PM6: Delete the word "exceptional" in the second sentence of the second paragraph of policy text and replace with "special"; also delete the final sentence in the second paragraph of the policy: "Development on or adjacent to a Local Green Space that would adversely impact upon its special qualities will not be supported." Paragraph 5.2.13 – delete the words "Environmental Bill (2020) in the third sentence and replace with "Environment Act (2021)" National Planning Policy Framework." Officers also propose amending the NPPF paragraph one of Appendix C to read "The criteria are based on paragraph 102 of the National Planning Policy Framework." Paragraph 1.2 (6) (e) of Schedule 4B of the Town and Country Planning Act allows a local authority to make modifications for the purpose of correcting errors. It is considered that				
addresstance necessary amendments to Policy STA7 and to other parts of the Plan. Delete the word "exceptional" in the second sentence of the second paragraph of policy text and replace with "special"; also delete the final sentence in the second paragraph of the policy: "Development on or adjacent to a Local Green Space that would adversely impact upon its special qualities will not be supported." Paragraph 5.2.13 – delete the words "Environmental Bill (2020) in the third sentence and replace with "Environment Act (2021)" Framework." Officers also propose amending the NPPF paragraph reference within paragraph one of Appendix C to read "The criteria are based on paragraph 102 of the National Planning Policy Framework." Paragraph 12 (6) (e) of Schedule 4B of the Town and Country Planning Act allows a local authority to make modifications for the purpose of correcting errors. It is considered that				
anic o other parts of the Plan. Mification PM6: Delete the word "exceptional" in the second sentence of the second paragraph of policy text and replace with "special"; also delete the final sentence in the second paragraph of the policy: "Development on or adjacent to a Local Green Space that would adversely impact upon its special qualities will not be supported." Paragraph 5.2.13 – delete the words "Environmental Bill (2020) in the third sentence and replace with "Environment Act (2021)" Officers also propose amending the NPPF paragraph reference within paragraph one of Appendix C to read "The criteria are based on paragraph 102 of the National Planning Policy Framework." Paragraph 12 (6) (e) of Schedule 4B of the Town and Country Planning Act allows a local authority to make modifications for the purpose of correcting errors. It is considered that				
Modification PM6: Delete the word "exceptional" in the second sentence of the second paragraph of policy text and replace with "special"; also delete the final sentence in the second paragraph of the policy: "Development on or adjacent to a Local Green Space that would adversely impact upon its special qualities will not be supported." Paragraph 5.2.13 – delete the words "Environmental Bill (2020) in the third sentence and replace with "Environment Act (2021)" Officers also propose amending the NPPF paragraph reference within paragraph one of Appendix C to read "The criteria are based on paragraph 102 of the National Planning Policy Framework." Paragraph 12 (6) (e) of Schedule 4B of the Town and Country Planning Act allows a local authority to make modifications for the purpose of correcting errors. It is considered that				Framework."
Delete the word "exceptional" in the second sentence of the second paragraph of policy text and replace with "special"; also delete the final sentence in the second paragraph of the policy: "Development on or adjacent to a Local Green Space that would adversely impact upon its special qualities will not be supported." Paragraph 5.2.13 – delete the words "Environmental Bill (2020) in the third sentence and replace with "Environment Act (2021)" the NPPF paragraph reference within paragraph one of Appendix C to read "The criteria are based on paragraph 102 of the National Planning Policy Framework." Paragraph 12 (6) (e) of Schedule 4B of the Town and Country Planning Act allows a local authority to make modifications for the purpose of correcting errors. It is considered that			and o other parts of the Plan.	0.00
Delete the word "exceptional" in the second sentence of the second paragraph of policy text and replace with "special"; also delete the final sentence in the second paragraph of the policy: "Development on or adjacent to a Local Green Space that would adversely impact upon its special qualities will not be supported." Paragraph 5.2.13 – delete the words "Environmental Bill (2020) in the third sentence and replace with "Environment Act (2021)" within paragraph one of Appendix C to read "The criteria are based on paragraph 102 of the National Planning Policy Framework." Paragraph 12 (6) (e) of Schedule 4B of the Town and Country Planning Act allows a local authority to make modifications for the purpose of correcting errors. It is considered that			A Differential PAGE	
sentence of the second paragraph of policy text and replace with "special"; also delete the final sentence in the second paragraph of the policy: "Development on or adjacent to a Local Green Space that would adversely impact upon its special qualities will not be supported." Paragraph 5.2.13 – delete the words "Environmental Bill (2020) in the third sentence and replace with "Environment Act (2021)" Appendix C to read "The criteria are based on paragraph 102 of the National Planning Policy Framework." Paragraph 12 (6) (e) of Schedule 4B of the Town and Country Planning Act allows a local authority to make modifications for the purpose of correcting errors. It is considered that				
replace with "special"; also delete the final sentence in the second paragraph of the policy: "Development on or adjacent to a Local Green Space that would adversely impact upon its special qualities will not be supported." Paragraph 5.2.13 – delete the words "Environmental Bill (2020) in the third sentence and replace with "Environment Act (2021)" are based on paragraph 102 of the National Planning Policy Framework." Paragraph 12 (6) (e) of Schedule 4B of the Town and Country Planning Act allows a local authority to make modifications for the purpose of correcting errors. It is considered that			·	
in the second paragraph of the policy: "Development on or adjacent to a Local Green Space that would adversely impact upon its special qualities will not be supported." Paragraph 5.2.13 – delete the words "Environmental Bill (2020) in the third sentence and replace with "Environment Act (2021)" the National Planning Policy Framework." Paragraph 12 (6) (e) of Schedule 4B of the Town and Country Planning Act allows a local authority to make modifications for the purpose of correcting errors. It is considered that			, , ,	· · ·
on or adjacent to a Local Green Space that would adversely impact upon its special qualities will not be supported." Paragraph 5.2.13 – delete the words "Environmental Bill (2020) in the third sentence and replace with "Environment Act (2021)" Framework." Paragraph 12 (6) (e) of Schedule 4B of the Town and Country Planning Act allows a local authority to make modifications for the purpose of correcting errors. It is considered that				
adversely impact upon its special qualities will not be supported." Paragraph 5.2.13 – delete the words "Environmental Bill (2020) in the third sentence and replace with "Environment Act (2021)" Paragraph 12 (6) (e) of Schedule 4B of the Town and Country Planning Act allows a local authority to make modifications for the purpose of correcting errors. It is considered that			, -, , , , , , , , , , , , , , , , , ,	
supported." Paragraph 5.2.13 – delete the words "Environmental Bill (2020) in the third sentence and replace with "Environment Act (2021)" Paragraph 12 (6) (e) of Schedule 4B of the Town and Country Planning Act allows a local authority to make modifications for the purpose of correcting errors. It is considered that			·	
Paragraph 5.2.13 – delete the words "Environmental Bill (2020) in the third sentence and replace with "Environment Act (2021)" 4B of the Town and Country Planning Act allows a local authority to make modifications for the purpose of correcting errors. It is considered that				Paragraph 12 (6) (e) of Schedule
Paragraph 5.2.13 – delete the words "Environmental Bill (2020) in the third sentence and replace with "Environment Act (2021)" Planning Act allows a local authority to make modifications for the purpose of correcting errors. It is considered that			supported.	
Bill (2020) in the third sentence and replace with "Environment Act (2021)" authority to make modifications for the purpose of correcting errors. It is considered that			Paragraph 5.2.13 – delete the words "Environmental	,
"Environment Act (2021)" for the purpose of correcting errors. It is considered that				
errors. It is considered that			, ,	The state of the s
these proposed modifications				The second secon
				these proposed modifications

Section of NP	SNC Reg. 16 Representation	Examiner Response	SNC Officer Commentary
		Appendix C – amend the second sentence to ad,	fall within this category, and
		"The criteria are based on paragraph 101 the	uld therefore not be
		National Planning Policy Framework (July 221)."	re lired to undergo a further
			prood of consultation.
			Officers consider it appropriate
			to accept the examiner's
			remaining modifications to this
			policy.
STA8: Surface	At Reg 14. the Council made comments regarding	Norfolk County Council, Lead Loca Flood	The examiner has addressed the
Water Drainage	the requirement for further evidence relating to the	Authority, has made detail representations	Council's Reg. 16 response
	areas of localised flooding, beyond that of local	concerning his policy and its porting	which raises the need to be
	knowledge. We would reiterate that to ensure that	justification. The taken account of those	clearer on empirical evidence of
	full effect can be given to the policy it is important	reresentations, and others that have been made	frequency, severity and location
	to have factual and documented evidence over	ncerning the policy and I consider that the policy	of flooding incidents in the
	frequency and severity of flooding incidents.	d its stification require modification in order to	parish.
	It would also be useful to have some clarity over	ple clearer d more comprehensive policy	'
	how the main policy text adds to existing South	guida e for cure users of the Plan. I therefore	The examiner's revision of the
	Norfolk Development Management Policie and is	recomme modification PM7 to address this	policy text makes it clearer and
	therefore in conformity with NPPF Para 16, which	maler.	more concise and therefore
	states that when plan making, a policy should serve		easier for decision-makers to
	a clear purpose, avoiding unnecessary uplication	Militation PM7:	apply when determining
	of policies that apply to a particular area.		applications.
		Amend title of policy to read "Surface Water	''
		Drainage and Flood Risk".	Officers consider it appropriate
			to accept the examiner's
		Delete existing policy text in full, and replace with:	modifications.
		"Development proposals within the Plan area	
		should be accompanied by an appropriate	
		assessment which demonstrates:	
		that the development will not increase flood	
		risk to the site or surrounding area from fluvial,	
		groundwater, surface water or other water	
		sources, and	
		i	1

Section of NP	SNC Reg. 16 Representation	Examiner Response	SNC Officer Commentary
		that the development will have no adver-	
		impacts upon surface water drainage the	
		area.	
		Where appropriate, development reposals ould	
		incorporate Sustainable Drainage (SuDS) measured and any other necessary mitigations in other to	
		reduce the risk of flooding, and actual proposals	
		for the future maintenance and it agement it	
		those drainage measures."	
		Paragraph 5.2.15 – delegecond, this and	
		final sentences.	
		Paragoph 5.2 5 – add new second sentence	
		to ad as follow	
		Sigure 2 shows the locations within the parish with surface and the flooding events have occurred	
		during ecept years."	
		during seed years.	
		Figure 30 – delete in its current form, and replace	
		wit a map (also to be numbered Figure 30) showing	
		whole parish and identifying the locations of	
		recorded and documented surface water flooding	
		events and issues in the parish during recent years,	
		based on the datasets held by the Lead Local Flood	
		Authority (LLFA) and the Environment Agency (as	
		referenced in the representations submitted by the	
		LLFA).	
		<u>_</u>	
	X		
•			

Section of NP	SNC Reg. 16 Representation	Examiner Response	SNC Officer Commentary
Section of NP STA9: Business Development	At the Reg. 14 stage, the Council made comments regarding how the usage of the extended area relating to home working would be controlled once permission was granted. The response states that the expectation is this would be dealt with through planning conditions or a change of use application. This is not currently explicit in the policy and we would recommend that the policy be added to by including setting out any limitations to home working or reuse of building used for home working. This will provide a clear justification for the imposition of the conditions on home-working proposals envisaged by the neighbourhood plan group to ensure that any uses don't cause detriment to the amenity of the area.	Policy STA9 (Business development) sets out the environmental criteria that will be assessed for the support of new business and employment developments in the Plan area and it rudes support for the incorporation of high-spect broadband, electric car charging points, locarbon heating and energy sources and rainwater heavest g where possible. I am satisfied that the policy is clear and consistent with current national purey and guidence particularly in respect of its promotion of good design and systainable forms to evelopment. However, the reis an error in the supporting justication, at paggraphs 3.6, which should be a receted and I add to this point by recommended hodification PM8. Modiciation 1/18:	The examiner has not sidered it necessary to remmend adding in the funer detail as suggested by the Council. This means that the Council will need to exercise its planning judgement in respect of the implementation of the policy. On balance, officers consider it acceptable to progress the Neighbourhood Plan in line with the examiner's recommendations.



South Norfolk Council

Starston Neighbourhood Plan - Decision Statement



1. Summary

Following an independent examination, South Norfolk Council has received the examiner's report relating to the Starston Neighbourhood Plan. The report makes a number of recommendations for making modifications to policies within the Neighbourhood Plan. South Norfolk Council as decided to make these modifications to the Neighbourhood Plan, albeit with two minor, focused amendments and to allow the Neighbourhood Plan to proceed to a referendum within the neighbourhood area.

2. Background

Following the submission of the Starston Neighbourhood Plan to Jouth Norfolk Control in November 2021, the Neighbourhood Plan was published in accordance with Figuration 16 of the Neighbourhood Planning (General) Regulations 2012 and representations invited. The publication period took place between 21st January and 4th March 2022.

The local planning authority, with the approval of Sarston Noish Council, subsequently appointed an independent examiner, Mr Derek Stebbing to conduct an examination of the submitted Neighbourhood Plan and conclude as to whenever it means the Bally Conditions (as defined by Schedule 4B of the Town and Country Plannin Act 1990) and consequently whether the Plan should proceed to referendum.

The examiner's report concludes that, subject to make certain recommended modifications, the Neighbourhood Plan meets the back conditions or neighbourhood planning and should proceed to a Neighbourhood Planning reference within the copted neighbourhood area.

3. Decision

Having considered each of the reconnected to make these modifications to the Neighbourhood Plan, albeit with two minds a trial ament pents. This is in accordance with section 12 of Schedule 4B to the Town and Country Planting Ac. 1990. The Council considers this decision will ensure that the Neighbourhood lantiets are basic conditions.

The following table sets out the examiner's recommended modifications, the Council's consideration those recommendations, and the Council's decision in relation to each recommendation.



Strict to the podifications approved by South Norfolk Council, as set out in the table below, the Council is satisfied that the Neighbourhood Plan should proceed to a referendum within the neighbourhood area, in accordance with part 12(4) of Schedule 4B of the Town & Country Planning Act 1990.

Section	Examiner's recommendation	Council consideration of recommendation	puncil decision
Section 4 - Vision and Objectives	Add new paragraph 4.5 to read as follows: "The Starston Neighbourhood Plan is in conformity with the National Planning Policy Framework, in particular taking a positive approach that reflects the presumption in favour of sustainable development." (As contained in the Parish Council's response to the examiner questions of 17 March 2022).	The Council agrees with the addition of the new paragraph.	Accept examiner's recommended diffication.
Policy STA1 – Location and Scale of Residential Development – Exception Policy	Delete the words "Exception Policy" in the title of the policy. Delete existing policy text in full and replace with: "Proposals for new small-scale residential development in the Plan area, including rural affordable housing acception schemes, will be supported, with the exception proposals situated within the sensitive gap between Starston village and Harleston which is supported to Policy STA5, where it can be demonstrated that: • the proposals will have no adverte impacts upon the character and nature of the existing settlement pattern in the Plan area and upon the landscape character of the area; • there is good accessions and accordance provides and shops; • the design of a tosed new dwellings is of high quality in accordance with the requirements of Policy STA4; • that the development will not lead to increased flood rick or have any any error impacts upon surface water chainage in the area, in accordance with Policy STA8. All levelopment provosals should take account of the streton begin Coldelines and Codes (2021), which is a	The Council agraes that the examiner's resommended modifications will help to ensure the policy neets the Basic Constants, in particular that it meets the requirements of the MAPF.	Accept examiner's recommended modification.

Section	Examiner's recommendation	Council consideration of recommendation	council decision
	supporting document to the Plan."		
	Paragraph 5.1.22 – delete existing text in full, and replace with:		
	"The limited scale of future residential development in the parish up to 2042 will enable 'slow and careful development', allowing Starston to continue to be a small and vibrant rural parish, with a strong sense of community."		
Policy STA2 – Type of Residential Development	Delete the existing six bullet point types of housing set out within the policy text, and replace with the following four bullet point types of housing: • small homes suitable for newly formed households and people wishing to downsize from larger houses;	The council agrees that the recommended modification would provide further classy to the policy.	Accept examiner's recommended modification.
	affordable housing schemes, including the provision of First Homes for discounted le;		
	homes for agricultural workers, in accordant with South Norfolk Council policy;		
	custom-build or self-build home.		
	Delete Footnote no. 22, and re-number		
	Footnote Nos. 23-36 to 22-35 .		
Policy STA4 - Design of Development	Delete the word "parish" with a first line of the policy text and replace with "Plan area".	The Council agrees that the recommended modification would provide further clarity to the policy.	Accept examiner's recommended modification.

Section	Examiner's recommendation	Council consideration of recommendation	council decision
Policy STA5 - Strategic Gap	Amend title of policy to read "Countryside between Starston Village and Harleston" Delete existing policy text in full and replace with:	The Council agrees that dese modifications will help to a sure that the policy meet the Bank Conditions.	Accept examiner's recommended mo fications.
	"Development proposals within the area of open countryside identified on Figure 23 between the settlements of Starston and Harleston will be assessed to ensure that they respect and retain the generally open and undeveloped nature of that area. Proposals within that area that would clearly lead to the erosion of local distinctiveness and the character of Starston, or to the coalescence of settlements, will not be supported."		
	Figure 23 – delete in its current form and replace with a larger scale map showing the full extent of land within the pariabetween Starston village and Harleston. A broad hat ded notation should be applied to the land extending between the Starston settlement boundaries (as defined on Figure 3) and the parish boundary (to the east and south-earth. The mation should be applied such that it is not related to property or high boundaries, or to road/byway alignments and that it represents an overlay above such features.		
	The notation panel for Figure 23 should be sended to lead		
	"Area of countryside between Starste village and Harleston covered by Pok		

*

Section	Examiner's recommendation	Council consideration of recommendation	council decision
Policy STA7 – Local Green Spaces	Delete the word "exceptional" in the second sentence of the second paragraph of policy text and replace with "special"; also delete the final sentence in the second paragraph of the policy: "Development on or adjacent to a Local Green Space that would adversely impact upon its special qualities will not be supported." Paragraph 5.2.13 – delete the words "Environmental Bill (2020) in the third sentence and replace with "Environment Act (2021)" Appendix C – amend the second sentence to read, "The criteria are based on paragraph 101 of the National Planning Policy Framework (July 2021)."	The Council agrees that these modifications would proving added clarity as regards this policy and help to ensure that meets the Basic Conditions. However, the Council proposed to correct two factor (errors as permitted by Para. 1916) (f) of Scheinle 4B of the Tovic & Country Planning Arch which relate to represent to specific paragraphs have NPPF. The second paragraph of Policy School of the NPPF in the context of the protection accorded to Local Green Spaces. The latest (July 2021) version of the NPPF sets out details on the protection of Local Green Spaces within paragraphs 101-103. In addition, the recommendation for a reference to paragraph 101 of the NPPF in Appendix C would render the sentence factually incorrect. It is paragraph 102 of the NPPF that sets out the criteria for designation of Local Green Spaces.	Al and the first sentence of the second paragraph of STA7 to real. These Local Green Spaces are protected in accordance with paragraphs 101-103 of the National Planning Policy Framework." Amend the second sentence of Appendix C to read: "The criteria are based on paragraph 102 of the National Planning Policy Framework (July 2021)." Accept all of the examiner's other recommended modifications to this policy and associated supporting text.
	*C		

Section	Examiner's recommendation	Council consideration of recommendation	co incil decision
Policy STA8 – Surface Water	Amend title of policy to read "Surface Water Drainage and Flood Risk".	The Council agrees that be revised policy and figure sould provide greater clarification of ensure that the Purcy meets the requirements of the Bass. Conditions. As apt examiner's removal fication.	
Drainage	Delete existing policy text in full, and replace with:		
	"Development proposals within the Plan area should be accompanied by an appropriate assessment which demonstrates:		
	that the development will not increase flood risk to the site or surrounding area from fluvial, groundwater, surface water or other water sources, and		
	that the development will have no adverse impacts upon surface water drainage in the area.		
	Where appropriate, development proposals should incorporate Sustainable Drainage (SuDS) measure and any other necessary mitigations in order to reduce the rick of flooding, and include proposals for the future maintenance and management of those drainge measures."		
	Paragraph 5.2.15 – delete second, third and final sentences.		
	Paragraph 5.2.15 – add new second sentence to read follows:		
	"Figure 30 shows the locations within the parish where surface water flooding even that the during recent years."		
	Figure 30 – delete in a surrent for and replace with a map (also to be numbered Figure 2) showing the whole parish and		
	identifying the locations of scorded and documented surface water flooring clents are issues in the parish during recent years, based on the data at held by the Lead Local Flood Authoric (LLFA) and the Environment Agency (as referenced in the recessentations submitted by the LLFA).		

Section	Examiner's recommendation	Council consideration of recommendation	cd incil decision
Paragraph 5.3.6	Amend reference to Policy STA10 to read "Policy STA9".	The Council agrees to the correction to improve claim	At ept examiner's recommended mo fication.
Section 7 – Implementation	Amend title preceding this paragraph to read "Future Reviews"	The Council ees thrunis modification would revide add d	Accept examiner's recommended modification.
	Delete first sentence of this paragraph in full, and replace with new first sentence to read:	clarity and to help usure the the Neighbourhood Plant in accord with a tional planning and ance.	
	"The plan will be reviewed at regular intervals during the period up to 2042 to ensure that it continues to be consistent with national policy and the strategic policies the Greater Norwich Local Plan and the South Norfolk Local Plan, or any other strategic plan covering the parish."	With the original planning goldanies.	
	Delete the word "update" in the second sentence of paragraph and replace with "review".		

4. Next Steps

This Decision Statement and the examiner's report into the Starston Neighbourhood Plan will be made available at:

- www.southnorfolkandbroadland.gov.uk/neighbourhood-plans
- Harleston Library Swan Lane, Harleston, IP20 9AW (Open Mon & Fri: 11:30-19:00; Well 10:00-19:00; Sat: 11:30-16:00)
- South Norfolk Council offices South Norfolk House, Cygnet Court, Long tratton, Norwich, NR15 2XE (normal opening times: 8:15am to 5pm Monday to Friday Slosed weekends and Bank Holidays)

N.B the offices are open for pre-booked appointments only

If you wish to make an appointment to view the documents, please council the Place Shaping Team on (01508) 533805

South Norfolk Council is satisfied that with the modifications it has approved, and etailed above, the Starston Neighbourhood Plan should proceed to a referendum within the periodourhood area, in which the following question will be posed:

'Do you want South Norfolk Council to use the Neighbour good can for Starston to help it decide planning applications in the neighbour good can for Starston to help it

Further information relating to the referendum was published by South Norfolk Council in due course.





Agenda Item Cabinet Cabinet 26 September 2, 22

Tivetshall Neighbourhood Plan – Consideration of Examiner's Report

Report Author(s): Richard Squires

Senior Community Planning Cicer

(01603) 430637

richard.squires@southnorfolkandbandland.gov.uk

Portfolio: External Affair and Polic, Stroper Economy

Ward(s) Affected: Beck Dick burgh and Scole

Purpose of the Report

South Norfolk Council has received the irrependent examiner's report in relation to the Tivetshalls Neighbourhood Jan. It can aminer suggests several recommended modifications to the Neighbourhood Plan and concludes that, subject to these modifications, it should preceive referendum. South Norfolk Council should now decide whether it is satisfied with these recommendations.

Recomment at ins:

1. Cabbet approve each of the recommended modifications to the Tivetshalls Neighbourhood Plan, as detailed within the examiner's report, and publish a Decision Statement setting out the Council's response and announcing the ention for the Neighbourhood Plan to proceed to a referendum.

1. Summary

- 1.1 South Norfolk Council has now received the report of the independent examiner appointed to inspect the submitted Tivetshalls Neighbourhood Plan (see Appendix 1). In accordance with paragraph 12 of Schedule 4B of the Town & Country Planning Act 1990, South Norfolk Council should now decide on what action to take in respect of each of the examiner's recommendations.
- 1.2 The examiner has recommended sixteen modifications to the Neighbor mood land in order to ensure it meets the Basic Conditions of neighbourhood planning. On the basis that these modifications are made, the examiner is satisfied that the Planshould proceed to a referendum.

2. Background

- 2.1 The submitted Tivetshalls Neighbourhood Plan (which can be newed by each of the submitted Tivetshalls Neighbourhood Plan (which can be newed by each of the submitted by a statutory six week publication period in which the submitted the submitted by a statutory six week publication period in which the submitted by a statutory six week publication period in which the submitted by a statutory six week publication period in which the submitted by a statutory six week publication period in which the submitted by a statutory six week publication period in which the submitted by a statutory six week publication period in which the submitted by a statutory six week publication period in which the submitted by a statutory six week publication period in which the submitted by a statutory six week publication period in which the submitted by a statutory six week publication period in which the submitted by a statutory six week publication period in which the submitted by a statutory six week publication period in which the submitted by a statutory six week publication period in which the submitted by a statutory six week publication period in which the submitted by a statutory six week publication period in which the submitted by a statutory six week publication period in which the submitted by a statutory six week publication period in which the submitted by a statutory six week publication period in which the submitted by a statutory six week publication period in which the submitted by a statutory six week publication period in which the submitted by a statutory six week publication period in which the submitted by a statutory six week publication period in which the submitted by a statutory six week publication period in which the submitted by a statutory six week publication period in which the submitted by a statutory six week publication period in which the submitted by a statutory six week publication period in which the submitted by a statutory six week publication period in which the submitted by a statutory
- During the six week publication period, which tack place between 29th April and 15th June 2022, a total of sixteen representations here received from eight different organisations/individuals (click nere for details of responses). These representations were submitted, all it with the Neighbourhood Plan and supporting information to the independent examiner, Mr Nigel McGurk, the appointment of whom as confirmed by south Norfolk Council in June.
- 2.3 The examination as conducted y written representations during July/August 2022 (the examine) scioling a public hearing would not be required).

3. Current pos ion/finama

- 3.1 The remember modifications are set out in the examiner's report (see Appendix 2), we'ver, for ease of reference, all of the examiner's recommendations and the proposed responses from South Norfolk Council are set out in a Decision Statement, comprising Appendix 3 to this report.
- 3.2 Eac of the recommendations involves modifying the wording of policies/ supporting text within the Neighbourhood Plan, in order to bring the document in with the Basic Conditions of neighbourhood planning, as set out in paragraph 8(2) of Schedule 4B to the Town and Country Planning Act 1990. None of the Neighbourhood Plan policies have been recommended for deletion.
- 3.3 During the regulation 16 publication stage, South Norfolk Council submitted nine representations relating to different elements of the submitted Plan. These representations, the examiners recommendations relating to the respective elements of the Neighbourhood Plan, and some subsequent commentary from

- Council officers for the purposes of this report, are available to view within Appendix 2.
- 3.4 Having reviewed the examiner's report, officers consider that the examiner's recommendations substantively address the concerns raised by the Council and are otherwise well reasoned. Therefore officers do not consider that there is an clear need for the Council to take a different view to that of the examiner. Officer are content with the recommended modifications. Furthermore, the Tivetshalls Neighbourhood Plan steering group has confirmed that it is satisfied with the recommended modifications of the examiner.

4. Proposed action

- 4.1 It is proposed that South Norfolk Council approves each of the examiner's recommended modifications, as detailed in his report, and accorrises the Neighbourhood Plan to proceed to a referendum within the neighbourhood area.
- 4.2 Following this decision, officers will publish the Council's Decision Statement on its website and notify Tivetshall Parish Council and the individuals and organisations which responded at the Residation 16 public alon stage.
- 4.3 This will fulfil South Norfolk Councils obligation in terms of paragraph 12 of Schedule 4B of the Town & Councils obligation in terms of paragraph 12 of Schedule 4B of the Town & Councils obligation in terms of paragraph 12 of Schedule 4B of the Town & Councils obligation in terms of paragraph 12 of Schedule 4B of the Town & Councils obligation in terms of paragraph 12 of Schedule 4B of the Town & Councils obligation in terms of paragraph 12 of Schedule 4B of the Town & Councils obligation in terms of paragraph 12 of Schedule 4B of the Town & Councils obligation in terms of paragraph 12 of Schedule 4B of the Town & Councils obligation in terms of paragraph 12 of Schedule 4B of the Town & Councils obligation in terms of paragraph 12 of Schedule 4B of the Town & Councils obligation in the Schedule 4B of the Town & Councils obligation in the Schedule 4B of the Town & Councils obligation in the Schedule 4B of the Town & Councils obligation in the Schedule 4B of the Town & Councils obligation in the Schedule 4B of the Town & Councils obligation in the Schedule 4B of the Town & Councils obligation in the Schedule 4B of the Town & Councils obligation in the Schedule 4B of the

5. Other options

- 5.1 South Norfolk Council ould decide not to approve either one of the examiner's recommendations, should it wish, and make alternative proposals.
- However, should the scal processing authority propose to make a decision that differs from the of the saminer's recommendations (and the reason for the difference is wholly or as a result of new evidence or a new fact or a different view then by the authorities about a particular fact) then the local authorities
 - (a) is recorded to notify all those identified in the Neighbourhood Plan consultation standard about this position and invite representations over a six week period;
 - (b) pay fer the issue to an independent examination if it is considered propriate.
- 5.3 Officers do not consider that any of the examiner's recommended modifications would prevent the Neighbourhood Plan from meeting the Basic Conditions set out in paragraph 8 of Schedule 4B of the 1990 Act.

6. Issues and risks

- 6.1 **Resource Implications** Officers will be required to publish the Decision Statement online and send a copy to the Parish Council and previous consultees.
- 6.2 The preparation for and holding of the local referendum will demand a significant amount of officer time, particularly from within the Electoral Services team and a lesser extent, the Place Shaping team. This will be met from the existing staff resource.
- The Council is required to pay for the referendum and this will be me from within the existing budget. The average cost of a Neighbourhood Planteferencem is approximately £4,500. It is worth noting that, to date, the Council has been able to claim £20,000 from DLUHC for each Neighbourhood Plant hat have een approved to proceed to a referendum.
- 6.4 **Legal Implications** The procedures highlighter within this reput follow legislation set out in the Neighbourhood Planning Leneral) Regulations 2012 (as amended) and Schedule 4B of the Town & Country Figning Ac 1990.
- 6.5 **Equality Implications** An Equalities Implications on the submitted Neighbourhood Plan.
- 6.6 Environmental Impact Habit is Regrection Assessment and Strategic Environmental Assessment Screening Reports have been produced for the Plan and agreed with the Environmental Assessment Agree, Historic England and Natural England.
- 6.7 **Crime and Disorder** The Plan is not likely to have any impacts on crime and disorder, nor is it likely have any impacts on disadvantaged groups.
- 6.8 **Risks** No other paricular associated with the Neighbourhood Plan are identified

7. Co clu n

In accordance with the conclusions of the independent examiner, it is proposed that Calinet agree to make the recommended modifications to the Tivetshalls Neighborhood Plan and to approve it for a referendum within the neighbourhood area.

8. Recommendations

8.1 Cabinet to approve each of the recommended modifications to the Tivetshalls Neighbourhood Plan, as detailed within the examiner's report, and publish a Decision Statement setting out the Council's response and announcing the intention for the Neighbourhood Plan to proceed to a referendum.

Background papers

<u>Tivetshalls Neighbourhood Plan – Submission Version</u>
<u>Tivetshalls NP Regulation 16 Consultation Responses</u>



Appendix 1: Tivetshalls Neighbourhood Plan Independent Examiner's port

Appendix 2: South Norfolk Council Reg. 16 representations and exampler responses

Appendix 3: Tivetshalls Neighbourhood Plan - Proposed Decision Steemen

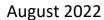


Appendix 1



The Tivetshalls Neighbourhood Plan Examination A Report to South Norfolk Council

by Independent Examiner, Nigel McGurk BSc (Hons) MCD MBA MA



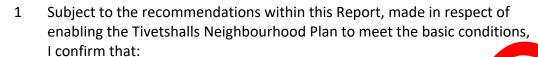


Contents

- 1, Summary
- 2, Introduction
- 3, Basic Conditions and Development Plan Status
- 4, Background Documents and the Tivetshalls Neighbourhood
- 5, Public Consultation
- 6, The Neighbourhood Plan: Introductory Section
- 7, The Neighbourhood Plan: Policies
- 8, The Neighbourhood Plan: Other Matters
- 9, Referendum



1. Summary





- having regard to national policies and advice contained in greance issued by the Secretary of State it is appropriate to make the neighbourhood plan;
- the making of the neighbourhood plan contribute to the achievement of sustainable development;
- the making of the neighbourhood plan is in general conformity with the strategic policies contained in the divelopment plan one area of the authority (or any part of that area).
- the making of the neighbourhood plan does at bread, and is otherwise compatible with, European Union (Example 1) and is
- the making of the neighbourhood plan is not likely to have a significant effect on a Expopean site of a European offshore marine site, either alone or it combination with the plans or projects.
- Taking the above into assount, and that he Tivetshalls Neighbourhood Plan meets the back conditions and Lecommend to South Norfolk Council that, subject to modification, it should proceed to Referendum.

77

¹ It is confirmed in Chapter 3 of this Report that the Tivetshalls Neighbourhood Plan meets the requirements of Paragraph 8(1) of Schedule 4B to the Town and Country Planning Act 1990.

2. Introduction

The Neighbourhood Plan



- This Report provides the findings of the examination into the livetship's Neighbourhood Plan (referred to as the Neighbourhood Plan) prepared Tivetshall Parish Council.
- As above, the Report recommends that the Neighbourhood, can show a go forward to a Referendum. At Referendum, should more than 5 %, votes be in favour of the Neighbourhood Plan, then the Plan would be vormally made by South Norfolk Council.
- The Neighbourhood Plan would then ham part of the relevant development plan and as such a would be used to retermine planning applications and guide planting decisions in the wetshalls Neighbourhood Area.
- 6 Neighbourhood planing provide companities with the power to establish their or a policies to shape ature development in and around where they live and work.
 - "Neighbourhe of plant are ses communities the power to develop a shared vision for heir area. Neighbourhood Plans can shape, direct and help aenve able development."

 (Paragraph 29, National Planning Policy Framework)
- As a firmed under "Legal and Regulatory Compliance" in Section 2 on page 3 or the Basic Conditions Statement, submitted alongside the eighbourhood Plan, Tivetshall Parish Council is the Qualifying Body, timately responsible for the Neighbourhood Plan.
- Section 2 of the Basic Conditions Statement also confirms that the Neighbourhood Plan relates to the development and use of land in the designated Tivetshalls Neighbourhood Area and that there is no other neighbourhood plan in place in the Tivetshalls Neighbourhood Area.

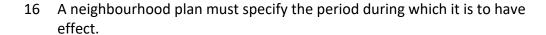
Frimax – Land, Planning & Communities

In this regard, the Tivetshalls Neighbourhood Plan meets with the aims and purposes of neighbourhood planning, as set out in the Localism Act (2011), the National Planning Policy Framework (2021) and Planning Practice Guidance (2014).

Role of the Independent Examiner

- 10 I was appointed by South Norfolk Council to conduct the examination of the Tivetshalls Neighbourhood Plan and to provide this port.
- As an Independent Neighbourhood Plan Examiner, I am independent of the Qualifying Body and the relevant Local Authority. I do not have any interest in any land that may be affected by the Newhbourhood Plan and I possess appropriate qualifications and experience.
- I am a chartered town planner and have to years' a rect experience as an Independent Examiner of Noghbourh and Planting and development experience, gained across the public, private, pair aship and community sectors.
- 13 As the Independ at Examiner I must make one of the following recommendation:
 - that the highbour Plan should proceed to Referendum, on the hasis that it leets all legal requirements;
 - the Neighbourhood Plan, as modified, should proceed to Refer dum;
 - that me Neighbourhood Plan does not proceed to Referendum, on the basis that it does not meet the relevant legal requirements,
- If recommending that the Neighbourhood Plan should go forward to Referendum, I must then consider whether the Referendum Area should extend beyond the Tivetshalls Neighbourhood Area to which the Plan relates.
- Where modifications are recommended, they are presented as bullet points and highlighted in **bold print**, with any proposed new wording in *italics*.

Neighbourhood Plan Period





- 17 The title page of the Neighbourhood Plan refers to the plan period as "2022 2042."
- 18 Taking this into account, the Neighbourhood Plan meets the requirement in respect of specifying the period during which it is to have effective.

Public Hearing

- According to the legislation, it is a general rule that neighbourhood plan examinations should be held without a puric hearing by written representations only.
- However, it is also the case the when the caminer considers it necessary to ensure adequate examination, fancisue, or to ensure that a person has a fair chance to get a case, then a person has inchearing must be held.
- Further to anside ation of the information submitted, I determined not to hold a public saring of the examination of the Tivetshalls Neighbourhood and.
- However further to consideration of the submission documents, I wrote to the Quality of Body in respect of matters where further information was sou. At the same time, in line with good practice, the Qualifying Body we provided with an opportunity to respond to representations received uring the Submission consultation process.

3. Basic Conditions and Development Plan Status

Basic Conditions



- 23 It is the role of the Independent Examiner to consider whether a neighbourhood plan meets the "basic conditions." These were set on law² following the Localism Act 2011.
- 24 Effectively, the basic conditions provide the rock or found tip supon which neighbourhood plans are created. A neighbourhood plan musts the basic conditions if:
 - having regard to national policies and advice ontained in guidance issued by the Secretary of State it is appropriate to take the neighbourhood plan;
 - the making of the neighbourhood per control utes to the achievement of sustantable development.
 - the making of the nearbbourhood plan is in general conformity with the strategic policies counted in the development plan for the area of the authority (or any part of that area);
 - the making of the neighbourh, od plan does not breach, and is otherwise ampatible with, European Union (EU) obligations; and
 - prescribed anditions are met in relation to the neighbourhood plan and pre-ribed and share been complied with in connection with the proposition of the neighbourhood plan.
- Regulations 32 and 33 of the Neighbourhood Planning (General) egulations 1012 (as amended) set out two additional basic conditions to those court in primary legislation and referred to above. Of these, the for owing basic condition, brought into effect on 28th December 2018, oplies to neighbourhood plans:
 - the making of the neighbourhood development plan does not breach the requirements of Chapter 8 of Part 6 of the Conservation of Habitats and Species Regulations.³

-

² Paragraph 8(2) of Schedule 4B of the Town and Country Planning Act 1990 (as amended).

³ ibid (same as above).

- In examining the Plan, I am also required, as set out in sections 38A and 38B of the Planning and Compulsory Purchase Act 2004 (as amended by the Localism Act), to check whether the neighbourhood plan:
 - has been prepared and submitted for examination by a qualifying body;
 - has been prepared for an area that has been properly designated for such plan preparation (under Section 61G of the Town and Country Planning Act 1990 (as amended);
 - meets the requirements to i) specify the period to which it has
 effect; ii) not include provision about excluder evelopment; and
 iii) not relate to more than one Neighbourhood.
 - its policies relate to the development and use of law for a designated Neighbourhood Area in life, with the requirements of Section 38A of the Planning and Computerry Purchase Act (PCPA) 2004.
- 27 An independent examiner must also consider whether a neighbourhood plan is compatible with the Contention rights.⁴
- I note that, in line with legislative equirements, a Basic Conditions
 Statement was submitted along de the Neighbourhood Plan and this sets out how, in the quantying body's linical, the Neighbourhood Plan meets the basic conditions.

⁴ The Convention rights has the same meaning as in the Human Rights Act 1998.

⁸ Erimax – Land, Planning & Communities

European Convention on Human Rights (ECHR) Obligations

- 29 I am satisfied, in the absence of any substantive evidence to the contrary, that the Neighbourhood Plan has regard to fundamental rights and freedoms guaranteed under the ECHR and complies with the Human Plant Act 1998.
- In the above regard, information has been submitted to demostrate that people were provided with a range of opportunities to energy with plan making in different places and at different times. A Consultation catement was submitted alongside the Neighbourhood Plan and the role of public consultation in the plan-making process is considered later. This Report.

European Union (EU) Obligations

- In some limited circumstances, wherea neighborhood plan is likely to have significant environmental effects, it may require a Strategic Environmental Assessment. It is regard ational advice states:
 - "Draft neighbour ood plan proposal should be assessed to determine whether the plane's likely to have significant environmental effects."

 (Planning actice quidance⁵)
- This process is on an referred to as "screening"⁶. If likely environmental effect are an environmental report must be prepared.
- The Strate, Environmental Assessment Screening Report submitted along the the Neighbourhood Plan concluded that:
 - ...the Tivetshalls Neighbourhood Plan is not likely to have significant vironmental effects and full SEA is not required. There are no site anocations within the Neighbourhood Plan."
- The statutory bodies, Historic England, Natural England and the Environment Agency were all consulted and all agreed with the conclusion above.

⁵ Planning Guidance, Paragraph 027, Ref: 11-027-20150209.

⁶ The requirements for a screening assessment are set out in in Regulation 9 of the Environmental Assessment of Plans and Programmes Regulations 2004.

- In addition to SEA, a Habitats Regulations Assessment identifies whether a plan is likely to have a significant effect on a European site, either alone or in combination with other plans and projects. This Assessment must determine whether significant effects on a European site can be ruled out on the basis of objective information⁷. If it is concluded that there is likely to be a significant effect on a European site, then an appropriate assessment of the implications of the plan for the site must be undealer.
- In the case People Over Wind & Sweetman v Coillte Teoranta (*People over Wind" April 2018), the Court of Justice of the European Union clarified with it is not appropriate to take account of mitigation measures when screening plans and projects for their effects on Europea projected habitats under the Habitats Directive. In practice this means that if a likely significant effect is identified at the screening stage of a habital assessment, an Appropriate Assessment of those effects must be undertaken.
- In response to this judgement, the government made consequential changes to relevant regulation arrough to Conservation of Habitats and Species and Planning (Varior Amendments). Trushed and Wales) Regulations 2018, allowing heighbourhood plans and development orders in areas where there could be vizity significant effects on a European protected site to be subject to an oppropriate Assessment to demonstrate how impacts will be mitigated in the same way as would happen for a draft Local Plan of a planning application.
- A Habitat Registions aroung Report was produced by South Norfolk Council and subjected alongside the Neighbourhood Plan. The Report asset 30 who policies of the Neighbourhood Plan would give rise to the potential for a likely significant effect on Natura 2000 European sites either with or in relative proximity to the Neighbourhood Area.
- 39 What there are no designated European sites in the Neighbourhood Area, ie Report recognised that Norfolk Valley Fen Special Area of Conservation AC) and Waveney and Little Ouse Fens SAC are within 15km of the Neighbourhood Area.

⁷ Planning Guidance Paragraph 047 Reference ID: 11-047-20150209.

40 The Screening Report concluded that:

"The screening assessment suggests that there will be no likely significant effect of the proposed Tivetshall St Mary and St Margaret Neighbourhood Plan on European designated sites, and therefore that a full Appropriate Assessment is not required."



In response to consultation on the outcome of the process, the statory consultee Natural England stated that:

"Based on the documents provided, it is Natural England's under Linding that there are no housing allocations included within the livet hall St Mory & St Margaret Neighbourhood Plan and that it is in general informit with the Broadland and South Norfolk Local Plan. On this basis we are with the conclusions of the SEA and HRA."

42 Further to all of the above, I am mindful that national vicance establishes that the ultimate responsibility for determining whether a draft neighbourhood plan meets EU pligations as with the local planning authority:

"It is the responsibility of the proposal full the regulations appropriate to the name of a scope of a neighbourhood plan proposal submitted to it have been as at in order for the proposal to progress. The local planning at hority must decide whether the draft neighbourhood plan is comparable with EU regulations (including obligations under the arrival c Environmental Assessment Directive)" (Planning Practic Guidance⁸).

- In under sking the work that it has and in reaching the conclusions that it has, South Porfolk Council has no outstanding concerns in respect of the New York Dan's compatibility with EU obligations.
- 44 Taking this and the recommendations contained in this Report into count, I am satisfied that the Neighbourhood Plan is compatible with European obligations.

⁸ ibid, Paragraph 031 Reference ID: 11-031-20150209.

4. Background Documents and the Tivetshalls Neighbourhood Area

Background Documents

- In completing this examination, I have considered various informan in 45 addition to the Tivetshalls Neighbourhood Plan. I also spent unaccompanied day visiting the Tivetshalls Neighbourhoo Area.
- Information considered as part of this examination has h 46 following main documents and information:
 - National Planning Policy Framework (regred to in this Report as "the Framework") (2021)
 - Planning Practice Guidance 114, as updated
 - Town and Country Planning Act 1990 (as amended)
 - The Localism Act (201
 - The Neighbourhog Plan Replation 12) (as amended)
 - Joint Core Strategy Randland, Norwich and South Norfolk (2011, amendments 2 4) (referred to in this Report as the "JCS")
 - South Ng folk Local Plan be Decific Allocations and Policies Documet (2015)
 - South N folk Local P Development Management Policies Domen 2015)
 - Basic nditions catement
 - ensultat n Statement
 - Representations received
 - A/HRA Screening Reports
 - Supporting Evidence

eighbourhood Area

- 47 The boundary of the Tivetshalls Neighbourhood Area is identified on Figure 2 on page 6 of the Neighbourhood Plan.
- The Tivetshalls Neighbourhood Area was designated by South Norfolk Council in July 2020.

The designation of the Neighbourhood Area satisfies a requirement in line with the purposes of preparing a Neighbourhood Development Plan under section 61G (1) of the Town and Country Planning Act 1990 (as amended).

5. Public Consultation

Introduction

- As land use plans, the policies of neighbourhoot plans form part of the basis for planning and development control decisions. Legislation requires the production of neighbourhood plans to be support to public consultation.
- 51 Successful public consultation enable a neign carhood plan to reflect the needs, views and priorities of the local community. It can create a sense of public ownership, help achieve consensus and provide the foundations for a 'Yes' vote at Referendum.

Tivetshalls Neighbor ood n Consultation

- A Co. Ultable the pent was submitted to South Norfolk Council alongs to the Neighbourhood Plan. The information within it sets out who was consulted and how, together with the outcome of the consultation, as required by the neighbourhood planning *Regulations*⁹.
- turing the Autumn of 2020 and further to the first Neighbourhood Plan eering Group Workshop, which took place in September 2020, a series of display panels introducing the concept of neighbourhood planning, were moved around the Neighbourhood Area for residents to consider.
- Between October 2020 and March 2021, Placecheck, an online application, invited the community to place pins on a map of the Neighbourhood Area, identifying views on various matters and over a hundred comments were received.

⁹ Neighbourhood Planning (General) Regulations 2012.

- 55 Over the same time period, Zoom meetings were held with various stakeholders and a business survey was carried out. A housing needs assessment was completed in March 2021; and a household survey was distributed to all households. The survey had a high, 43%, response rate.
- 56 Policy ideas were tested with the local community at a Fayre in May 2 and the draft Local Plan was produced for consultation between September and November that year. Draft consultation was supplied by a two-day launch exhibition held in the Village Hall.
- In addition to the above, public consultation was suppresed by, other things, use of the Parish Council website, the local control of the Parish Counc magazine, Facebook, flyers and posters. The household survivals publicised on the local South Norfolk radio station, Park Radio.
- Taking the Consultation Statement and the above according to the consultation of the c there is evidence to demonstrate the public consultation vas central to the plan-making process, that there we opportunities for people to have a say and that matters raised when duly considered
- Taking this and the submit information into account, I am satisfied that vetshal Reighbourhood Plan complied the consultation process for the with the neighbou loog planning egg/ dons referred to above.

6. The Neighbourhood Plan - Introductory Section



- In the interests of clarity and precision, I recommend the following changes (in *italics*) to the introductory section of the Neighbourhood Plan:
 - Page 3, Para 1.1, change line 5 to: "...'made,' it will form but of the development plan and South Norfolk..."
 - Page 4, Para 1.5, line 4, change to: "...documer as part of the development plan for the Neighbourhood Area will also include adopted Local Plan documents). The Neighbourhood can provides..."
 - Page 4, delete Para 1.6, which has been overtaken events
 - Page 5, delete Paras 1.8 and 1.3 which have been overtaken by events
 - Page 6, change annuation under Figure 2 to: "...annotations). The black line denotes the highbour" od Area, which is the same as the Parish Joundary."
 - Page 9, Page 2.10, delege last sentence ("The Local...")
 - Page 9 ara 2.2 elete last sentence ("The Tivetshalls...")

 - Page 10, Para 2.14, line 1, change to: "...JCS and is anticipated to

7. The Neighbourhood Plan – Neighbourhood Plan Policies

Housing and Design

Policy TIV1: Pattern and quantity of development

- The Neighbourhood Plan does not allocate land for development. As consequence, housing land allocations will be determined at the principle wide level by the Local Planning Authority.
- Notwithstanding this, Policy TIV1 see s to exert significant controls over the interrelated pattern and quantity of uture residential development.
- As presented, the first paragraph of the Policipus ears as a statement to the effect that, in respect to the present and quantity of residential development, the Neighbourn of Plan is great upon the yet-to-be determined policies of the emerging Local Plan.
- Such an approach fails to have regard to national guidance, which states that a planting poor y should be seen to be such as a planting poor y should be such as a planting poor y should be seen to be such as a planting poor y should be such as a planting poor y
 - "... repreise, precise and supported by appropriate evidence. It should be district to represent to the unique characteristics and planning context of the specific neighbourhood area for which it has been prepared."
- Para Policy IV1 comprises a general statement setting out the Or Ifying Body's preferences, rather than land use planning policy equirements.
- Statements and aspirations are generally more suited to the supporting text of a policy albeit that, in this circumstance, the Neighbourhood Plan is not allocating housing land and there is no substantive evidence to demonstrate that the Qualifying Body's preferences in respect of the form of development and size of development sites, can be delivered.

Erimax – Land, Planning & Communities

www.erimaxplanning.co.uk

¹⁰ Planning Guidance, Paragraph: 041 Reference ID: 41-042-20140306.

- 67 Given the above, I am unable to conclude that Policy TIV1 is deliverable, having regard to Paragraph 16 of the Framework, which requires plans to be deliverable.
- I also note that the Qualifying Body is not the Local Planning Authority and that consequently, it does not determine planning applications.

 Neighbourhood plans cannot dictate how a Local Planning Authority should determine planning applications and consequently, it is inappropriate for Policy TIV1 to state what the "primary consequential" in determining a planning application will be.
- 69 Further to the above, the Policy includes a reference to *lime 2d amount*' of windfall development, but provides no clarity in respect what the actually means. Consequently, this part of the Policy appears where contrary to national guidance, which requires purposes to be unambiguous¹¹:
 - "A policy in a neighbourhood plan should be clear and unambiguous. It should be drafted with sufficient clarity that a decign in maker can apply it consistently and with confidence when determining planning applications."
- In addition to this, it is not clear what is mucht by "where there is a current cluster of housing" or outside of the statlement boundary," no definition of what will be considered to be a "cluster of housing" is provided and the Veighbourhood Plan does not provide a plan of any settlement of any.
- Notwithstanding I of the above, I note that part of the Policy reflects detail to work the ensure that development reflects local characters.
- This ment of the Policy has regard to Chapter 12 of the Framework, "A lieving well-designed places," which recognises that the creation of 12 igh quality, beautiful and sustainable places is fundamental to what the 13 nning and development process should achieve.

¹¹ Planning Guidance, Paragraph: 041 Reference ID: 41-042-20140306.

- Taking everything into account, I recommend:
 - Policy TIV1 delete all of the Policy wording and replace with: "New residential development should respect the form, character and setting of the Neighbourhood Area's established pattern of development, including the open nature and aspects, linear arrangements and style of adjacent housing (see Character Appraisal in the Design Guidance and Codes, for guidance
 - 5.1.14 delete last sentence which reads as though is a Policy, which it is not



Policy TIV2: Housing size, type and tenure

- Policy TIV2 seeks to steer the housing mix for new development. In general terms, this has regard to Paragraph 62 of the Framework, which states that:
 - "...the size, type and tenure of housing needed for different groups the community should be assessed and reflected in planning polices..."
- However, as presented, the Policy appears to be found a upon the assumption that all new residential development in the high burhood Area will be provided on sites large enough to provide for a pusing real, including affordable housing.
- There is no substantive evidence to demonstrate that this is the case and rather, given the context of the Tivetchalls, it appears that it least a proportion of new residential development over the plan period will come forward on sites for one or forward numbers of hereing sites which cannot provide for the mixed envisaged in Polya V2.
- In this regard, as the trigger is prordable cousing is for ten or more dwellings, in the incress of classific appropriate for Policy TIV2 to specify that it appries to major development proposals and this is a matter addressed in the ecommendations below.
- The Policy includes the characteristic "particularly supported" but it is not clear, in the phence of an definitions, how this differs from "supported."

 Note that no example the use of the word "supported" in a Policy implies that no exampliance will not be supported. In the absence of any substantive viability information, there is nothing to demonstrate that the how a mix provided in the five bullet points is deliverable and consequently, I am unable to conclude that this part of the Policy has egard to Paragraph 16 of the Framework.
- There is no substantive evidence to demonstrate that it is deliverable for Policy TIV2 to enable a mix of incomes.
- 80 However, taking the supporting text into account, it is clear that the Policy aims to steer development proposals towards an ideal mix and this is a factor taken into account in the recommendations below.

I recommend:

Policy TIV2, change first sentence to: "Major residential development proposals should provide for a housing mix (size, type and tenure) that meets housing needs, with a view to enabling a mixed community."



- Policy TIV2, change second sentence to: "... Assessment, noise residential development proposals should provide a ell-bar mix of housing sizes, with a similar..."
- Policy TIV2, change third sentence to: "In determine the housing mix, major residential development proposals show demor rate how regard has been had to the proving of the follow **BULLET POINTS HERE)**
- Policy TIV2, change last sent ce to: "...above following types of housing..."



Policy TIV3: Design guideline and codes

82 National planning policy recognises that:



"Good design is a key aspect of sustainable development, creates bett places in which to live and work and helps make development acceptable to communities."

(Paragraph 126, the Framework)

- 83 JCS Policy 2 ("Promoting good design") seeks to ensure that all development is designed to the highest possible standar creating a strong sense of place.
- Policy TIV3 is focused on ensuring that high quarty development reinforces the Neighbourhood Area's positive qualities. In this cay, the folicy has regard to national policy and is in general conformity. The ne JCS.
- However, as presented, the wording of the first part graph of the Policy is unclear. No indication is proceeded in respect the withe Policy can "encourage" actions. Further, there is nothing to demonstrate that it is possible and realistic for development to "whance each of the settlement's aesthemic qualities.
- In the absence of substantive pidence to the contrary, the first part of the Policy does not have regard to the national policy requirement for plans to be deliverable.
- Designation of picisely that. It provides guidance rather than requirements. Whilst it is clearly in the interests of developers to take advantage of the Tivetshall Design Guidance and Codes, the guidance is the proposition and use of it cannot be enforced.
- 88 The Policy goes on to state that the "best" environmental standards are couraged. No indication is provided of what these might be and this part or the Policy appears ambiguous.

- Taking all of the above into account, I recommend:
 - Policy TIV3, delete the first sentence and change the second paragraph to create a new opening sentence, presented as a paragraph: "All new development in the Neighbourhood Area must demonstrate high quality design, reinforce local charact and respect the pattern of development, the rural characteriand the appearance of the Tivetshalls."



Delete the last two sentences and change the resent the Policy create the following two new sentences, separed into wo paragraphs: "To achieve this, development should constructed how it has taken account of the Tivetshalls Design idance and Codes.

Development which does not have regard local g which does not respond posicely to the char and aesthetic qualities of the Tivetshalls will be supported."



Policy TIV4: Non-designated Heritage Assets

90 Chapter 16 of the Framework, "Conserving and enhancing the historic environment," recognises that the nation's heritage assets comprise an irreplaceable resource. Paragraph 189 of the Framework requires all heritage assets to:



- "...be conserved in a manner appropriate to their significance
- 91 The Framework goes on to require plans to set out a provive streegy for the conservation and enjoyment of the historic environment of take opportunities to draw on the contribution made by the historic environment to the character of a place.
- Policy TIV4 identifies a number of non-designated critage assets and in so doing, it raises awareness of locally important historical stacks in the Tivetshalls, in addition to existing designated assets, and affords an additional layer of protection to the identified buildings and features. In this way, the Policy has regard to the Framework
- On the balanced consideration of development proposals affecting historic assets.
- Whether or no other circle ourhood planning policies in other plans fail to have regard to ational policy and effectively introduce new and different application to the protection of heritage assets which fail to have regard of the requirements set out in national policy, does not provide any basis for our-riding the basic conditions. If other such policies exist, they work simply comprise policies that could themselves, at any stage, be our-ridged because they do not meet the basic conditions.
- noted above, national heritage policy, as set out in the Framework is carefully worded. It is not so sweeping as to state, for example, that harm to heritage assets must simply be avoided. Rather, national policy has been designed in recognition of the fact that where development impacts upon heritage assets, some degree of harm to the significance of the asset may be unavoidable.

- 96 Taking this into account alongside the aim, amongst other things, of conserving and encouraging the enjoyment of the historic environment, national policy purposefully requires the balanced consideration of development proposals whereby the significance of the heritage asset, the level of harm (if any), the justification for the harm and the benefits arising from development can all be relevant factors.
- With specific regard to planning applications involving non-design heritage assets, national policy explicitly requires decision-meers to a balanced judgement, having regard to the scale of any mor loss and the significance of the heritage asset.
- Consequently, Policy TIV4's requirement for development possals, simply avoid harm to non-designated heritagessets does not to national policy and this is addressed in the remmendations below.
- As pointed out by South Norfolk Council, Boudicca Was public right of 99 way. It traverses a variety of footnaths, ridleways, lanes and roads and is not a non-designated heritage set.

100 Trecommend:

- Policy TIV gelete Boud W from the list of non-designated assets
- Polar TIVe hange the second part of the Policy to: sals should conserve these heritage assets in "Develonment a mannet opropriate to their significance. Proposals affecting a d heritage asset should give consideration to:
 - the character, distinctiveness and important features of the keritage asset;
 - the setting of the heritage asset and its relationship to its immediate surroundings;
 - the contribution that the heritage asset makes to the character of the area."

Business and Employment

Policy TIV5: Employment

- *
- 101 Chapter 6 of the Framework, "Building a strong, competitive ecohory," supports the expansion and growth of all types of business in ural allow, both through the conversion of existing buildings and the ovision of will designed new buildings.
- 102 Further, JCS Policy 5 ("The economy") provides a supportive plicy framework for economic growth and the diversification of the economy.
- 103 Policy TIV5 supports sensitively designed business and proposent development in the Neighbourhood Alexand in this way, it is in general conformity with the JCS and have gard to be Fram work.
- 104 The wording of the Policy Lolludes ovague reference to opportunities rather than development and a worded, it is not clear how "the potential" for home-working aight be designed in a homes. These are matters addressed by the ecommendations, elow.

105 I recommed:

Policy The change to: "New or expanded business and empro, ses will be supported where development proposals we taken account of the Tivetshall Design Guidance and Codes and Jemonstrated respect for the character of the rural area, residential amenity and highway safety.

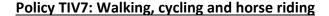
New dwellings should provide for high-speed digital connectivity. Development providing space for home-working, including home offices, will be supported where it has been demonstrated to respect residential amenity and local character."

Policy TIV6: Potential employment sites

- 106 Policy TIV5 supports appropriate economic growth in the Neighbourhood Area, having regard to national policy and in general conformity with adopted strategic District-wide policy.
- 107 To some extent, Policy TIV6 reiterates TIV5 it supports well-dested business development – and there is no need for the Neighborhood to repeat Policies.
- 108 However, the Qualifying Body has pointed out that it is not mighlight the potential for improvements to the old waste site, off the 140, referred to in Policy TIV6 and identified on Figure 19. In this reason, I note that the Neighbourhood Plan does not allocate site for development.
- 109 Having regard to the above, I recommend:
 - Policy TIV6, delete working and relace with. "The redevelopment of the d wastesite of A140 (identified in Figure 19) for business or ployment use will be supported."



Access





- 110 Paragraph 100 of the Framework states that:
 - "Planning policies and decisions should protect and enhant public right of way and access, including taking opportunities to provide better cilities for users..."
- 111 In general terms, Policy TIV7 supports the protection and enhancement of the Tivetshalls Neighbourhood Area's public rights of way network and in this way, it has regard to the Framework.
- However, as set out, the Policy included vague reference for all development to contribute to for path expendence." where appropriate." No indication is provided of then it right be not opriate for contributions to be made, who will determine the and on what basis.
- 113 Further, this part come Folicy do anotherve regard to Paragraph 57 of the Framework, which requires planning poligations to be necessary, directly related to development and fairly and reasonably related in scale and kind to development. In the absence of any detail in this regard, I cannot conclude that he requirements relating to this part of the Policy are deliverable.
- In a sine or vein, the Policy goes on to require all new development to enhance polic rights of way and sets out requirements without any evice of deliverability. No mechanism is identified in respect of how the Policy requirements might be delivered or even whether they can be elivered and consequently, the requirements simply appear as a "wish-t."
- Taking this into account, I recommend below that improvements to the Tivetshalls public right of way network form a Community Action project. In this way, the Parish Council can seek to progress the aspirations outlined in the Policy.

- 116 In respect of the final sentence of the Policy, I note that public rights of way are protected by law. Statute exists (and is not controlled by the Neighbourhood Plan) to provide for diversions where necessary.
- 117 Taking all of the above into account, I recommend:
 - Policy TIV7, delete wording and replace with: "The provisi new and/or the enhancement of existing footpaths, cycle ays and bridleways will be supported."
 - Page 72, table of Community action projects, ง: "Enh ce the parish's public rights of way network"



Policy TIV8: Traffic and road safety

118 National policy states that:



"Development should only be prevented or refused on highway grounds, there would be an unacceptable impact on highway safety, or the reduction cumulative impacts on the road network would be severe."

(Paragraph 111, the Framework)

- 119 The Framework goes on to require development to croppe places that are safe, secure and attractive.
- 120 Policy TIV8 seeks to address road safety matters, albeit it suggests in approach that moves away from preventing any macceptable impact on highway safety and towards the imposition of measures aims a solely at identifying and reducing the impacts of increased transcenderation. As worded, Policy TIV8 could potentially as we development to come forward that resulted in increased harms o highway safety.

121 I recommend:

Policy TIV8 delete text a tremace with: "All development proposal must ensure that tey do not result in any unacceptable impact o highway say ty."



Policy TIV9: Parking

122 Subject to recommendations re: drafting and being mindful that not all planning applications involve parking, I note that Policy TIV9 seeks to improve the quality of parking, having regard to Paragraph 108 of the Framework and in this way, it meets the basic conditions. I note the Norfolk County Council's Parking Standards do not form part of the Neighbourhood Plan, but that development must in any case ake the into account.



123 I recommend:

Policy TIV9, change to: "Development roposals for on parking will not be supported. New deverpment should provide off-road parking through parking bays, dross or garges (large enough for modern cars), and incorporate electrical charging points.

Spaces for visitors and parking or many vring space for service vehicles should be signed nto new developments.

reproposals saying ave regard to the Tivetshall **Developm** Design G dance and Codes.



Policy TIV10: Landscape setting and views of community importance

124 Policy TIV10 seeks to ensure that development respects the Neighbourhood Area's important landscapes and views and in this way, it has regard to Paragraph 130 of the Framework, which requires planning policies to ensure that development is:



- 125 However, as worded, the Policy's first sentence is unclear. A requirement to position development appropriately, having regard to be a dal impact of character is a vague and confusing requirement, open to lide interpretation.
- 126 The Policy and its supporting text provide clear and letailed aformation relating to important views. However, the phrase "un contable adverse impact" is open to wide and subjective terpretation.
- 127 Further to this, planning for a stainable development requires a balanced approach to decision-make, allowing for any narm arising to be considered against any benefit as worder, Policy TIV10 adopts a binary approach in relation to narm and this roces an obstacle in the way of the Neighbourhood can contributing to the achievement of sustainable development.
- 128 In the interes of clan, asking all of the above into account, I recommend:
 - licy TIV10, delete the first sentence and replace with:

 "Development proposals must respect their landscape setting including any identified important public views within which they are located, or which they affect."
 - Policy TIV10, change the final paragraph to: "Development proposals within or affecting an important view must demonstrate how they have taken account of the view concerned."

Policy TIV11: Natural Assets

129 The Framework requires planning policies to contribute to and enhance the natural environment by



- "...minimising impacts on and providing net gains for biodiversity. (Paragraph 174, the Framework)
- 130 JCS Policy 1 ("Addressing climate change and protecting e assets") states that:
 - "The environmental assets of the area will be protected, mu tained restored and enhanced..."
- 131 Policy TIV11 identifies important environmental as ts and biodiversity gains. It has regard to national policy and eneral conformity with the JCS.
- 132 However, the phrases "All genues" and "when sossible" are vague and imprecise and this is a mater addressed in the recommendations below. eference the Environment Bill, which The Policy also includes a vag appears confusing amout furth detred information.

133 I recommend:

- second sentence to: "The conservation and/or endancement of the landscape and biodiversity value of ill be supported."
- Pow TIV11, delete: "(in line with the Environment Bill)"
- Poncy TIV11, change last sentence to: "Development proposals should have regard to the Tivetshall Design Guidance and Codes"

Policy TIV12: Local Green Space

134 Local communities can identify areas of green space of particular importance to them for special protection. Paragraph 101 of the Framework states that:



"The designation of land as a Local Green Space through local and neighbourhood plans allows communities to identify and project great areas of particular importance to them."

- Paragraph 103, of the Framework requires policies for the managing of development within a Local Green Space to be consistent with those of Green Belts. A Local Green Space designation therefore provide protection that is comparable to that for Green and land. Consequently, Local Green Space comprises a restrictive and significant policy designation.
- 136 Given the importance of the dougnation, scal Green Space boundaries should be clearly identifiable. Whilst Pigure 2 in acates the general location of areas of Local Coren Space, it is not possible to clearly determine the precise boundaries of each area. This is a matter addressed in the recommendations below.
- 137 The Local Green bace tests see but in the Framework are that the green space is increasingly close proximity to the community it serves; that it is demonstrably special control and community and holds a particular local significance, for sample because of its beauty, historic significance, recruitorial studing as a playing field), tranquillity or richness of its wildow; and that it is local in character and is not an extensive tract of land.
- 13. With one exception, the Neighbourhood Plan provides clear and detailed vidence to demonstrate why the areas of Local Green Space identified are monstrably special and meet the national policy tests set out in the Framework.
- Both Norfolk County Council and South Norfolk Council expressed concerns in respect of the proposed designation of the School playing field and adjacent land as Local Green Space. In response, the Qualifying Body has confirmed that it wishes to remove the School playing field designation but has also suggested that the adjacent land could still be designated.

- 140 However, the School playing field and adjacent land emerged through the plan-making and consultation process as a single site. Consequently, the adjacent land would comprise a new and different site to that considered by the community. Given this, it would be inappropriate to simply designate the adjacent land as a new area of Local Green Space that has not been fully consulted upon.
- 141 Consequently, I recommend the deletion of Site 9, in full, in the recommendations below.
- 142 National policy is explicit in respect of requiring policies or many development within a Local Green Space to be consistent nose for Green Belts.
- 143 The wording of Policy TIV12 is inconsistent with ational Green Belt policy, as set out in Chapter 13 of the Framework, "Protecting Green Belt land," which does not require development that is not inapper ate to the Green Belt to demonstrate exceptional circuit tances, and this is a matter addressed in the recommendations below

144 Trecommend:

- ntere: "...(Figure 26 and related Policy TIV1 , add to first plans)"
- Polar TIVE change left sentence to: "The management of develoment. reas of Local Green Space will be consistent with that ar development within Green Belts as set out in nauw
- Delese Site 9 "School playing field and adjacent land" from the list Local Green Space designations and from Figure 26 and from Appendix C
- Add plans below Figure 26 showing the precise boundaries of each designated area of Local Green Space. These can be taken from the plans provided in Appendix C

Policy TIV13: Dark Skies

145 Policy TIV13 seeks to protect the Neighbourhood Area's dark skies, having regard to Paragaph 174 of the Framework, which requires planning policies to recognise:

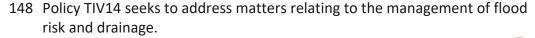


- "...the intrinsic character and beauty of the countryside..."
- 146 As set out, much of the Policy is focused on controlling lighting. I note to most forms of lighting do not require planning permission.
- 147 Taking the above into account, I recommend:
 - Policy TIV13, change to: "Development, oposals must take account of the area's dark skies. New stress lighting hould not be located at the edge of the settlement. In new persopments, lighting necessary for security a safety should be designed to minimise the impact or tark skies by, for example, minimal light spillage, use of down ighting and residing hours of lighting.

Proposals including provinent lial and visible from the surrounding randscape we not be supported, unless it can be demonstrated that such lighting is required in the interests of safety are security. Proposals including lighting likely to cause distributions or risk to a lidlife should seek to mitigate such distributions of our lighting likely to cause distributions.



Policy TIV14 Surface water drainage





- 149 In this respect, the Policy has regard to Chapter 14 of the Framewo "Meeting the challenge of climate change, flooding and coastal ch which, amongst other things, seeks to ensure that development add flooding and flood risk.
- 150 Whilst I note that, to some considerable degree, the Policy of aps with existing South Norfolk Development Management Policies String to South risk and drainage, it is clear that flooding is a rigior local issue Policy identifies specific locations in the Neighbarhood Area. In this way, I am satisfied that Policy TIV14 does not simply connice unpressary duplication.
- 151 South Norfolk Council has recommended addition of a sentence in the interest of providing clarity of I recommend clusion below.
- 152 Water pollution controls lie of the See of the Neighbourhood Plan and the recommendations below the count of this.
- 153 As set out, the Pricy includes confusing reference to surface water drainage 'eas.' e Qualify Body has provided further clarification in ccount of this in the recommendations this regard an have bel

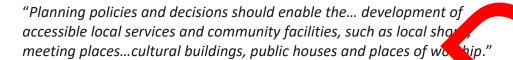
154 I recon end:

Policy IV14, add new sentence at the beginning of the Policy and change Policy to: "Development proposals within the immediate locality of the areas identified below as having surface water drainage issues, should take account of all relevant evidence of flooding. Development must not cause or contribute to new flooding or drainage issues and should mitigate its own flooding and drainage impacts.

There are...Station Road."

Policy TIV15: Community infrastructure

155 Paragraph 84 of the Framework states that:



156 Further, Paragraph 93 of the Framework goes on to require planning policies and decisions to:

"...plan positively for the provision and use of...community is dities (so n as local shops, meeting places...(and) ensure that established show facilities and services are able to develop and modernise, and are retained for the benefit of the community..."

- 157 Policy TIV15 supports improvements to visting community infrastructure and supports the development of a new verge should he Policy also seeks to prevent the loss of community facilities.
- 158 The Policy has regard to the recommended.



8. The Neighbourhood Plan: Other Matters

159 It is beyond the powers of the Neighbourhood Plan or the Qualifying Body to place a requirement on the Local Planning Authority to monitor the use of the Neighbourhood Plan.



160 I recommend:

- Page 73, Para 7.5, change to: "...stand. Tivetshalls arish Counc. will promote and monitor the use of the Neighburhood lan for planning applications."
- 161 The recommendations made in this Report withave a subsequent impact on Contents, including page and paragraph numering; and the addition of Local Green Space plans.

162 I recommend:

Update the Content page apparage numbering; and add the Local Green Space ns, tung into account the ned in the Report recommendations con



9. Referendum

163 I recommend to South Norfolk Council that, subject to the recommended modifications, the Tivetshalls Neighbourhood Plan should proceed to Referendum.



Referendum Area

- 164 I am required to consider whether the Reference Area should be extended beyond the Tivetshalls Neighbourhood
- 165 I consider the Neighbourhood Area to appropriate and there is no substantive evidence to demorphrate that his is no the case.
- 166 Consequently, I recommend that the Plan should proceed to a Referendum based on the Tivetshalls Neigh arhood 🖊 a approved in July 2020.

Nigel McGurk, August 2022 **Erimax – Land, Planning and Communities**





Section of NP	SNC NP submission comments	Examiner Response	SN Officer Immentary
5.1 Housing & Design; Para 5.1.12; 5.1.13	South Norfolk Council commented at the Reg. 14 stage and whilst the wording has been changed, this paragraph is in direct conflict with what South Norfolk Council is proposing within the Village Clusters Housing Allocations Plan (VCHAP). The current preferred site within Tivetshall is for 25 dwellings (Site: SN0319). The Council recognises that the development of the preferred site would represent a departure from the historic linear pattern of development, however for the reasons set out in its site assessment for its preferred option, it does not considered that a contained development of 25 dwellings would have a significant detrimental impact on the character and appearance of the area. The Council recognises the community preferent for smaller sites. However, if the Council is takeep to the 25 homes overall that it is a king to achieve within the cluster then it could be necessary to develop one or both its stified sites below their potential to a tity. Given the both have recognised constructs are allow capacity development may not be not it. In addition, the suitability of the 103 is like at in the site assessment to finding a solution that would not result in a unacceptable loss of frontage trees and hed, rows. The ne result is that it is far from that we its interest also get requirement if the		The examiner considered the section of introductory text alongside TIV1. Please refer this section for recommendations.

Section of NP	SNC NP submission comments	Examiner Response	SN' Commentary
	available sites are delivered in line with the aspirations set out in the Neighbourhood Plan.		
TIV1: Pattern and quantity of development	South Norfolk Council notes that amendments have been made to this policy following its comments at the Reg. 14 consultation stage. The Council welcomes the explicit reference to the plan's commitment to meeting the total allocation of housing identified in the Local Plan, including for Affordable Housing. The second paragraph of the policy sets out primary considerations for the location, design and layout of development, by reference to the Design Guidance and Codes produced to support the plan. South Norfolk Council cannot be certain that the Neighbourhood Plan has established (other than by simplistic reference to shortlisted sites and without consideration of their constraints and challenges) whether the requirements of this element of the policy cond be achieved, whilst also fulfilling the persy's commitment to meeting the Local Plan has sing requirements. In this way the Council does has see how the plan is consistent with the restrict but not limited to paragraphs 16(a. 60, 68 and 79. The Council has similar for the process with the practical effects of the preference express the smaller sites in the third paragraph. As ere it is slightly unclear how the strong progrenate for smaller sites which reflect the overal scale, pattern and character of existing development can be realised in practical terms.	Part of Policy TIV1 comprises a genery statement setting out the Qualifying Body's preferences, rather than land use planting policy requirements. Statements and aspiration are generally more suited to the supporting text to a policy at leit that, in this circumstance, the Newhorthood Plan is not allocking housing land at a there is no substantive evictace to demonstrate that the Ordering Body's pafers are in respect of the arm of decolopment and size of devictions sites, can be delivered. Given the convector unable to conclude that Policy TIV1 is converable, having regard to paragrain 16 of the Framework, which requires plans to be deliverable. Recommendation: Policy TIV1 delete all of the Policy wording and replace with: "New residential development should respect the form, character and setting of the Neighbourhood Area's established pattern of development, including the open nature and aspects, linear arrangements and style of adjacent housing (see Character Appraisal in the Design Guidance and Codes, for	The tem's er's recommended modifications address, he concerns raised in the Council's representation regarding a lack of a stantive evidence to justify the Qualifying Body's preferences for the form and scale of development. The Council's concerns regarding specific design requirements and references to windfall development have also been addressed. The proposed modification brings the policy in accord with the NPPF and provides clarity for decision makers. Officers therefore consider it appropriate to accept the examiner's response.

Section of NP	SNC NP submission comments	Examiner Response	SN' Commentary
	In respect of the element of the policy that reads 'Housing should be arranged to have open views or views of significant green space.' South Norfolk Council identified previously that it is not always going to be practicable, viable or necessary to require all new dwellings to have an open view of the countryside or a view of significant green space, as set out in this policy. Moreover, a more concentrated form of development may have benefits in terms of other elements of the Design Guidance and Codes, e.g. Section 3 that seeks the promotion of walking and cycling. It is considered that a balanced reference within the policy that refers applicants and decision makers to consider the Design Guidance and Codes, taken as a whole, would be more appropriate and reflective of wider policy consideration. In this vein, the Council is also unclear how establishing a primary consideration of designs consistent with the requirement of paragraph to pursue the three objectives of sustainable development in mutually supportive ways another. The Council would recomend the consistent with the requirement of paragraph to pursue the three objectives of sustainable development in mutually supportive ways another. The Council would recomend the consistent with the proposal of the desirability of maint lining of the planning applications, significant with should regiven to the desirability of maint lining of the phant of grown, character Codes there other use consistent with the peting the overall need for development including the bed for new home s and afficulable housing. In order tensure it is coar how a decision maker to lid real to development proposals, the coal also to the other of the coarse.	5.1.14 delete last sentence which reads a though it is a Policy, which it is not	

Section of NP	SNC NP submission comments	Examiner Response	SM r Commentary
	Neighbourhood Plan to clarify how it defines "small scale" in a manner that would allow for the needs for housing to be met. In its current form it appears, that small scale is defined by reference to the Character Appraisal and Design Guidance and Codes. Whilst, in principle, establishing a scale of development can be left to the decision maker by reference to a set of considerations, in this instance it is unclear how the policy as worded allows for development needs to be met. The Council previously enquired how the final paragraph of the policy interacts with GNLP Policy 7.5. In particular, is it the intention of the Neighbourhood Plan to enable a more permissive approach in terms of number of windfall dwellings allowed? There does not appear to be any further explanation or reference to the GNLP policy with the policy or supporting text. Again, we would recommend the addition of further criteria that define when development will be acceptable log, reference to the settlement boundary). The term constraint, but this does not see to be define the initial of the policy, then the Neighbourhon Plan risks not meeting the Basical litions.		
TIV 4: Non- designated Heritage Assets	South Norfolk Council provious to mented at Reg.14 that the wording uples that an developmed a proposals (in spective of their proximity to any of the lister peritage assets) would need to demonst at enat consideration has been liven to these actors, even where there is at likely the anytherm. No changes were	With specific regard to planning applications involving non-designated heritage assets, national policy explicitly requires decision makers to make a balanced judgement, having regard to the scale of any harm or loss and the significance of the heritage asset.	The examiner has addressed the matters raised within the Council's representation. Officers therefore consider it appropriate to accept the examiner's response.

Section of NP	SNC NP submission comments	Examiner Response	SN' r Commentary
	made following this comment. The Council still feels that the wording should be amended to ensure the requirement is proportionate and that the policy is deliverable, as per the NPPF. The Council also commented previously that the Boudicca Way is not a heritage asset, but a relatively modern path. However, this is still listed as a Non-designated Heritage Asset. A heritage asset is defined in the NPPF as "A building, monument, site, place, area or landscape identified as having a degree of significance meriting consideration in planning decisions, because of its heritage interest." The Council suggests that in order to be a heritage asset it does need to have some heritage value/age. Having only been created in 2000 the Council would not classify the trail as part of the county' "heritage". The PPG states "Non-designated heritage assets are buildings, monuments, sit, places, areas or landscapes identified by planmaking bodies as having a degree of heritage significance meriting consideration" and the "it is important that the decisions to the tify them non-designated heritage assets a based sound evidence." The Council there we considers that this specific listing that in accordable the NPPF or relevant PPG of finition and the "fore does not meet the Basic and one is and the "fore does not meet the Basic and one is and the "fore does not meet the Basic and one is and the "fore does not meet the Basic and one is and the "fore does not meet the Basic and one is and the "fore does not meet the Basic and one is and the "fore does not meet the Basic and one is and the "fore does not meet the Basic and one is and the "fore does not meet the Basic and one is and the "fore does not meet the Basic and one is and the property of the prop	Consequently, Policy TIV4's requirement for development proposals to simply avoid be on to non-designated heritage assets does not have regard to national policy and the is addressed in the recommendations allow. As pointed out by South Norfolk Council, Boudicca Way is a public who of way. It traverses a variety of footparts, bridleways lanes and roads and is not a not design ted heritage asset. Recommendation: Policy IV4, delette Bourts of Way from the list of the bodies as ted assets. Volicy IV4, chart a the second part of the Policy to: "Development proposals should conserve these host age assets in a manner appropriate to their significance. Proposals affecting a nongrated heritage asset should give consideration to: - the character, distinctiveness and important features of the heritage asset; - the setting of the heritage asset and its relationship to its immediate surroundings; - the contribution that the heritage asset makes to the character of the area."	
TIV5: Employment	South No rolk Council commented at Reg.14 with regards a proposals for some working / incorport on of home a fice space (final selecte) a whether this purely relates to	The wording of the Policy includes a vague reference to opportunities rather than development and as worded, it is not clear how "the potential" for home-working might	The examiner has addressed the concerns raised in the Council's representation with the proposed modification providing greater clarity for decision makers.

Section of NP	SNC NP submission comments	Examiner Response	SM Commentary
	enabling home-office working, or whether it also incorporates live-work style development, which might require a building extension or out-building relating to a particular type of employment. This has not been clarified and the Council feels this clarity would help to bring the policy in line with the requirements of the NPPF para. 16(d).	be designed into homes. These are matters addressed by the recommendations below Recommendation: Policy TIV5, change to: "New or expended business and employment uses will be supported where development proposals we taken account of the Tive shall Design Guidance and Codes and deconstrated respect for the character of the ural area, residential amounty and highway sure. New dwo longs show provide or high-speed digitationnectivity. Development providing space for home-working, including home offices without supported where it has been amonst used to respect residential amenity and local character."	On this basis, afficers consider it appropriate accept the kaminer's response.
TIV6: Potential employment sites	As the Council has stated previously, it is felt that the sentiment of TIV6 is already adequately covered in TIV5. TIV 6 is therefore duplicating TIV meaning there is no need to include this pole NPPF para. 16 (f) states that place a lieies should serve a clear purpose and socid unnecessary duplication of policies.	To som extent, Policy TIV6 reiterates TIV5 – it support well-designed business development and here is no need for the Neighbourhood Plan to repeat Policies. However, the Qualifying Body has pointed out that it is keen to highlight the potential for improvements to the old waste site, off the A140, referred to in Policy TIV6 and identified on Figure 19. In this respect, I note that the Neighbourhood Plan does not allocate the site for development.	The examiner has acknowledged the concerns raised in the Council's representation regarding duplication and has recommended a modification that addresses this point. The modification removes any duplication with TIV5 and instead allows TIV6 to purely focus on the redevelopment of a specific site for employment use. Officers therefore consider it appropriate to accept the examiner's response.

Section of NP	SNC NP submission comments	Examiner Response	SN r Commentary
		Recommendation: Policy TIV6, delete wording and replace with: "The redevelopment of the old waste the off the A140 identified in Figure 19 for a siness of employment use will be supported.	
TIV7: Walking and cycling and horse riding	The Council notes that the wording of the second paragraph of this policy has been amended to address concerns that it previously read more as a list of projects than as a list of potential considerations for new development. However, it is felt that (in a similar fashion to paragraph one of the policy) the words 'Where appropriate,' should be added to the start of the second paragraph, to ensure that these requirements are proportionate.	The Policy includes a vague reference to all development to contribute to footpath enhancement "where app variate." No indication is provided of when timight be appropriate for contributions to a mare, who will determine to and on what bas. Further this part of the Police Loes not have regreat to Paracaph 57 care Framework, whice requires planning obligations to be necessare directly trated to development and fairly and reconably related in scale and kind to development. In the absence of any detail in his regard, I cannot conclude that the requirements relating to this part of the Policy are chaverable. In a similar vein, the Policy goes on to require all new development to enhance public rights of way and sets out requirements without any evidence of deliverability. No mechanism is identified in respect of how the Policy requirements might be delivered — or even whether they can be delivered — and consequently, the requirements simply appear as a "wishlist."	although going further than that suggested by the Council, does addresses the concern raised in relation to the deliverability of the proposed requirements in paragraph two of the policy. Officers therefore consider it appropriate to accept the examiner's response.

Section of NP	SNC NP submission comments	Examiner Response	SN' Commentary
		Taking this into account, I recommend below that improvements to the Tivetshalls publicinght of way network form a Communit Action project. In this way, the Parin Council can seek to progress the aspirations butling in the Policy. Recommendation: Policy TIV7, delete wording and replace with: "The provision of new and/or the enhancement dexisting footpaths a cle-ways and bridleways which supported."	
		Page 2, table of Community action projects, add (Enhant the parish's public rights of way network)	
TIV10: Landscape setting and views of community importance	South Norfolk Council previously stated at Reg that many of the photos illustrate views that I we seen the loss of hedgerows and trees, and so could be argued that adding such features (as expressed elsewhere within this chapter), build not conserve the view, indeed could block it. his would mean there is potential to the whole said elsewhere in the Neighbourhood Plan. We would suggest that a statement is add, explaining that whilst his see Mnew vegetation is encouraged, it should no interval a lantified views.	As worded, the Princy's first sentence is unclear. A requirement to position development appropriately, having regard to the visit impact of character is a vague and confirming requirement, open to wide interpretation. The Policy and its supporting text provide clear and detailed information relating to important views. However, the phrase "unacceptable adverse impact" is open to wide and subjective interpretation.	Whilst the examiner's recommended modifications do not explicitly address the concern raised in the Council's representation, officers consider that the modifications will offer greater clarity for decision makers with regard to respecting the identified views. Officers therefore consider it appropriate to accept the examiner's response.
		Further to this, planning for sustainable development requires a balanced approach to decision-making, allowing for any harm arising to be considered against any benefits. As	

Section of NP	SNC NP submission comments	Examiner Response	SM r Commentary
		worded, Policy TIV10 adopts a binary approach in relation to harm and this place an obstacle in the way of the Neighbour food Plan contributing to the achievement of sustainable development.	
		Recommendation: Policy TIV10, delete the Next sentence and replace with: "Development proposals must expect their landscape settler including any identiced important public news within which they are located at which the affect." Policy TIV10 change the final paragraph to: "Development proposals within or affecting an apportant niew many demonstrate how they have taken a sount of the view concerned."	
TIV12: Local Green Space	With reference to Site 9, and despite the inclusion of the final paragraph in the policy, the founch would raise again that school playing field are not considered to be suitable for listing as proposed Local Green Space. The site's into a considered to be suitable for listing as proposed Local Green Space. The site's into a considered the inconsistent with the NPPF and the related requirements of section 8(2)(a) of So., dule 4B of the Town & Country Proposed Act 1990. As stated previously, in as reposed Daril 2020 into the proposed Taverloop deighbourhood Plan (adopted May 2021), the independent examiner appointed made the following comments regarding school playing fields that were proposed as Local upen Spaces:	Given to importance of the designation, Local Green Face boundaries should be clearly ident able. Whilst Figure 26 indicates the general location of areas of Local Green Space, it is not possible to clearly determine the precise boundaries of each area. This is a matter addressed in the recommendations below. With one exception, the Neighbourhood Plan provides clear and detailed evidence to demonstrate why the areas of Local Green Space identified are demonstrably special and meet the national policy tests set out in the Framework.	The examiner has addressed the concerns raised in the Council's representation, with the proposed modifications necessary in order for the policy to be in accord with the NPPF. Officers therefore consider it appropriate to accept the examiner's response.

Section of NP	SNC NP submission comments	Examiner Response	SN' Commentary
	'() Site Nos. 14, 26, 30 and 32 are all school playing fields (). Paragraph 94 (now Para. 95) of the NPPF states that local planning authorities should give great weight to the need to create, expand or alter schools through the preparation of plans, and the designation of the respective playing fields as Local Green Spaces could place limitations on the possible future expansion of the schools concerned (). I therefore recommend modification PM7(a) to delete (these) proposed Local Green Spaces () from the Policy and accompanying material in the draft Plan.' For the same reasons, we would recommend that this site is removed from the list.	Both Norfolk County Council and South Norfolk Council expressed concerns in a spect of the proposed designation of the chool playing field and adjacent land as Lend Green Space. In response, the Qualifying Boo, as confirmed that it wishes to remove the School playing field designation at has also suggested that the adjacent and could still be designated. However, the School playing field and adjacent land emorged through the plan making and construction process as as single site. Configuent's the adjacent land would complete new and offerent site to that ansiders by the admunity. Given this, it would be interespirate to simply designate the adjuent land as a new area of Local Green Space that has not been fully consulted upon. Internation: Policy TIV12, and to first sentence: "(Figure 26 and related plans)" Policy TIV2, change last sentence to: "The management of development within areas of Local Green Space will be consistent with that for development within Green Belts as set out in national policy." Delete Site 9 "School playing field and adjacent land" from the list of Local Green	

Section of NP	SNC NP submission comments	Examiner Response	SN' r Commentary
		Space designations and from Figure 26 and from Appendix C • Add plans below Figure 26 showing the precise boundaries of each designal Large Local Green Space. These can be taken and the plans provided in Appendix C.	
TIV14: Surface water drainage	At Reg 14. the Council made comments regarding the enhancement of this policy. Whilst the policy content has been swapped around, in line with the Council's previous suggestion, it is still felt that a statement should be added to the first part of the policy, explaining that such measures should take account of all relevant evidence of flooding. It would also be useful to have some clarity within supporting text over how the main policy text adds to existing South Norfolk Development Management Policies and is therefore in conformity with NPPF Para 16(f), which states that when plan making, a policy should serving clear purpose, avoiding unnecessary duplication of policies that apply to a particular area.	Whilst I note that, to some onsiderable degree, the Policy overlaps we existing fouth Norfolk Development Management Process relating to flood lisk and drainage, and clear that flooding is a near local issue and the Policy centifies special locations in the Neir bourhood Area. In a way, I am satisfied the Policy TIV14 does not simply comprise innecessary duplication. South Norfolk bouncil has recommended the addition of a sentence in the interest of providing clarity and I recommend its inclusion held. As set out, the Policy includes a confusing reference to surface water drainage "areas." The Qualifying Body has provided further clarification in this regard and I have taken account of this in the recommendations below. Recommendation: Policy TIV14, add new sentence at the beginning of the Policy and change Policy to: "Development proposals within the	The examiner has directly addressed the Council's concern in respect of development proposals taking account of all relevant evidence of flooding. The examiner has also given consideration to the Council's comment regarding duplication of policies, and has concluded that, on balance, the policy does not comprise unnecessary duplication. Although elements of this policy overlap with South Norfolk's Development Management Policies, it should not create issues in determining relevant applications. Officers therefore consider it appropriate to accept the examiner's response.

Section of NP SNC	C NP submission comments	Examiner Response	SN r Commentary
		immediate locality of the areas identified below as having surface water drainage is less, should take account of all relevant evidence of flooding. Development must not care or contribute to new flooding or drain re issuand should mitigate its own flooding and drainage impacts. There areStation Road."	



South Norfolk Council

Tivetshalls Neighbourhood Plan - Decision Statement



1. Summary

Following an independent examination, South Norfolk Council has received the examiner's report relating to the Tivetshalls Neighbourhood Plan. The report makes a number of reconcendations for making modifications to policies within the Neighbourhood Plan. South Norfolk Council as made a decision to approve each of the examiner's recommendations and to allow the Neighbourhood Plan to proceed to a referendum within the neighbourhood area.

2. Background

Following the submission of the Tivetshalls Neighbourhood Plant South Norfolk Cancil in February 2022, the Neighbourhood Plan was published in accordance with Figuration 16 of the Neighbourhood Planning (General) Regulations 2012 and representations invited. The publication period took place between 29th April and 15th June 2022.

The local planning authority, with the approval of Trethsalis prish Courcil, subsequently appointed an independent examiner, Mr Nigel McGurk, to conduct an examination of the submitted Neighbourhood Plan and conclude as to whether it means the Bally Conditions (as defined by Schedule 4B of the Town and Country Plannin Act 1990) and consequently whether the Plan should proceed to referendum.

The examiner's report concludes that, subject to make certain recommended modifications, the Neighbourhood Plan meets the back conditions or neighbourhood planning and should proceed to a Neighbourhood Planning reference within the copted neighbourhood area.

3. Decision

Having considered each of the reconnected to the reasons for them, South Norfolk Council has recided to approve each of the examiner's recommended modifications. This is in account se with section 12 of Schedule 4B to the Town and Country Planning Act 1990. The Council consideration decision will ensure that the Neighbourhood Plan meets the basic conditions.

The following table sets out the examiner's recommended modifications, the Council's consideration those recommendations, and the Council's decision in relation to each recommendation.



Strict to the podifications approved by South Norfolk Council, as set out in the table below, the Council is satisfied that the Neighbourhood Plan should proceed to a referendum within the neighbourhood area, in accordance with part 12(4) of Schedule 4B of the Town & Country Planning Act 1990.

Section	Examiner's recommendation	Council consideration recommendation	Council decision
Various	 Page 3, Para 1.1, change line 5 to: "'made,' it will form part of the development plan and South Norfolk" Page 4, Para 1.5, line 4, change to: "document, as part of the development plan for the Neighbourhood Area (which will also include adopted Local Plan documents). The Neighbourhood Plan provides" Page 4, delete Para 1.6, which has been overtaken by events Page 5, delete Paras 1.8 and 1.9, which have been overtaken by events Page 6, change annotation under Figure 2 to: "	The Council acress with the list of corrections for clarity in the introductor section of the plan.	Accept examiner's recommended modifications.

Section	Examiner's recommendation	Council consideration of recommendation	Council decision
TIV1: Pattern and quantity of development	 Policy TIV1 delete all of the Policy wording and replace with: "New residential development should respect the form, character and setting of the Neighbourhood Area's established pattern of development, including the open nature and aspects, linear arrangements and style of adjacent housing (see Character Appraisal in the Design Guidance and Codes, for guidance)." 5.1.14 delete last sentence which reads as though it is a Policy, which it is not 	The Council agrees of this modification as it will be gethe policy in line with the NPR and improve the carity of the policy for developers and secision-makers.	ccept examiner's commended modification.
TIV2: Housing size, type and tenure	 Policy TIV2, change first sentence to: "Major residential development proposals should provide for a housing mix (size type and tenure) that meets housing needs, with a view enabling a mixed community." Policy TIV2, change second sentence to: "Assument major residential development proposals should provide a balanced mix of housing sizes, with a similar Policy TIV2, change third sentence to: In determining the housing mix, major residential development proposals hould demonstrate how regard has been add to be provision of the following: (FIVE BULLET POINTS HERE) Policy TIV2, change last second sentence to: In determining the housing mix, major residential development proposals hould demonstrate how regard has been add to be provision of the following: (FIVE BULLET POINTS HERE) 	The Council offees with this modification as it will help to improve the clarity and deliver ability of the policy anding housing mix on residential development.	Accept examiner's recommended modification.

Section	Examiner's recommendation	Council consideration of recommendation	Council decision
TIV3: Design guideline and codes	 Policy TIV3, delete the first sentence and change the second paragraph to create a new opening sentence, presented as a paragraph: "All new development in the Neighbourhood Area must demonstrate high quality design, reinforce local character and respect the pattern of development, the rural character and the appearance of the Tivetshalls." Delete the last two sentences and change the rest of the Policy to create the following two new sentences, separated into two paragraphs: "To achieve this, development should demonstrate how it has taken account of the Tivetshalls Design Guidance and Codes. Development which does not have regard to local contrat, or which does not respond positively to the character at aesthetic qualities of the Tivetshalls will not be supported." 	The Council agrees with the recommendation to provide clarity to the policy with reprence to the design guide, ensuring the the policy reets the requirement of the NPPF	ccept examiner's commended modification.

Section	Examiner's recommendation	Council consideration of recommendation	Council decision
TIV4: Non- designated Heritage Assets	 Policy TIV4, delete Boudicca Way from the list of non designated assets Policy TIV4, change the second part of the Policy to: "Development proposals should conserve these heritage assets in a manner appropriate to their significance. Proposals affecting a non-designated heritage asset should give consideration to: the character, distinctiveness and important features of the heritage asset; the setting of the heritage asset and its relationship to its immediate surroundings; the contribution that the heritage asset makes to the character of the area." 	The Council agrees of the policy in order that it has regard to the NPPF.	ccept examiner's commended modification.
TIV5: Employment	Policy TIV5, change to: "New or expanded to these and employment uses will be supported where development purposals have taken account of the Tivetshall Design Guidance and Godes and demonstrated respect for the character of the rura barea, residential amenity and highway satisty. New dwellings should provide for high-streed digital connectivity. Development providing space are working, including home offices, will be supported when it has been demonstrated to respect residential amenity and the all character."	The Council agrees with the examiner's recommended modification to add clarity in respect of home-working within the policy.	Accept examiner's recommended modification.

Section	Examiner's recommendation	Council consideration of recommendation	Council decision
TIV6: Potential employment sites	Policy TIV6, delete wording and replace with: "The redevelopment of the old waste site off the A140 (identified in Figure 19) for business or employment use will be supported."	The Council agrees of this modification as it will have to improve the classy of the plicy for developers and decision makers are reduced uplication.	ccept examiner's commended modification.
TIV7: Walking, cycling and horse riding	 Policy TIV7, delete wording and replace with: "The provision of new and/or the enhancement of existing footpaths, cycle-ways and bridleways will be supported." Page 72, table of Community action projects, add: "Enhance the parish's public rights of way network" 	The Council agings with his condification as it will elp to improve the clarity of the policy for developers and decision-makers and now the policy to have regard to the NPPF.	Accept examiner's recommended modification.
TIV8: Traffic and road safety	Policy TIV8, delete text and replace with: "All development proposals must ensure that they do not result in a funacce table impact on highway safety."	the council agrees with this modification as it will help to improve strengthen and improve the clarity of the policy for developers and decision-makers.	Accept examiner's recommended modification.
TIV9: Parking	Policy TIV9, change to: "Development poposals for an-street parking will not be supported. New sevelopment shows provide off-road parking through parking bays. Trives and ges (large enough for modern cars), and incorporate electric car charging points. Spaces for visitors and parking a manoeuvring space for service vehicles should be less, and into number developments.	The Council agrees with this modification as it will help to improve the clarity of the policy for developers and decisionmakers.	Accept examiner's recommended modification.
	Development proposate should have regard to the Tivetshall Design Countries and ordes."		

Section	Examiner's recommendation	Council consideration of recommendation	Council decision
TIV10: Landscape setting and views of community importance	 Policy TIV10, delete the first sentence and replace with: "Development proposals must respect their landscape setting including any identified important public views within which they are located, or which they affect." Policy TIV10, change the final paragraph to: "Development proposals within or affecting an important view must demonstrate how they have taken account of the view concerned." 	The Council agrees at the examiner's recommend modifications with help to take the policy succinct, allowing the Plan to contribute the sustainable development in a cordance with the NPPF.	ccept examiner's commended modification.
TIV11: Natural Assets	 Policy TIV11, change second sentence to: "The conservation and/or enhancement of the landscape and biodiversity value of these assets will be supported." Policy TIV11, delete: "(in line with the Environment Pol")" Policy TIV11, change last sentence to: "Development processals should have regard to the Tivetshall Design Guidance of a Codes" 	The council agrees with this modification of it will help to improve the clarity of the policy for developers and decision-makers, as required by the	Accept examiner's recommended modification.

Section	Examiner's recommendation	Council consideration of recommendation	Council decision
TIV12: Local Green Space	 Policy TIV12, add to first sentence: "(Figure 26 and related plans)" Policy TIV12, change last sentence to: "The management of development within areas of Local Green Space will be consistent with that for development within Green Belts as set out in national policy." Delete Site 9 "School playing field and adjacent land" from the list of Local Green Space designations and from Figure 26 and from Appendix C Add plans below Figure 26 showing the precise boundaries of each designated area of Local Green Space. These can be taken from the plans provided in Appendix C 	The Council agrees with the modifications proposed a order to ensure the LoS listed unet the requirement for designation as set out incre NPPF	ccept examiner's commended modification.
TIV13: Dark Skies	Policy TIV13, change to: "Development proposals have take account of the area's dark skies. New street gating shelld not?" located at the edge of the settlement. In the development lighting necessary for security or safety hould be destined to minimise the impact on dark skies by, for example, minimal light spillage, use of downlighting and restricting hours of lighting. Proposals including prominent lighting whible from the surrounding landscape will be a superfection with a interests of safety and security. Proposals including lighting likely to cause disturbance or risk."	The Council agrees with this modification as it will help to improve the clarity of the policy for developers and decisionmakers.	Accept examiner's recommended modification.

Section	Examiner's recommendation	Council consideration of recommendation	Council decision
TIV14: Surface water drainage	Policy TIV14, add new sentence at the beginning of the Policy and change Policy to: "Development proposals within the immediate locality of the areas identified below as having surface water drainage issues, should take account of all relevant evidence of flooding. Development must not cause or contribute to new flooding or drainage issues and should mitigate its own flooding and drainage impacts. There areStation Road."	The Council agrees of this modification as it will have to improve the closely of the policy for developers and decision makers are will entire that an relevant even notes taken into account.	ccept examiner's commended modification.
Other Matters	 Page 73, Para 7.5, change to: "stand. Tivetshalls Parish Council will promote and monitor the use of the Neighbourhol Plan for planning applications." Update the Contents page and paragraph number 1g; and the Local Green Space plans, taking into account recommendations contained in this Report 	The Council offees with this modifications as it will help to improve the clarity to the document.	Accept examiner's recommended modification.

4. Next Steps

This Decision Statement and the examiner's report into the Tivetshalls Neighbourhood Plan will be made available at:

- www.southnorfolkandbroadland.gov.uk/neighbourhood-plans
- Long Stratton Library The Street, Long Stratton, NR15 2XJ (Open Mon 11am-7pm, Tue & Thurs 1pm-7pm and Sat 11am-4pm)
- South Norfolk Council offices South Norfolk House, Cygnet Court, Long cratton, Norwich, NR15 2XE (normal opening times: 8:15am to 5pm Monday to Friday Slosed weekends and Bank Holidays)

N.B the offices are open for pre-booked appointments only

If you wish to make an appointment to view the documents, please council the Place Shaping Team on (01508) 533805

South Norfolk Council is satisfied that with the modifications it has approved, and etailed above, the Tivetshalls Neighbourhood Plan should proceed to a referendum within the globourhood area, in which the following question will be posed:

'Do you want South Norfolk Council to use the Neighbour good than for Tivetshall to help it decide planning applications in the neighbour good transfer and th

Further information relating to the referendum was published by South Norfolk Council in due course.



Agenda Item: 7
Cabinet
26 September 2012

DISS & DISTRICT NEIGHBOURHOOD PLAN SUPPLISSION

Report Author(s): Richard Squires

Senior Community Planning Officer

01603 430637

richard.squires@southnonkandbrodland.gov.uk

Portfolio: External Affairs of Policy; Stronger Economy

Ward(s) Affected: Diss d Roson; Bressingham & Burston; Beck Vale,

Dickleb. 1 & Scol

Purpose of the Report:

Diss Town Council, as Qualifyin, Body, has submitted the proposed Diss and District Neighbourhood Plan, along with the necessary supporting information to South Norfolk Council. The purposed this report is to agree to take the proposed Plan through to the next stages of constitation and dependent examination.

Recomme datio

pose at Cabinet agree:

- 1. That he submitted Diss & District Neighbourhood Plan meets the requirements of Paris of Schedule 4B of the Town and Country Planning Act 1990.
- 2. That the Neighbourhood Plan can therefore proceed to consultation, in accordance with Regulation 16 of the Neighbourhood Planning (General) Regulations 2012, and subsequently to an independent examination.
- 3. That the proposed South Norfolk Council response, as detailed in Appendix 2, is formally submitted as part of the Regulation 16 consultation.

1 SUMMARY

1.1 Diss Town Council submitted the proposed Diss & District Neighbourhood Plan (Appendix 1), along with necessary supporting information to both South Norfolk Council and Mid Suffolk Council in July 2022. The purpose of this report is to agree to take the proposed Plan through to the next stages of formal consultation and independent examination.

2 BACKGROUND

- 2.1 Diss Town Council, as the appropriate Qualifying Body, applied to South Torfold Council and Mid Suffolk District Council in June 2017 to designate Neighbourhood Area for the purpose of producing a Neighbourhood Plan.
- 2.2 The Neighbourhood Area covers several parishes and also crosses the county boundary into Suffolk. The parishes included with the Neighbourhood area are Diss, Roydon, Burston & Shimpling, Scole, Palgrave Stuston, and Brome & Oakley (the last three parishes being located within Mr. Suffold District). As the Qualifying Body, Diss Town Council is acting for and on belief of each of the respective parish councils.
- 2.3 Since the Neighbourhood Area was designated, wan Norfolk Council has supported the Neighbourhood Fun steering group in terms of funding and professional advice and guidance had officer. The process of producing the Plan has seen the steering group undertaken exensive consultation with residents and other stakeholder organisations, with a vew to developing and drafting Neighbourhood Plan of ectives and policies, with the help of independent consultants.
- At an early three in the rocess of Neighbourhood Plan production, the 2.4 Neighbourh d Plan and g group formally requested an indicative housing requirement figure for the DDNP Neighbourhood Area from the local planning aut This was sought because the steering group had signalled its intention to all cate for growth in the area through the Neighbourhood Plan, rather than the eing progressed via the Greater Norwich Local Plan (GNLP) and the South proof Village Clusters Housing Allocations Plan. Ultimately, the steering grow with informed that sites to provide for a minimum of 250 new homes in Diss (in a dition to carrying forward or replacing existing commitments) should be allow ted through the Neighbourhood Plan, whilst (for strategic reasons) the GNLP Juld continue to propose the allocation of the Frontier site within the town for 150 homes. In addition, the group was informed that sites for a minimum of 25 new homes should be found in each of the South Norfolk villages (i.e. Roydon, Scole, Burston), in line with the strategy of the South Norfolk Village Cluster Housing Allocations Plan.

- 2.5 As can be seen on page 33 of the proposed Neighbourhood Plan, proposed allocation sites have been put forward to deliver an expected 335 additional homes in Diss. Of these, 278 can be considered "new homes" to fulfil the minimum housing requirement for Diss. The remaining sites are existing commitments that have been carried forward. It should be noted that officers are recommending that for reasons set out in appendix 2, some modifications should be made to the proposed allocation policies. The plan will continue to meet its minimum requirements if modified in line with these recommendations.
- 2.6 Sites have also been allocated to provide a total of 25 new homes in Roydon, 25 in Burston, and 81 in Scole. It should be noted that only 50 homes in Scole are "new" allocations. 25 homes are identified on the current, up eveloped South Norfolk allocation site and 6 on an approved windfall site a rithin Mic-Suffolk, sites are allocated to deliver 12 new homes in Brome and Oakley. These allocations are supported by a comprehensive Site Options and Assessment apport, suich is one of the many supporting documents that has been submitted along its the Neighbourhood Plan.

3 CURRENT POSITION/FINDINGS

- 3.1 On submission of a Neighbourhout Plan to the proposed plan against certain criteria. This is required by paragraphs of School 4B of the Town and Country Planning Act 1990.
- 3.2 The legislation states that the local planning authority may only refuse to progress a submitted Neighbourhood Plan to be next stages if it considers that any of these specific criteria has not been meter if the Neighbourhood Plan proposal is considered a repeat proposal, as defined in paragraph 5 of the above Act.
- 3.3 The following sets our decays of the assessment against each of the prescribed criteria (bold he dings);

3.4 Is the parise, we council authorised to act?

As state above, Diss Town Council applied to South Norfolk Council and Mid Suffolk Council to designate the Neighbourhood Area in June 2017. The application confirmed that Diss Town Council is acting as the lead relevant body for undertaking the Neighbourhood Plan and that this has been agreed with the relevant parish councils and parish meeting (Stuston) included within the proposed Neighbourhood Area. This application was approved in August of that year. It is therefore considered that the Town Council is authorised to act in relation to this neighbourhood area.

3.4 Do the proposals and accompanying documents: (a) Comply with the rules for submission to the Council? Regulation 15 of the Neighbourhood Planning Regulations 2012 (as amended) states that the submitted documents should include:

- A map or statement identifying the area to which the plan relates.
- A Consultation Statement, which contains details of those consulted, how they
 were consulted, summarises the main issues and concerns raised and how
 these have been considered and, where relevant, addressed in the
 Neighbourhood Plan.
- The proposed Neighbourhood Plan.
- A Basic Conditions Statement, showing how the Plan meets the basic conditions set out in Schedule 4B of the 1990 Act.
- An SEA screening assessment and, if required as a result of the after, an SEA.

The Town Council has supplied all of the above documentation, including case of the latter bullet point) a full SEA. This was required as the reighbourhood Plan allocates sites for development within the Neighbourhood rea.

3.5 Do the proposals and accompanying document:

(b) Meet the definition of a Neighbourhood Plan.

It is considered that the proposed Diss & District Neighbourhood Plan meets the definition of a Neighbourhood Plan as set out in Section 3 c. of the Planning and Compulsory Purchase Act 2004, containing as it does) series of planning policies that seek to manage development with the reighbourhood Area.

3.6 Do the proposals and accompanying documents:

(c) Meet the scope of Notice our hand Plan provisions?

The Diss & District Neignbourhood Plantackes that it is a development plan for Diss & District, which it is until 2031. The Neighbourhood Plan does not make any provision regarding exceeded development. Excluded development is that which is either a 'county maker' (Newting to minerals), any operation relating to waste development, or development consisting wholly or partly of a national infrastruction.

- 3.7 The leighbourhood Plan only relates to the designated Neighbourhood Area and it does not speat at existing planning permission. It is therefore considered that it satisfactory makes the provisions defined in Section 38B of the Planning and Computory Purchase Act 2004.
- Has he parish/town council undertaken the correct procedures in relation to conclusion and publicity regarding the Neighbourhood Plan?

 Regulation 14 of the Neighbourhood Planning Regulations 2012 states that, before submitting the Neighbourhood Plan to the local planning authority, the Qualifying Body should publicise the Plan and consult the public and stakeholder bodies over a period of six weeks.
- 3.9 The original pre-submission (Reg. 14) consultation undertaken by the Neighbourhood Plan steering group between June and August 2021 is summarised in the Consultation Statement. This provides details of the publicity that was undertaken at this (and prior) consultation stages and the bodies that

were consulted on the draft Plan. A copy of the draft Neighbourhood Plan was received by South Norfolk Council for comments at this stage (which were duly made).

3.10 In this instance, a follow-up Reg. 14 consultation on 'Major Modifications' was subsequently carried out between March and May 2022. This was a focused consultation on proposed significant modifications to the draft Plan, following feedback received during the original Reg. 14 consultation. Details of the consultation, the responses received and how these comments have een addressed are also available within the submitted Consultation Statutent.

4 PROPOSED ACTION

- 4.1 It is proposed that, as Diss Town Council has met each of the criteria specified above, South Norfolk Council approves the submission of New Your Plan and that confirmation of this is sent to the Town Council.
- 4.2 Before progressing to the next stages, officers will require confiduation that Mid Suffolk Council has also approved the submission of the leismourhood Plan.
- Once approved, South Norfolk Count office, will arrange for the Neighbourhood Plan to be published and will invite comments from the public, stakeholder bodies and previous consultees over a unimum period coax weeks. This requirement is set out in Regulation 16 of the Neighbourhood Planning (General) Regulations 2012.
- 4.4 Officers have considered the content of Me submitted Neighbourhood Plan to identify whether there is any significant issues about which South Norfolk Council may wish to make its own representations during the Reg. 16 consultation.
- 4.5 A number of representations are being proposed by officers, most of which reiterate responses ment a South Norfolk Council during the earlier Regulation 14 consultation state. These proposed responses (set out in Appendix 2) largely related the need for Neighbourhood Plan policies to be deliverable, clear and unat bigue in accordance with paragraphs 16.b) and 16.d) of the National Planting Folicy Tamework (with which Neighbourhood Plans must be in accord).
- 4.6 The Rep 16 publication period will be followed by an independent examination which we be carried out by a (yet to be appointed) accredited Neighbourhood Planexament, in accordance with Regulation 17.
- 4.7 Solowing the examination (which is normally dealt with via written representations, but which could take the form of a public hearing, at the discretion of the examiner), the examiner will produce a report recommending whether or not the Neighbourhood Plan should proceed to a referendum (with or without certain modifications). South Norfolk Council and Mid Suffolk Council will then need to consider this report and decide whether or not to approve the examiner's recommendations.

4.8 If it is decided that the Plan should proceed to a referendum, then everyone eligible to vote within the Neighbourhood Area will be invited to vote on whether they wish to see the Neighbourhood Plan made. This is a simple 'yes/no' vote and a majority of those voting in favour of the Plan (50%+1) is required before it can be made by South Norfolk Council and Mid Suffolk Council.

5 OTHER OPTIONS

- 5.1 As set out in paragraph 3.2, the submitted Neighbourhood Plantan of the refused if it is felt that the criteria discussed above have not been met, of the Plan is a repeat proposal, as defined in legislation.
- 5.2 If the Council decides to refuse the submitted Neighbourhood can proposal on either of these grounds, then a written statement would need to be seed to the Town Council, detailing the reasons why the proposal has not been approved. However, it is considered that the above criteria have been metand there appear to be no valid reasons for refusal.
- If Cabinet considers that further evidence is needed from the Town Council before it can make a judgement as to whether the proposals address each of the criteria above, then the decision can potentially be deferred pending further information. However, it is worth noting that regulation 16 of the Neighbourhood Planning (General) Regulations 2012 states at the local planning authority must publish the submitted proposals of consultation (account as possible after receiving a plan proposal).

6 ISSUES AND RISK

- 6.1 **Resource** There are no significant resource implications in approving the submitted Plan. There will be a small amount of officer time recovered to issue potice of the decision to Diss Town Council.
- The beginning tages will demand greater officer time (preparing the plan and relate ocuments for consultation, preparing and arranging the examination).

 This will be resourced from within the Place Shaping team.
- The pare limited costs involved in undertaking the consultation, as the majority of this will be via electronic means. A copy of the Neighbourhood Plan will be made vailable in the local library and at the Town Council and both District Council offices, for inspection.
- 6.4 Following the consultation period, there will be costs to the Council associated with the examination and referendum. The average cost of an examination is currently approximately £5,000 and slightly less for a referendum. However, these averages are largely based on single parish Neighbourhood Plans and not significant joint Plans such as this. Both costs will be above average, particularly that associated with the referendum as this will require polling cards to be issued and polling

- stations established in each of the parishes within the Neighbourhood Area (although Mid Suffolk Council will clearly be required to resource the polling requirements in those parishes within its jurisdiction).
- 6.5 It is worth noting that the Council is currently able to claim £20,000 from DLUHC once the Neighbourhood Plan has been approved to proceed to a referendum, allowing some of the cost to be recouped.
- 6.6 **Legal Implications** The steps outlined in this report comply with appropriate legislation within Schedule 4B of the Town & Country Planning Act 190 and the Neighbourhood Planning (General) Regulations 2012 (as amended).
- 6.7 They also have regard to the Environmental Assessment of clans and Programmes Regulations 2004 and The Conservation of subitats and Species Regulations 2010. If successful at referendum, the Neighbourhood Plan ill become part of the statutory Development Plan and will therein be one of the main considerations in the determination of applications for plants appermission within the parish.
- 6.8 **Equality Implications** There are no significant equality diplications associated with the approval of the submitted Diss & District Neighbourhood Plan. A full Equality Assessment has been carried at in relation to the submitted plan (see Appendix 3).
- 6.9 **Environmental Impact** The New Yourhood an has been subject to a Strategic Environmental conservation SEA) and a Habitat Regulations Assessment (HRA).
- 6.10 **Crime and Disorder**—there are no significant risks associated with the matters covered in this reput.
- 6.11 **Risks** Topo significant risks associated with the matters covered in this report.
- 6.12 The crisks as ociated with the subsequent stages in the process of adopting a Neithbor and Plan; specifically that the Plan fails the examination, and also that the Plan fails to gain support during the local referendum. It is felt that these risks at relatively low, at present, and measures will be taken where possible, by either the District Council or Diss & District Neighbourhood Plan steering group, to mitigate against their occurrence.

7 CONCLUSION

7.1 As discussed above, on submission of a Neighbourhood Plan to the local planning authority, the authority must undertake an assessment of the proposed plan against certain criteria. This is required by Schedule 4B of the Town and Country Planning Act 1990.

- 7.2 As Diss Town Council has met each of the assessment criteria set out above, the next step is to accept their submission and to start preparations for the Reg.16 consultation.
- 7.3 Officers are proposing that a number of representations are submitted on behalf of South Norfolk Council, as part of this consultation.

8 RECOMMENDATIONS

- 8.1 It is proposed that Cabinet agree:
 - 1. That the submitted Diss & District Neighbourhood Plan reets the requirements of Part 6 of Schedule 4B of the Town and Country Planting Act 1990.
 - 2. That the Neighbourhood Plan can therefore proceed to conclusion in accordance with Regulation 16 of the Neighbourhood Planning (Leneral) Regulations 2012, and subsequently to an independent examination.
 - 3. That the proposed South Norfolk Coursil response, a stailed in Appendix 2, is formally submitted as part of the Regulation 16 consultation.

Appendix 1: Diss & District Noise ourhood Player submission draft

Appendix 2: Proposed South Norfolk County consultation response (Reg. 16)

Appendix 3: Diss & District eighbourt od Plan - EQIA

Background Pa

Diss & District Neigh, urhood Plan submission documents

Submission Draft June 2022



www.ddnp.info



BLANK PAGE



June 2022



BLANK PAGE

The Neighbourhood Plan itself is only one of the documents that the Steering Group submits to the Local Planning Authorities at Regulation 15 stage.

The full suite of documents is listed below.

They can all be accessed at https://ddnp.info/submission-documents

Statement of Basic Conditions
Consultation Statement
Evidence Base

TECHNICAL SUPPORT REPORTS by AECOM:

Housing Needs Assessment (HNA)

Site Options Assessment (SOA) Part 1

Site Options Assessment (SOA) Part 2

Site Options Assessment (SQA) nsolidated Report

Strategic and Environmental Assessment SEA)

Habitat Regulations as essent (HRA)

Design Code

PARISH ALLO TION & A ET MAPS:

Diss

Brome& Oaley

Bu ling

Palgra

Povdon

Sc

tuston

SSET ASSESSMENT REPORTS:

Local Green Spaces Assessment Report Key Views Assessment Report Non-Designated Heritage Assets Assessment Report



CONTENTS

<u>PRE</u>	FAC	<u> </u>	10
<u>AC</u>	(NO	WLEDGEMENTS	11
<u>1</u>	INT	RODUCTION	12
	SUN	MMARY OF KEY SETTLEMENTS	14
		DISS	14
		SOUTH NORFOLK VILLAGES Roydon, Scole and Burston & Shimpling	
		MID SUFFOLK VILLAGES Palgrave, Stuston and Brome & Oakley	18
<u>2</u>	WH	IAT IS 'NEIGHBOURHOOD PLANNING	
	2.1	OVERVIEW OF NEIGHBOURHOOD PLANNING	20
	2.2	THE PROCESS OF DEVELOPING THIS NEIGHBOURHOOD DEVELOR FINT P	√ 20
<u>3</u>	INV	OLVING THE COMMUNITY	22
<u>4</u>	VIS	ION AND AIMS	23
	4.1	THE DDNP'S VISION STATEMENT AT TEN AIM	23
		HOW THE POLICIES WILL DELIVER TO PLAY	24
	4.3	RESPONDING TO CLIMATE CHANGE	27
<u>5</u>	PO	LICY CONTEXT	28
	5.1	LOCAL PLANS	28
	5.2	THE NATIONAL PLANNING POLICY FRANCEWORK	28
<u>6</u>	DEL	LIVERING GROW	29
	6.1	INTRO	29
	6.2	DELIVER GHOOS REMENTS	32
		POLICY Scale and Location of Housing Growth	33
	6	LOCATIONS DISS (INCLUDING PART OF ROYDON PARISH)	34
		Land et a of Shelfanger Road and west of Heywood Road	35
		DP 25 derelict Victorian Infant School, the Causeway, Diss	37
		ONP3 Site of the existing Leisure Centre	38
		DNP4 Land west of Nelson Road and east of Station Road, Diss NP5 Land north of Nelson Road, Diss	38 40
	1	DDNP6 Land off Denmark Lane, Diss	40
		DDNP7 Land north of Vince's Road, Diss	41
		ALLOCATIONS IN ROYDON VILLAGE	43
		DDNP8 Land south of Roydon Primary School, Roydon	43
	6.5	ALLOCATION IN BURSTON	45
		DDNP9 Land west of Gissing Road, Burston	45
	6.6	ALLOCATIONS IN SCOLE	47
		DDNP10 Flowerdew Meadow, Scole	47
		DDNP11 Land east of Norwich Road, Scole	48
		DDNP12 Former Scole Engineering Site, Diss Road, Scole	49



	6.7	ALLOCATIONS IN BROME & OAKLEY	50
		DDNP13 Land north-west of Ivy House, Brome	51
		DDNP14 Land south of the B1118, Lower Oakley	53
	6.8	ALLOCATIONS IN PALGRAVE	54
	6.9	ALLOCATIONS IN STUSTON	55
	6.10	REGENERATION OF THE WAVENEY QUARTER, DISS	56
		POLICY 2 – Regeneration of the Waveney Quarter	56
		DDNP15 Land off Park Road, Diss	57
		DDNP16 The Feather Mills Site, Park Road, Diss	59
	6.11	EMPLOYMENT GROWTH	60
		DDNP17 Land at Sandy Lane (north of Diss Business Park), Diss	60
		Diss Business Park, Hopper Way, Diss	61
		POLICY 3 - Diss Business Park	62
	6.12	HOUSING MIX	
		POLICY 4 - Housing Mix	63
	6.13	AFFORDABLE HOUSING	65
		POLICY 5 - Affordable Housing	F
		COMMUNITY ACTION 1 - Affordable Housing Cascade	
	6.14	DESIGN	68
		POLICY 6 – Design	70
7	CD(NATH AND INEDACTORICTURE DOLLCIES	
<u>7</u>	GKC	OWTH AND INFRASTRUCTURE POLICIES	
	7.1		75
		POLICY 7 – Surface Water Management	77
		COMMUNITY ACTION 2 - Maintenance Drainage Dives	78
	7.2	GREEN INFRASTRUCTURE	79
		POLICY 8 – Green Corridors and Bit Persity Thancement	81
	7.3	TRAFFIC	83
		POLICY 9 – Road Traffic Provements	84
		COMMUNITY ACTION Willage Traffic Spee	84
	7.4	WALKING AND CYCLING I TWORK	85
		POLICY 10 – Walking all Cycling Network	87
		COMMUNITY AC W 4 - of Wall og and Cycle Routes	87
	7.5	LEISURE CENTRE	92
		POLIC Pics Leisur, entre	93
	7.6	DIGITAL	94
		POLICY 12 - padband	94
	7.7	NG OF INFRATRUCTURE	95
		POLICE Funding and Delivery of Infrastructure	95
	7.8	RE WAS OF DISCOWN CENTRE	97
		MUNITY ACTION 5 - Town Centre Action Plan	98
<u>8</u>	PRC	OTECT: N POLICY - PREVENTING COALESCENCE	100
<u> </u>			
	STRA		100
		OLICY 14 – Strategic Gap Between Diss and Roydon	100
<u>9</u>		TECTION POLICY - LOCAL GREEN SPACE	102
		POLICY 15 – Local Green Space	103
		Brome & Oakley LGSs	104
		Burston & Shimpling LGSs	105
		Diss LGSs	106
		Palgrave LGSs	107
		Roydon LGSs	108

Stuston LGS 10 PROTECTION POLICY - KEY VIEWS POLICY 16 - Protection of Key Views Brome & Oakley KVs Burston & Shimpling KVs Diss KVs Palgrave KVs Roydon KVs Scole KVs Stuston KVs 11 PROTECTION POLICY - HISTORIC ENVIRONMENT COMMUNITY ACTION 6 - Diss Heritage Triangle Non-Designated Heritage Assets POLICY 17 - Non-Designated Heritage Assets Diss NDHAs Roydon NDHAs Burston NDHA Palgrave NDHA Scole NDHAs Stuston NDHA Scole NDHAs Stuston NDHA APPENDIX A - Ecological Network Basemap APPENDIX B - Local Green Space Policy Wordin APPENDIX C - Glossary of Abbreviations	110 111 112 113 114	
POLICY 16 - Protection of Key Views Brome & Oakley KVs Burston & Shimpling KVs Diss KVs Palgrave KVs Roydon KVs Scole KVs Stuston KVs 11 PROTECTION POLICY - HISTORIC ENVIRONMENT COMMUNITY ACTION 6 - Diss Heritage Triangle Non-Designated Heritage Assets POLICY 17 - Non-Designated Heritage Assets Diss NDHAs Roydon NDHAs Burston NDHA Palgrave NDHA Scole NDHAs Stuston NDHA APPENDIX A - Ecological Network Basemap APPENDIX B - Local Green Space Policy Wording	112 113	PROTECTION POLICY - KEY VIEWS
Brome & Oakley KVs Burston & Shimpling KVs Diss KVs Palgrave KVs Roydon KVs Scole KVs Stuston KVs 11 PROTECTION POLICY - HISTORIC ENVIRONMENT COMMUNITY ACTION 6 - Diss Heritage Triangle Non-Designated Heritage Assets POLICY 17 - Non-Designated Heritage Assets Diss NDHAs Roydon NDHAs Burston NDHA Palgrave NDHA Scole NDHAs Stuston NDHA Scole NDHAs Stuston NDHA APPENDIX A - Ecological Network Basemap APPENDIX B - Local Green Space Policy Wording	113	
Burston & Shimpling KVs Diss KVs Palgrave KVs Roydon KVs Scole KVs Stuston KVs 11 PROTECTION POLICY - HISTORIC ENVIRONMENT COMMUNITY ACTION 6 - Diss Heritage Triangle Non-Designated Heritage Assets POLICY 17 - Non-Designated Heritage Assets Diss NDHAs Roydon NDHAs Burston NDHA Palgrave NDHA Scole NDHAs Stuston NDHA Scole NDHAs Stuston NDHA APPENDIX A – Ecological Network Basemap APPENDIX B - Local Green Space Policy Wording		POLICY 16 - Protection of Key Views
Diss KVs Palgrave KVs Roydon KVs Scole KVs Stuston KVs 11 PROTECTION POLICY - HISTORIC ENVIRONMENT COMMUNITY ACTION 6 - Diss Heritage Triangle Non-Designated Heritage Assets POLICY 17 - Non-Designated Heritage Assets Diss NDHAs Roydon NDHAs Burston NDHA Palgrave NDHA Scole NDHAs Stuston NDHA Scole NDHAs Stuston NDHA APPENDIX A – Ecological Network Basemap APPENDIX B - Local Green Space Policy Wordin	114	Brome & Oakley KVs
Palgrave KVs Roydon KVs Scole KVs Stuston KVs 11 PROTECTION POLICY - HISTORIC ENVIRONMENT COMMUNITY ACTION 6 - Diss Heritage Triangle Non-Designated Heritage Assets POLICY 17 - Non-Designated Heritage Assets Diss NDHAs Roydon NDHAs Burston NDHA Palgrave NDHA Scole NDHAs Stuston NDHA APPENDIX A – Ecological Network Basemap APPENDIX B - Local Green Space Policy Wording		Burston & Shimpling KVs
Roydon KVs Scole KVs Stuston KVs 11 PROTECTION POLICY - HISTORIC ENVIRONMENT COMMUNITY ACTION 6 - Diss Heritage Triangle Non-Designated Heritage Assets POLICY 17 - Non-Designated Heritage Assets Diss NDHAs Roydon NDHAs Burston NDHA Palgrave NDHA Scole NDHAs Stuston NDHA APPENDIX A - Ecological Network Basemap APPENDIX B - Local Green Space Policy Wordin	115	Diss KVs
Scole KVs Stuston KVs 11 PROTECTION POLICY - HISTORIC ENVIRONMENT COMMUNITY ACTION 6 - Diss Heritage Triangle Non-Designated Heritage Assets POLICY 17 - Non-Designated Heritage Assets Diss NDHAs Roydon NDHAs Burston NDHA Palgrave NDHA Scole NDHAs Stuston NDHA APPENDIX A - Ecological Network Basemap APPENDIX B - Local Green Space Policy Wordin	116	Palgrave KVs
Stuston KVs 11 PROTECTION POLICY - HISTORIC ENVIRONMENT COMMUNITY ACTION 6 - Diss Heritage Triangle Non-Designated Heritage Assets POLICY 17 - Non-Designated Heritage Assets Diss NDHAs Roydon NDHAs Burston NDHA Palgrave NDHA Scole NDHAs Scole NDHAs Stuston NDHA APPENDIX A - Ecological Network Basemap APPENDIX B - Local Green Space Policy Wordin	117	·
COMMUNITY ACTION 6 - Diss Heritage Triangle Non-Designated Heritage Assets POLICY 17 - Non-Designated Heritage Assets Diss NDHAs Roydon NDHAs Burston NDHA Palgrave NDHA Scole NDHAs Stuston NDHA Stuston NDHA APPENDIX A – Ecological Network Basemap APPENDIX B - Local Green Space Policy Wordin	118	
COMMUNITY ACTION 6 - Diss Heritage Triangle Non-Designated Heritage Assets POLICY 17 - Non-Designated Heritage Assets Diss NDHAs Roydon NDHAs Burston NDHA Palgrave NDHA Scole NDHAs Scole NDHAs Stuston NDHA APPENDIX A – Ecological Network Basemap APPENDIX B - Local Green Space Policy Wordin	119	Stuston KVs
Non-Designated Heritage Assets POLICY 17 - Non-Designated Heritage Assets Diss NDHAs Roydon NDHAs Burston NDHA Palgrave NDHA Scole NDHAs Stuston NDHA APPENDIX A – Ecological Network Basemap APPENDIX B - Local Green Space Policy Wordin	20	PROTECTION POLICY - HISTORIC ENVIRONMENT
POLICY 17 - Non-Designated Heritage Assets Diss NDHAs Roydon NDHAs Burston NDHA Palgrave NDHA Scole NDHAs Stuston NDHA APPENDIX A – Ecological Network Basemap APPENDIX B - Local Green Space Policy Wording	121	COMMUNITY ACTION 6 - Diss Heritage Triangle
Diss NDHAs Roydon NDHAs Burston NDHA Palgrave NDHA Scole NDHAs Stuston NDHA APPENDIX A – Ecological Network Basemap APPENDIX B - Local Green Space Policy Wordin	12/	
Roydon NDHAs Burston NDHA Palgrave NDHA Scole NDHAs Stuston NDHA APPENDIX A — Ecological Network Basemap APPENDIX B - Local Green Space Policy Wordin	کم	
Burston NDHA Palgrave NDHA Scole NDHAs Stuston NDHA APPENDIX A – Ecological Network Basemap APPENDIX B - Local Green Space Policy Wordin	126	
Palgrave NDHA Scole NDHAs Stuston NDHA APPENDIX A – Ecological Network Basemap APPENDIX B - Local Green Space Policy Wordin		
Scole NDHAs Stuston NDHA APPENDIX A – Ecological Network Basemap APPENDIX B - Local Green Space Policy Wordin	130	
Stuston NDHA APPENDIX A – Ecological Network Basemap APPENDIX B - Local Green Space Policy Wordin	31	
APPENDIX A – Ecological Network Basemap APPENDIX B - Local Green Space Policy Wordin	132	
APPENDIX B - Local Green Space Policy Wordin	133	Stuston NDHA
	134	PENDIX A – Ecological Network Basemap
APPENDIX C - Glossary of Abbreviations	135	PENDIX B - Local Green Space Policy Wording
	139	PENDIX C - Glossary of Abbreviations

PREFACE

Neighbourhood Planning was introduced in the Localism Act of 2011. Since that time, just over 200 community groups throughout our two counties have taken the decision to create their own neighbourhood plan – 114 in Suffolk and 90 in Norfolk. It takes a lot of effort and dedication to create such a plan but surprisingly few who started have given up along the way. Some take longer that others but of those who have persisted, 43 in Norfolk and 40 in Suffolk now two their neighbourhood plan adopted and playing a part in determining planting applications in their area.

Although there had been a significant period of preparation, work on the Mss & District Neighbourhood Plan began in earnest when the plant real overing seven parishes and straddling the county boundary, was designed by the district councils in August 2017. By then, a DDNP Steering Group in the enformed, made up of two or three representatives from the seven member parishes. It has met nearly every month since then and has there en ery stage of the Plan's development.

The submission of the Plan for Examination is a important milestone in its development but it still has hurdles to clear before cance presented for the final approval of the communities at smear to serve the Steering Group will continue its efforts until the Plan is at 100 d and in the meantime will assist the district councils and the Examination what were ways are necessary.

The NP eering Goup's representatives:

Diss

Sim Olander and Eric Taylor

Burston & Shimpling

Alison Wakeham

Roydon

Paul Curson, Jane Jennifer and Trevor Ault

Scole

Graham Moore, Dola Ward and Corinne Moore

Brome & Oakley

Ursula Halton and Roger Broughton

Palgrave

Rebecca Dingle

Stuston

Roger Greenacre and Steve Leigh

ACKNOWLEDGEMENTS

A venture like the *Diss and District Neighbourhood Plan* would get nowhere without input and support from a wide range of people, every one of whom deserves our thanks and gratitude. The Steering Group would first like to thank the many businesses and members of the communities in the Plan area who manoeuvred us in the direction they wanted the Plan to go. Their participating the surveys and consultations has been invaluable. Thank you.

We would also like to acknowledge the wealth of support we have and from the clerks and officers of the parent town council, parish cours and parent meeting, on whose behalf we carried out the work

Our thanks and appreciation are also extended to the members of the working group: Brian Falk, Richard Pither and Tim Holt-Wilson for the time at lease ertise they put into researching the wealth of information included in the asset assessment reports on Key Views, Local Green Space and North-designated Heritage Assets. We are also grateful to George Waterman, who has shared his social media expertise with us and helped with publicity. Thank you also to Hugh and Sian Bunbury for their help with spects of taking.

Over the years that a neighbour god places in preparation, the membership of its steering group inevitably changes by the constitution of its former members remains embedded in the Plan. For the particular played, many grateful thanks go to Deborah Sarson Mike Bootman, i. in Pace, Dave Poulter, Neil Weston, David Goldson and Shapon Cousins-Carke.

The expertise of Losise Community Mark Thompson of Collective Community Planning our consultation, has been indispensable. They have been a pleasure to work with the very serve our warmest thanks.

Fig. IIV, our project manager, Stephanie Ayden, has done her absolute best, often against the odds, to manage consultations, surveys, much of our publicity, the website odd get cral admin – a role that she has frequently likened to nailing jelly to the ceiling. Even so, quite a lot of it must have stuck, because she seems to get us here in the end. Thanks for everything Stephanie.

from

The DDNP Steering Group

1 INTRODUCTION



MAP 1 The Diss & District Neighbourhood Plan area comprises seven parishes and is thought to be one of the most complex plans to be undertaken in the country.



- 1 The creation of the Diss & District Neighbourhood Plan (DDNP or 'the Prod) is point project involving Diss Town Council and the surrounding prish councils of ydon, Burston & Shimpling, and Scole in South Norfolk, and Palgra Stuston and Brome & Oakley in Mid Suffolk.
- The Plan area is split into two by the county boundary between Novolk and Suffolk, which is demarcated by the environmental important River Woveney. It therefore lies within the administrative areas of both both Norfolk to the (SNC) and Mid Suffolk District Council (MSDC), which are the local Planning Authorities (LPA).
- The partnership of seven parishes was it used in July 217 on the basis that Diss is regarded as the commercial, actual and leave by for the residents of town and also for those living in its surrout ling parishes. All then parishes benefit from its facilities and take a keen interest in its plans for the town centre, housing, leisure and employment.
- 4 The parishes of Heyword, Wortham & Brigate and Thrandeston were also invited to join the Plan but declined.
- A joint plan expectation to housing, walking and cycling routes and greek corridors are insidered across a wider area. This ensures a greater and more coordinated to pact than if each individual parish were to create its own plan. Housing the will ge exactly be expected to focus on the more sustainable locations such as liss first a foremost as well as those villages with day-to-day services.
- 6 The plant period for the DDNP will be 2021-2038.
- Map 1 on the previous page shows the designated area for the Plan. Diss is the urban settlement, hilst the surrounding parishes are generally rural with small villages and some settlered development and farm buildings.

SUMMARY OF KEY SETTLEMENTS



FIGURE 1 The weekly market in Diss dates from 1135

DISS

- 8 Diss is a market town mentioned as a Royal Moor in the Domesday Book. The market dates from 1135 and a Charter for the 'Great Annual Fair was granted in 1195. The fair was held by the bridge crossing the River Vaveneral Fair Great for 700 years until 1872.
- 9 The 13th to 16th centuries saw the rise of the world and linen trade and merchants used their wealth to build fine houses to ouse diguilated. They also built and added to the parish church.
- This prosperity was consolidated in the 16th air 17th centuries and many of the town centre buildings survive from this period although so le were lost in a fire in Mere Street in 1640. Some fine Georgian houses and cook as were built in the 18th and 19th centuries, mostly of brick, compared with the timbs, framing of their predecessors. The arrival of the railway in the 19th century leave the Sindustries and housing along Victoria Road, and helped the town to prosper we hout affecting the centre.
- The centre of comprise the Market Place, St Mary's Church, Market Hill, the Corn Hall, St Nicholas Street and network of alleys, passages and shopping courtyards clustered around what is probably the original hub of the town. This area is known today as the Diss Heritage mangle. It for its a part of the main shopping area, which extends southwards to the A1066.
- Many famous people have lived or been connected to Diss, which is borne out by the number of streets ramed after them. Sir John Betjeman thought that Diss was "the perfect English Country to n", but one that was better appreciated if you walk about it, rather than just ough it.
- 13 The town is located in the Waveney Valley on the Norfolk/Suffolk border in South Norfolk. It is connected by the A140, A1066 and regular rail services on the Norwich to London railway line. It has a wide selection of shops ranging from small local businesses to large superstores, meaning it not only serves its residents but the surrounding rural catchment.
- 14 The town centre has a mixture of attractions including Georgian and Edwardian buildings, a public park, the Mere, auction rooms, the Diss Corn Hall Theatre and Arts Centre, plus a

- broad range of cafes, restaurants, pubs and a marketplace with a regular Friday market.
- 15 Norfolk County Council's Norfolk Market Town Centre Report (2019)1 found that Diss has 160 town centre retail and business units. Most town centre units are comparison retailers, which include clothing and charity shops. Vacant units have reduced in the town centre by seven units since 2018, and in 2019 four vacant units were recorded. This evidence is of course somewhat outdated now, particularly given the impact of Covid-19, the true effects of which on the 'high street' we are yet to fully see.
- Diss is identified as a Main Town in the Joint Core Strategy for Broadland, Norwich and South Norfolk (JCS) and in the emerging Greater Norwich Local Plan (GNLP)
- 17 The town offers a wide range of services and facilities; it is therefore seen as suit ple for significant housing and employment growth. As well as a good range of shops antificilities in the town centre, there is a concentration of commercial and industrial by messes to be east of the town (located either side of the railway), with further land allocated for emansion
- Further afield, some three miles from the town, near Eye, is the Mid Stroke Siness Park which also offers significant employment opportunities. This falls just out the DD or area.
- The town is located to the north west of the junction of the A140 and A143 to Air on the main Norwich-Ipswich-London rail line. It is therefore well located for new development. There are vehicular pressures on the A1066 Victoria Road and B 177 Denrark Street as they pass through the town. Traffic congestion, especially at key junction such as the Morrisons A1066 roundabout, is considered a barrier to grow. The roundabout on the road going into Morrisons is also important to the development of lance the sound of Park Road, for which there is an ambition to develop a new 'We veney Quarter of the town with leisure facilities and green open space.
- The growth of housing along Frenze Hall Landa road youch is single track in two places, has also led to congestion issues ago is a major role for chose travelling into the town or to the schools from the east, and also those travelling wast to the railway station or commuting in the Eye/Ipswich/Norwich direction.
- Diss has an attractive he pric to an centre of thin an extensive Conservation Area, that extends to Sunnyside at the porth and eark Road to the south. The historic core of Diss is formed by the prior Place, worket Hill, and St Nicholas Street and the town includes an exceptional condition of the buildings.
- 22 Several open green spaces are located within the town, including the Mere and adjacent park, as very private can land that contributes significantly to the town's character.
- The Sout Nor of Lead Plan (SNLP) and emerging GNLP seek to avoid the coalescence of Diss the name of particularly Roydon to the west, where the settlement boundary of Diss crosses the parish boundary into Roydon. As such, the scope for expansion of the town is seen to be constrained.

¹ Norfolk Market Town Centre Report (2019)

SOUTH NORFOLK VILLAGES

Roydon, Scole and Burston & Shimpling

24 Both Roydon and Scole have been designated Service Villages in the JCS and are therefore able to accommodate small scale growth through site allocations, and infill. The village of Burston (in the civic parish of Burston & Shimpling) is designated as an 'Other Village' and so suitable for small-scale development only. Shimpling is considered a smaller rural companity within the countryside, where development is not usually permitted, apart from agreed exceptions such as affordable housing meeting a specific local need.

ROYDON

- The main settlements in the parish are concentrated in several distinct areas. There is the main village of Roydon, focused around the High Road, and the nearby hamlet as 50 w.

 Street. For the purposes of development, certain parts of east Roydon are included within the settlement boundary of Diss; namely those parts of Roydon parish to the west of Shelfanger Road and north of Factory Lane and, in addition, Total gton Lane west of fair Green.
- The parish also contains clusters of housing around Bretters Green, Baynards Green and along Roydon Fen track.
- 27 Roydon village is located on the A1066 over ooking the Waven. Valley. It comprises several residential estates to the north of the road will to be a period of decades during the second half of the 20th century, and a ribbot to evelopment, stocked in 1930, along its south side. To the east, Factory Lane, containing a single row of the properties of the earliest council houses built in Roydon, leads to Quaker Wood the Diss Community Woodland Project). The surrounding fields and Quaker Wood help to sparate Roydon from the developed area of Diss.
- Elsewhere, the village is surrounded by open farmland affording attractive views from Swamp Lane and Baynard, and across to now Street, from Darrow Lane across a shallow valley to the north and east, and across the larger Waveney Valley to the south (including the Roydon Fen Natura Peserve). Sea sement is of a linear nature along Snow Street, Baynards Lane and Hall Lane. These probine to reate an attractive environment, where trees are integral to the setting of the dwo mgs. Bydon has a fine abundance of Grade II listed houses, the majority lich are know Street, with others to be found in Baynards Lane, Hall Lane and Brewers Green.
- Roydon's Cay Grade I listed building is its church, St Remigius. The church building dates from the 1100s of the many changes through the ages. It has one of the distinctive round towers be found in Norfolk with an octagonal top added in the 1800s to replace an earlier top. Pevsner remarks on its particularly good north porch with flushwork panelling.
- 30 The A1066 provides Roydon with a direct east-west link to Diss and other settlements along the Waveney Valley. Old High Road provides a further link to the centre of Diss via Roydon Road. The B1077 Shelfanger Road links northward to Shelfanger and Attleborough.

31 The village contains a range of facilities including a primary school, service station with a well-stocked shop, village hall and pub with restaurant. The late 19th century primary school now boasts a substantial 21st century extension. Roydon benefited in 1988 from the building of its Village Hall which is fully utilised. The timber-framed 16th century White Hart pub with restaurant is well supported by the local community.

SCOLE

- 32 The parish of Scole is one of the largest parishes in Norfolk by area. The village itself is locate in the south of the parish on the northern edge of the Waveney Valley. It is centred around the junction of the former Roman roads that became the A140 and A143. Scole contains extensive frontage development to the north, east and south of this junction backed several large housing estates.
- Relatively little development is located on the western side of the former A10, except for some limited frontage development along The Street and Norwich Road. small, 18 some estate has recently been built on the west side of Norwich Road, opposite Street ew's Church. The area around the junction of Bungay Road, Norwich Road and the Screet forms the village core and includes a variety of buildings of considerable historical significance.
- Approximately half of the village consists of relationly modern dwell and of which many are detached, and the village is characterised by soveral tren spaces near the centre, some of which afford views over the surrounding countryside.
- 35 The A140 and A143, which both bypass the village provides sect links to Norwich and Ipswich and to towns along the Wavene, Valley The somewhat congested A1066 to the west of the village links Scole to Diss railway static around 2.5km from the village.
- The settlement has a range of social and community facilities including a primary school, shop, playing fields and a small community entre. The village has the benefit of mains sewerage although this will need surveying a ensure capacity exists to support any medium to large scale housing development.

BURSTON & SUMPLING

- The section arishes a Burston & Shimpling were merged in 1935 and include the outlying hamlets of Aud and Mill Green.
- 38 Georgic Conurch in Shimpling is the only remaining Grade I listed building. The Burston Strike School was founded as a consequence of a school strike and became the centre of the longest unit of strike in British history. It is now a museum and community building. Although the village has seen some growth in the last 20 years, it still retains a very rural character. Its Conservation Area, designated in 1994 which centres on the two village greens.
- 39 Development is focused around the Diss Road/Rectory Road crossroads, where there is St. Mary's Church and the Burston Crown Public House. Burston Primary School and large playing field, with a popular BMX track, are nearby on Crown Green. The Space wellbeing centre is in Mill Green.

MID SUFFOLK VILLAGES

Palgrave, Stuston and Brome & Oakley

- 40 The Mid Suffolk Core Strategy (MSCS) defines Palgrave as one of 26 'Secondary Villages' in the settlement hierarchy. Brome and Oakley (now within the single civic parish, Brome & Oakley) and Stuston are not listed in the settlement hierarchy and as such are designated 'Countryside Villages'.
- 41 Secondary Villages and Countryside Villages are not required to accommodate dev over the period 2012 to 2027. Policy in the emerging Babergh & Mid Suffolk Local for 2018 to 2037 (JLP) identifies Brome, Palgrave and Stuston as Hinterland Idages, Oak identified as a Hamlet. Together, these villages are expected to deliver nomes Plan period.

PALGRAVE

- 42 Palgrave is located south of Diss, just inside the Mid Suffolk District bound. The settlement consists of primarily 20th century residential development with several listed buildings mainly located around the triangular green to the north of the Park Church Saint Peter.
- 43 The Green is the core of the settlement and the Conservation. The landscape in Palgrave and the immediate surrounding area is characterized primarily as Ancient Plateau Claylands, ssessme , with a band that wraps around as identified in the Suffolk Landscape Characi from the north to the east and the south characterised. Rolling Valley Farmlands and Furze. Palgrave lies within the Protect Habitats Mitigatic Zone.

STUSTON

- couth-east of Diss and close to the south bank of the 44 Stuston is located River Waveney, which livides the Plan area between Norfolk and Suffolk. The linear ttern is computrated along the Old Bury Road and consists primarily of heritage buildings, th as Lamourt of 20th century residential development.
- A large area of the parisms dominated by Stuston Common, covering some 70 hectares. The worthern part of the Common is occupied by Diss Golf Club's course.
- The landscape Stuston and the immediate surrounding area is characterised primarily as Rolling Val Farmlands and Furze with the western aspect of the settlement characterised es Rolling //lley Claylands.

https://suffolklandscape.org.uk

BROME & OAKLEY

- 47 Brome is located to the north and east of Eye Airfield and is identified as a Hinterland Village.
- 48 The settlement consists of primarily linear 20th century residential development along Rectory Road, with a number of dispersed individual listed buildings and a small cluster of listed buildings in Brome Street.
- 49 The landscape in Brome and the immediate surrounding area is characterised as Rolling Valley Claylands.
- Oakley is classified as a Hamlet Village. Upper Oakley consists of a series of dispersor residential buildings continuing east from Brome Street, and Lower Oakley is a literar development alongside the B1118 and adjacent to the River Waveney. It has a number of listed buildings, including the Grade II* listed Poplar Farmhouse.



2 WHAT IS NEIGHBOURHOOD PLANNING?

2.1 Overview of Neighbourhood Planning

- 51 Neighbourhood Planning was introduced in the Localism Act 2011. It is an important and powerful tool that gives communities, through their parish councils, statutory powers to develop a shared vision and shape how their community develops and changes over the years.
- The DDNP will be a document that sets out local planning policies for the Plan area and these will be taken into account to decide whether planning applications are approved or not alongside the adopted policies of South Norfolk Council (SNC) and Mid Suffack District Council (MSDC). It is a community document, that is created by local people with know and love the area.
- The Plan has to support the delivery of the 'strategic policies' contained in the *socal Funs* of the two Local Planning Authorities (LPA), SNC and MSDC. This soludes the scale and ousing growth for the area and the distribution of that housing growth.
- The LPAs have provided indicative housing numbers that the DDNP stroller commodate. Most of the housing growth will be in Diss with some the villages, though not all of the villages. This is discussed further in Section 7.
- A neighbourhood plan can include 'non-strategic policies', such a time mix of housing needed, design principles for new development, conserving and enhancing the natural and historic environment, and protecting local green space from development. It can also allocate land for the indicative housing growth and can leave that to the LPAs.
- The DDNP is allocating a number of sites for housing to that there is more local control over where new development is built
- Once a neighbourhood plan has been brought into force, following consultation with residents and a local referencem, it becauses part of the statutory development plan for the parish and will be a laby the LP in the determination of all relevant planning applications in the neighbourhood plan area.

2.2 THE PROSESS OF DEVELOPING THIS NEIGHBOURHOOD DEVELOPMENT PLAN

- The Plan area is hown in Map 1. It was designated in August 2017 following a consultation by SNC and MDC.
- 59 The sever member parishes of the DDNP agreed to the formation of a steering group to be responsible for the creation of the Plan. As far as was possible, it was made up of two members of the community from each parish, plus a substitute member and was supplemented, as required, by others or local experts by invitation. The DDNP Steering Group was responsible for gathering evidence, consultation, publicity, procurement of consultants, project management and generally overseeing the Plan's development. For formal administrative efficiency the Steering Group recognises South Norfolk Council as the lead local authority and Diss Town Council as the qualifying body and lead parish council.

- 60 Working on behalf of the community and the town and parish councils, the Steering Group has prepared this Plan, which will shape and influence future growth across the area. The key stages in developing the Plan included:
 - Apply to the LPAs to designate the Plan area
 - Collect evidence and determine initial ideas
 - Undertake a Housing Needs Assessment and Design Guide for the Plan area
 - Identify issues and options for addressing them
 - Undertake a 'call for sites' that could be allocated in the Plan
 - Assess potential sites against a range of objective criteria
 - Consult the community and local stakeholders on issues and options (including sites) for the Plan
 - Prepare a pre-submission draft Plan
 - Screen the draft Plan for environmental impacts
 - Undertake a full assessment of environmental impacts, including designated wildlife sites
 - Consult on the pre-submission draft Plan and Environmental Report
 - Revise the draft to produce a submission draft of the Plan
 - Submit the draft Plan to the LPAs for furth consultation and dependent examination and revise it if required
 - LPAs organise a community reference
 - If approved by a majority, the Plantis made adopted
- A broad range of evidence has been eviewed to determine the issues and develop policies for the Plan that will ensure the area grows in a synthat meets the aims of the Plan and, in particular, respects the need of current are future residents.
- The policies contained within a will influence the design, location and type of new homes being delivered, as well as widing the aucture improvements that are delivered alongside growth so as to maximise containing the province of the policies contained by the design, location and type of new homes being delivered, as well as widing the policies contained by the design, location and type of new homes being delivered, as well as widing the policies are delivered alongside growth so as to maximise contained by the policies are delivered alongside.
- The DDNP will be object to partic review and modified as required by changes to the guiding planning polygand local circumstances.



3 INVOLVING THE COMMUNITY

- 64 Engaging the wider community in development of the Plan has been a key focus.
- In June 2017, Diss Town Council (as the 'qualifying body') submitted a Neighbourhood Area application to South Norfolk Council (SNC) and Mid Suffolk District Council (MSDC) to define the boundary of the Diss & District Neighbourhood Plan (DDNP) area. A period of consultation ran from 16 June to 31 July 2017, with both local authorities confirming designation of the area on 23 August 2017.
- The first public consultation, in the form of a survey delivered to every household, a fund 8,000, in the area, in early 2018. The key issues and themes emerging from the initial consultation were:
 - The congestion on the A1066 and traffic generally, but in particle ar regular delays for commuters and train station users, together with the la footpaths and safe cycle routes.
 - The need to ensure the area included the right housing meet local need
 - The need to support growing businesses.
 - The need to ensure the sustainability and attractiveness of Diagram centre for visitors and shoppers.
 - The need for each parish to retain its over character and serve of place
 - The integration of high quality, religible digital ommercial
 - The provision of modern medical facilities ommunity activities, arts and culture, sports and leisure to local communities
 - The preservation of an argurich in natural pates, ecology, archaeology, culture, history and heritage.
- A more recent consultation in the summer of 2020 focused on identifying the key issues the Plan should tackle, such as supportunecolar, and Diss town centre. The consultation also explored potential policies for as Plan, such as a strategic gap or 'green wedge' between Roydon village and past a raids oir coalescence. It also gave a range of options for some policy matters. These scluded options for affording some protection to valued areas by designating them as Local Green Space and also suggesting various sites that could be allocated by neurosping.
- Given the interact of the Dronavirus pandemic on the ability to engage with local unities acce-to-face, the DDNP Steering Group had to rely on a questionnaire, available both online and in printed format. It was extensively promoted, and had an excellent response, with around 1,000 completed surveys. This was followed up later in the year with a second questionnaire focussing on additional housing sites and Local Green Spaces that had an successed in the earlier consultation. This second survey had 530 responses.
- A full account of consultation activities, the key points and how these were considered by the Steering Group throughout the process is set out in the *Consultation Statement*, which is one of the documents submitted with the Plan.

4 VISION AND AIMS

4.1 THE DDNP'S VISION STATEMENT AND TEN AIMS:

The vision of the *Diss & District Neighbourhood Plan* is to maintain a vibrant community around a thriving market town.

THE TEN AIMS FOR THE PLAN ARE:

1 Sustainable Growth

Allocate the required housing growth in sustainable locations at a serie neighbourhood plan area, ensuring that it is the right mix to meet a needs current and future residents

2 Design and Character

Ensure that new buildings, especially housing, are designed as a high standard and have a positive impact on the Diss and the wages, retaining a midividuality of each community within the Neighbourhood pan Are

3 Growth and Infrastructure

Align growth with the required in estructure and many sure future development will deliver the infrastructure needed to be communities and businesses

4 Ecology and habitat

Make a positive impact in ecology and ensure everyone across the Plan area has an opportunity to enjoy are support local wildlife

5 Transport and Trans

Help people choose stainas ys of getting around in the Neighbourhood Plan Area

6 Sports and Lure

Engage adequate ports and leisure facilities for the whole community are provided

7 Dig al conctivity

Provide distance nectivity that supports and benefits all businesses and homes across the Area

8 Diss To Centre

Enhance the Diss town centre experience for residents and visitors.

9 Community Character

otect and preserve those special qualities and features that are valued by the community.

10 Addressing local climate change issues

Ensure that the need to address climate change runs through all aspects of the Plan.

4.2 How the policies will deliver the Plan

DDNP Aims and Policies	Aim 1: Sustainable Growth	Aim 2: Design & Character	Aim 3: Growth & Infrastructure	Aim 4: Ecology & Habitat	Aim 5: Transport & Traffic
Policy 1: Scale and Location of Housing Growth	✓		√		~
Policy 2: Regeneration of Waveney Quarter (new)	✓	✓			
Policy 3: Diss Business Park (new)			✓		
Policy 4: Housing Mix	✓				
Policy 5: Affordable Housing	✓				
Policy 6: Design		✓		•	
Policy 7: Surface Water Management (new)		•		1	
Policy 8: Green Corridors			1	✓	
Policy 9: Road Traffic Improvements			V		
Policy 10: Walking and Cycling Networks			√		✓
Policy 11: Diss Leisure Centre			✓		✓
Policy 12: Broadband			✓		
Policy 13: Funding and deliver, infrastructure			✓		✓
Policy 14: Strategic between Roydon village					
Policy 15: cal G. Space				✓	
16: Pro tion of local views					
Policy 17: Pritage Assets		✓			



DDNP Aims and Policies	Aim 6: Sport & Leisure	Aim 7: Digital Connectivity	Aim 8: Diss Town Centre	Aim 9: Community Character	Aim 10: Addressing local climate change vides
Policy 1: Scale and Location of Housing Growth				✓	
Policy 2: Regeneration of Waveney Quarter (new)					
Policy 3: Diss Business Park (new)					
Policy 4: Housing Mix				\checkmark	
Policy 5: Affordable Housing					
Policy 6: Design					✓
Policy 7: Surface Water Management (new)					✓
Policy 8: Green Corridors			V		✓
Policy 9: Road Traffic Improvements					
Policy 10: Walking and Cycling Networks	4		✓		✓
Policy 11: Diss Leisure Centre	V				
Policy 12: Broadband		√			✓
Policy 13: Funding and delivery infrastructure					
Policy 14: Strategic Gap betwo Diss/ Roydon village				✓	
Policy 15: Local Green pace	✓		✓	✓	✓
Policy 1 Prote of loca views			✓	✓	
licy 17: Houtage Assets				✓	

TABLE 2 w the individual planning policies will support aims 6 to 10 of the DDNP



DDNP Aims and Community Actions	Aim 1: Sustainable Growth	Aim 2: Design & Character	Aim 3: Growth & Infrastructure	Aim 4: Ecology & Habitat	Aim 5: Transport & Traffic	Aim 6: Sport & Leisure	Aim 7: Din Constivity	Aim Dir Town Ce	m 9: ommunity Character	Aim 10: Addressing local climate change issues
Community Action 1: Affordable housing cascade alignment	✓									
Community Action 2: Maintenance of Drainage Ditches				✓						✓
Community Action 3: Village Traffic Speeds				•	V					
Community Action 4: Routine Maintenance of Walking and Cycling Routes						√				
Community Action 5: Town Centre Action Plan		✓						✓	✓	
Community Action 6: Diss Heritage Triangle		1						✓	1	

TABLE 3 Some of the procies are not strictly lanning' related. Nevertheless, it was felt that they were important enough to include in the plan and be called 'COMMUNITY A ONS'

4.3 RESPONDING TO CLIMATE CHANGE

- The National Planning Policy Framework (NPPF) sets out that plans should take a proactive approach to mitigating and adapting to climate change, taking into account the long-term implications for flood risk, water supply, biodiversity and landscapes, and the risk of overheating from rising temperatures, in line with the objectives and provisions of the Climate Change Act 2008.
- 71 This is a key priority that has been woven into many of the DDNP policies. For example:
 - Aim 10 is to ensure that the need to address climate change runs through all aspects
 of the Plan.
 - Policy 6: Design encourages new homes to be designed to high candards of engree efficiency. Policy 6 also discourages the use of external lighter and struct lighting.
 These will reduce energy consumption which should reduce CO. Assions.
 - The assessment of allocation sites in **Policy 1** included consideration of social calculations and insofar as this will reduce calculate, this will result in lower CO₂ emissions compared to less sustainables.
 - Policy 8 will help to deliver significant improvements to great trastructure across the DDNP area. This will support the health and resilience of wildlife, which is essential in maintaining and enhancing its ability approach the wealth of ecosystem services, such as water retention and climate regulation, which we rely on. Green infrastructure is also vital to human health and wellbeing and a crucial element of adapting to climate charge.
 - **Policy 10** supports the chift towards a low arbon economy, aiming to deliver an improved walking and voling network that will encourage people to walk and cycle more and use the cars as often vereby reducing CO₂ emissions.
 - Policy 12 promotes a proved proadband, making it easier for people to work from home are their evel needs, such as for business meetings.



5 POLICY CONTEXT

5.1 LOCAL PLANS

- The Local Planning Authorities (LPA), South Norfolk Council (SNC) and Mid Suffolk District Council (MSDC) have *Local Plans* in place and are in the process of developing new one Local Plans comprise strategic policies such as the housing requirement and how the will be distributed around the districts, site allocations for where new housing should go, a detailed development management policies on matters considered as part of dividual planning applications, such impacts as residential amenity and design.
- 73 The policies in a neighbourhood plan must be in general conformity with the strengtic policies in the *Local Plans*; it is not allowed to have its own strategic policies. The *Local Plans* also contain non-strategic policies for the whole of South Norfolk and Mid Suffolk. This entire ging neighbourhood plan contains some non-strategic policies for the sand District its specifically and which will apply when planning applications are a termined.

5.2 THE NATIONAL PLANNING POLICE FRAMEWORK

- The *National Planning Policy Framework* (NPC)³ also sets of a large number of planning policies and principles, such as how heritage assets seed to be protected, how the impacts of traffic should be considered, the management of food risk the need for developments to deliver gains for the natural environt.
- There is no need for a neighbourhood plan to repet the copy the planning policy framework contained within the *Local Plan*, and the NPPL The supporting text around the policies in the following sections tries to explain his for each policy area. However, where there are policy details missing that are important to our neighbourhood area, or where it was felt that a slightly different non-strategic policy is needed, then new policies have been developed for the *Diss and District year*.
- Some of the policies in the following sections are not strictly 'planning' related. Nevertheless, it was fellow, they were poortant enough to include in the Plan and be called 'COMMUNITY ACTIONS', by ag some thing that the local community and parish councils and town council will lead on.
- 77 The policies at fintended to meet the vision and aims set out earlier. They are aimed at guiding decision makers and applicants to achieve high standards of development in the right places. Development proposals should have regard to all the planning policies in this Plan, and of course those in the *Local Plans*.
- 78 The summore local control over the planning process and particularly where new development should take place, the Plan has allocated a number of sites for housing and other development, rather than leaving the allocations to the LPAs.

_

³ National Policy Planning Framework

6 DELIVERING GROWTH

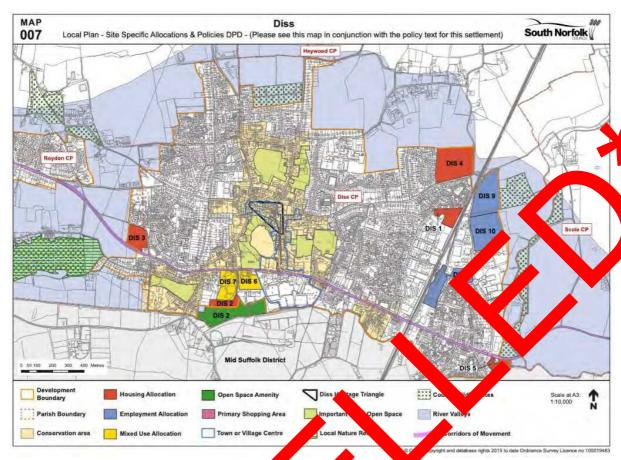
6.1 Introduction

- 79 Chapter 5 of the National Planning Policy Framework (NPPF) requires plans to ensure a significant increase in the supply of new homes. Also, neighbourhood plans should be the indicative housing requirement provided by the Local Planning Authority (LPA), such needs to be seen as a minimum number of homes to be delivered in the plan period.
- For Diss (including part of Roydon) the LPA has provided an indicative horting growt figure of 400 new homes. Part of this is fulfilled by the allocation of Frontier Ariculture on Sale Lane for 150 homes in the emerging Greater Norwich Local Plan (GNA). Another element is made up of recent permissions, including 49 on land south of The Thate as Needle⁴ the DDNP will meet the remaining overall housing requirement for 201 homes, add't on to this there are existing housing commitments, totalling 122 new times, in the South Norfolk Local Plan (SNLP) that have not yet been delivered and will need to be carried forward to the DDNP. This gives a total deliverable housing requirement for the LDNP is piss (including part of Roydon) of 323.
- The South Norfolk villages of Burston, Scole and Royal have been provided with an indicative housing growth figure of at least 25 new home, pack by South Norfolk Council (SNC). The Regulation 18 stage of the derging 5 ath Norfolk Village Clusters Housing Allocation Plan (VCHAP) confirms that the Pop will provide site allocations to meet this requirement.
- Policy SP04 of the emerging labergh & Mid Suff La Joint Local Plan (JLP) sets out that 10% of new homes will be delivered to the Hinterland Villages. It also sets out a minimum housing requirement for the DouP of the home within the parishes of Brome & Oakley, Palgrave and Stuston. Of these, a total of the large of have planning permission at the JLP's base date (1 April 2018), which leaves a requirement for 15 to be allocated across the three parishes.
- 83 The indicative he sing ground uirements across the DDNP area to 2038 are as follows:

	New Housing Requirement	Existing commitments to be carried forward	Total housing commitment for DDNP
ss (including part of Roydon village)	201	122	323
Roydon	25	0	25
Scole	25	15	40
Burston Shimpling	25	0	25
Bron & Oakley, Palgrave and Stuston	15	0	15
Total	291	137	428

DDNP SUBMISSION DRAFT June 2022

⁴ The permission on land behind The Thatcher's Needle is use class C2, which is equivalent to 62 dwellings using a calculation of 1:1.8 as set out in national guidance. GNLP assumes 13 homes on this site as part of existing commitments, therefore, the net additional housing for this site is 49 for the purposes of DDNP.



MAP 2 Allocations in Diss as set out in the existing South of folk Local wan (SNLP)

The existing commitments for 137 proposes to allocations in the current SNLP. This includes DIS1, DIS2, DIS3 and DIS2 in Diss plus DIS2 which is an employment allocation; and SCO1 in Scole (see Maps 2 and Labove and Cathe following page). These allocations will not feature in the GNLP or VCHAP. To DDNP is required to meet these housing numbers, either by carrying forward the allocations as identifying alternative sites for the growth.



MAP 3 Allocation in Scole as set out in the SNLP

6.2 Delivering Housing Requirements

- The NPPF and *Local Plans* provide a steer on where to locate new housing. The NPPF highlights the need to allocate land with the least environmental or amenity value. Elsewhere there is strong support for brownfield land for housing within settlements, and support for having due regard to the intrinsic character and beauty of the countryside. There is also support for development in locations that have good access to local amenities and services using sustainable transport. The NPPF focuses on the need to promote sustainable development in rural areas, requiring housing to be located where it will enhance or aintain the vitality of rural communities.
- The 2015 SNLP Policy DM 1.3 requires development to be located sustainably and aim restrict development in the open countryside. Policy CS2 in Mid Suffolk's 2008 Core Strate (MSCS) does the same. The DDNP strategy for allocating sites has aimed to do this allocating sites principally adjacent to or within the existing settlements.
- Potential sites were put forward either to the LPAs during the development of their Local Plans, or directly to the DDNP Steering Group during the Summer 2020 consultation. These were all independently assessed by AECOM as part of the national support framework for neighbourhood plans. Overall, 77 sites have been assessed across the DDNP rea as part of three separate *Site Options and Assessment* (SOA) Reports. This assessment work captures all known sites being promoted up to November 2011, with each SOA building on the previous, updating assessments for individual sites where additional anew ordence had emerged or been promoted by the landowner.
- The SOA reports use a range of criteria to as assiste potential sites, such as flood risk, relationship to existing settlement access recruited A traffic light system was used such that green indicated no issues, an oer indicated so constraints which could be mitigated, whilst red indicated that the site would be unables.
- These assessments were considered and the latter site options were consulted upon during the summer and autumn of 220. The second of the SOA and consultations led to the preferred sites being identified and subject to a *Strategic Environmental Assessment* (SEA) of reasonable alternatives. The advantage of the second of the SEA Report.
- 90 As set out in Section 5, the DDNP is required to allocate a minimum of 428 new homes over the plan dup to 20.
- In some areas, Discourse and Brome, the new allocations will deliver more than the quantum of development equired, though only marginally, by 50 more in total. This 'over-allocation' provides a use all buffer to ensure delivery of new housing remains on track, and also helps to meet specific level need for housing, as evidenced in the *Housing Needs Assessment* (HNA).
- Policy 1, be w, sets out the spatial distribution of housing growth across the DDNP, with each of the e set out in detail in Sections 6.3 to 6.11. The allocations are also identified on the Policies ocation and Asset Maps, which are available in the submission documents library for each parish in the Plan area.
- 93 There is an expectation that meaningful engagement will take place with the community prior to a formal planning application being submitted to the LPA for each of the DDNP housing allocations.

⁵<u>www.ddnp.info/submission_docume</u>nts

POLICY 1 - Scale and Location of Housing Growth

The plan is making the following 16 housing allocations across the DDNP area:

ALLOCATION SITE & POLICY NO.	LOCATION	NUMBER
DDNP1	Land east of Shelfanger Road and west of Heywood Road, Diss (Including part of Roydon parish)	180
DDNP2	Site of derelict Victorian Infant School, the Causaway, Diss	10
DDNP3	Site of the existing leisure centre, Victoria Road, L	20
DDNP4	Land west of Nelson Road and east of ation Road, Dis.	25
DDNP5	Land north of Nelson Road, Di	43
DDNP6	Land off Denmark Lane, Dissincluding part of ydon parish)	25
DDNP7	Land north of Vince's Roll Des	10
DDNP8	Land south of Nordon rimary School, Roydon	25
DDNP9	La st of sing P ad, Burston	25
DDNP10	Flor rerdew Meadow, Jorwich Road, Scole	25
DDNP11	and east of Norwich Road, Scole	50
DDNP12	For a Engineering Site, Scole	6
DDNP13	a north-west of Ivy House, Brome	9
DDNP14	Land south of B1118, Lower Oakley	3
DD VI	Land off Park Road, Diss	10
DDN 16	The Feather Mills site, Park Road, Diss	12
	TOTAL	478

These should be delivered in accordance with the allocation policies set out in sub-sections 6.3 to 6.11

6.3 ALLOCATIONS IN DISS (INCLUDING PART OF ROYDON PARISH)⁶

- 94 The overall strategy is to deliver growth in Diss in the most sustainable locations. There is a focus on sites which are within, close to or well connected to the town centre and link with other policy areas including a new walking/cycle network and green corridors, whilst protecting the heritage value of the town centre.
- 95 A number of allocations are on brownfield land, are within the settlement boundary or already had the principle of development established.
- There will be a particular focus on good design of new homes to ensure a strong considering with the historic character of the nearby Conservation Area. The area will beginne a formation point for recreation, walking and cycling as it will include improved links to and from surrounding villages



MAP 4 Site allowions in Diss

⁶ The developed area of the town extends beyond the boundary of Diss parish in a few places on its western edge and takes in parts of Roydon parish. For planning purposes, the local planning authorities recognise a settlement boundary drawn around the urbanised area, regardless of whether it crosses a parish boundary.

DDNP1

Land east of Shelfanger Road and west of Heywood Road



FIGURE 2 This is a concept drawing of cation, rovided Scott Properties the promoter

- 97 This allocation is well related to the current tharacter and form of the built-up area of Diss. It will also facilitate an increase of the size of the Cemetery and delivery of a link road from Shelfanger Road to Hey and had to allegate some traffic pressure in Diss town centre.
- The SOA rates this site as Acher, which means the site may be appropriate for allocation if certain issues to the alved a constraints mitigated. It identifies that it is located adjacent to a County Wildle. Site and within the Waveney Valley landscape area, which means development will need to be designed sensitively. Boundary trees and hedgerow should be protected to be being ecoletical value. Some wider traffic mitigation measures may be required to alleviate additional raffic pressure on Shelfhanger Road and the surrounding area.

 Thancen we to the sewerage and water supply network will be required.
- This allocation was supported by just over 50% of respondents to the issues and options consult join in Summer 2020.
- A development of this scale has an opportunity to support delivery of low carbon fructure (for example, a ground source heat network; or solar PV with battery storage) and high standards of sustainable design and construction. All opportunities to achieve this should be pursued. Policy 2 of the emerging GNLP seeks a 19% reduction against Part L of the 2013 Building Regulations, which if adopted will apply to this allocation. However, at the time of writing the GNLP awaiting examination, thus the requirement has also been included in Policy DDNP1a.

- 102 Policy DDNP1e requires the development to include pedestrian and cycle connections that link to the existing network without the need to utilise the new link road. For example, using a link via Farthing Close at the south-west and at an appropriate point onto Heywood Road on the eastern side of the site.
- 103 Figure 2 is a concept drawing for the site provided by Scott Properties in September 2021. This is indicative and subject to change but provides an illustration of how the development might be laid out. It includes an area that will be gifted to Diss Town Council for an extension to the cemetery.

POLICY DDNP1

This 8.4ha site is allocated for residential development to accommodate approximately 180 homes. The development of the expected to address the following specific matters:

- a) Three individual sites are included in this allocation and all need a coordinated approach to design, layout, landscapin, infrastructure provision and delivery. A master plan will be required to demonstrate how this will be achieved;
- b) Design will need to take into account the presence of highpressure pipeline located adjacent to the northern boundary of the site;
- c) A Transport Assessment will be required to the whole site allocation;
- d) Provision of a lipit of to conject Howood Road and Shelfanger Road;
- e) Development will be designed to include pedestrian and cycle correction that link the existing network without the need to tilise the read;
- f) Proving will need to ensure that parking provision is contained where e site boundaries, so as to ensure that the need link road remains free from parked vehicles. This is essentially the link will become an important strategic expect route around the town;
 - Deliver biodiversity net gain which includes habitat enhancement or creation to link with the nearby green orridors identified in Policy 8 and the adjacent Diss Cemetery County Wildlife Site; and
- h) The development will incorporate sustainable design and construction principles that maximise potential to achieve net zero carbon emissions and realise sustainability improvements over and above that set by Building Regulations, unless it can be demonstrated that this is not feasible.

DDNP2

Site of derelict Victorian Infant School, the Causeway, Diss

- This is a brownfield site within Diss town centre. The former infant school, Mavery House, situated on the Causeway has been empty since the mid-1980s. It was known as the 'Council School' and remembered for its outside toilets. It started transferring pupils to the new school on Fitzwalter Road in the mid-1970s and finally closed in the mid-1980s. The building is not listed but is of some heritage value, with the building identificates having significant character in the Diss Conservation Area Appraisal. It is currently derelict; part of the boundary wall has collapsed, and it has been subject to valualism and graffiti.
- 105 The SOA rates this site as amber, which means the site may be appropriate for allocation if certain issues can be resolved or constraints mitigated. It is a brown field site, with the derelict school building of some heritage merit, although not listed, some mitigation with respect to this and surrounding heritage assets will be required to ensure development is sensitive to the historic character of the architecture.
- 106 Inclusion of the site for housing was supported by 71% of respected to the DDNF survey in November 2020.

PCACY DINP2

This 0.4ha site is allowed or respential evelopment to accommodate approximately 10 hours. The development will be expected to address the following specific matters:

- a) The conschool building it one of townscape significance that will be regined. The corporated into the design and layout of the development unless clear evidence is provided that smooth is is not feasible or viable;
- b) Description of the development will need to ensure adequate space of on-site parking and amenity space;
- with adequate width for two-way traffic and maintaining the existing footway/cycleway. Any impact on community facilities will need to be mitigated; and
- d) Development will need to be sensitive to the historic character of the area.

DDNP3

Site of the existing Leisure Centre

- The current Diss Leisure Centre dates back to the old open-air swimming lido, with a roof added in the 1980s. It is owned and managed by SNC. The current site has a number of constraints that limit the leisure centre offer and a strategic plan exists to upgrade and relocate facilities within Diss. The timetable for this is currently uncertain, with the leisure sector having been significantly affected by the pandemic. However, this is understood to be a priority for SNC, who are confident it will take place during the DDNP's plan proof.
- The site is located within the built-up area of Diss and existing settlement bound fy.

 Furthermore, because of its proximity to services, good transport links and the name of surrounding development, it is felt that a high-density development is an opriate.

 Twenty homes on this site would be a density of 60 homes per hectage.
- The SOA rates this site as green, which indicates the site is appropriate or ocation. The site is located within the settlement boundary and built-up area of Diss are is adjacent to other residential and commercial uses. It is favourably located in relation to success and facilities and there are no environmental or heritage designations within or adjacent to the site. The site is of medium risk of surface water flooding and would need a water management strategy.
- Just under 50% of individuals supported allocation of the leisure patre site during the July 2020 consultation. This may have been higher had it a process that the site would only be developed once the leisure cent and moved elsewhere, rather than closed.

POLICY D. W.

This 0.31ha sitchs allowed for respential development and will accommodate approximately 200 omes. The development will be expected to meet the following specific matters:

- a) The ite win come available once the current leisure centre rovision has been relocated; and
- b) The site is gedium risk of surface water flooding, and a water anagement strategy will be required to demonstrate that the development will not result in additional runoff.

DDNP

Land West of Nelson Road and east of Station Road, Diss

111 This brownfield site was allocated for employment use in 2015 as part of the current SNLP but has not yet been developed. The promoter is now suggesting the site for residential use due to its proximity to Diss railway station. This has been agreed with South Norfolk Council and the employment allocation has not been carried forward as part of the emerging GNLP.

- 112 The site lies just east of the railway line and is surrounded by existing industrial development to the north and the south, with residential development to the east. It is within the settlement boundary, is near a range of services and employment opportunities and has good transport links, including mainline train services to Norwich and London.
- 113 Given past uses there may be some contaminated land, and careful mitigation would be necessary to manage noise from the rail line and adjoining industrial uses. Surface water flood risk is an issue on the southern part of the site and the sewerage and surface unter networks would need to be upgraded. The site is highly accessible and there would be no impact on designated heritage assets. Mitigation may be required for the new by County Wildlife Site.
- This allocation was supported by 61% of respondents to the DDNP is the sand option consultation in July 2020. Some concerns were raised by resident about the site being adjacent to the railway and fuel depot. The design of the development and its landscaping will need to reflect this to ensure adequate amenity for future residents.

POLICY DDNP4

This 0.94ha site is allocated for residential development and will accommodate approximately 25 lomes. The level of ment will be expected to address the following specific mat.

- a) Deliver walking and cytoks to Dis railway station;
- b) Subject to agreement by Chater anglia, deliver a road connection from Nelson Road, the railway station forecourt. This will also chable a one-way bus service to utilise the connection of the leson Road and Station Road.
- c) Provide proposition adscaping along the site boundary to proue adec ate amenity for residents given the proximity findustries and the railway;
- d) Assure the potential for land contamination, and manage appropriately any contamination found;
- infrastructure along Frenze Beck, including enhancement of the County Wildlife Site and adjacent land currently used for informal access;
- f) Development will incorporate opportunity to improve surface water run-off rates, particularly in the creation of new site access and egress points where there is known high surface water flood risk on adjacent roads; and
- g) Policy CS16 (or any successor policy) of the *Norfolk Minerals* and *Waste Core Strategy* (NMWCS) applies, as this site is underlain by safeguarded mineral resources.

DDNP5

Land north of Nelson Road, Diss

- 115 This site was allocated for employment uses in the SNLP and is currently subject to a planning application (2020/0478) for the erection of an extra care facility containing 77 apartments. This application was approved by SNC on 25 February 2021. Whilst this is commercial development, it is Use Class C2 (residential institutions) and therefore is considered to meet a residential need. The equivalent number of dwellings we can equate to this is 10, a ratio of 1/1.8, in accordance with national *Planning Practice Guidance* (Paragraph 035 Reference ID: 68-035-2019722) and paragraph 11 of 1/1.8 Housing Delivery Test Measurement Rule Book (MHCLG, July 2018).
- 116 This site was not included in the SOA as it has been subject to a planning opplication is considered to be committed development.

POLICY DDNP5

This 2.89 ha site is allocated for C2 use residential descapement 77 extra-care apartments for people in need of care and support

DDNP6

Land off Denmark Lane, Dig

- 117 The site was allocated (Ref DIST) in 2015 as part on the current SNLP but has not yet been developed. The principle of development is development will take plan with the DDT timeframe, which mirrors that of the GNLP.
- The SOA rates this greenfield the as amber, which means it is appropriate for allocation if certain issues can extract the instraints mitigated. Although in the parish of Roydon, the site is located within the settlement of Diss, at a reasonable distance from shops and services. The site is small nough not to threaten coalescence between Diss and Roydon, but it will be on the strategic gap identified within the DDNP. For this reason, and to protect the landscape value of the gap, a landscape buffer will be required along the western boundary of the site. The site is also just over 150m from an identified Green Corridor and well-used pedestrian and cycle route from Roydon to Diss.
- The site is possidered in the calculation of the Diss settlement housing requirement, roviding 25 homes, subject to acceptable design and layout being achieved. The density of housing on the site needs to reflect its edge of settlement location.
- 120 Given its proximity to site allocation DDNP8 in Roydon village, there could be cumulative impacts on traffic along the A1066 between Diss and Roydon, when this site is delivered. The stretch of the A1066 between Diss and Roydon is currently 40mph. The opportunity to extend the 30mph speed limit should be considered when this site comes forward for development.

POLICY DDNP6

This 1.6ha site is allocated for residential development, to accommodate approximately 25 homes. The development will be expected to address the following specific matters:

- a) Make appropriate footway improvement and provide road access from Denmark Lane without impinging on Roydon Loke, which is part of the DDNP Green Corridors and is a well-used pedestrian and cycle route from Roydon to Diss;
- b) Provide approximately 20m landscape belt to the western boundary to protect the landscape value of the strategap and to provide a soft edge to the development;
- c) Provision of open amenity play space on site to save the development and contribute to local community factors;
- d) Any provision of street lighting should be in accordance with the dark skies element of Policy 6;
- e) Development will incorporate opportunity to improve surface water run-off rates, particularly in the to aron of new site access and egress points where there is known high surface water flood risk or adjacent mads; and
- f) Policy CS16 (or any successor policy) of Norfolk Minerals and Waste Core Strate v (No WCS), as this site is underlain by safeguarded mineral appurces.

DDNP7

Land porth of Vice's Road, Diss

- This grantee wite is located to the north east of the town, within the settlement boundar and diagram to the railway line. It is currently allocated in the SNLP (Ref DIS1) 35 holds, and although not yet developed, work to progress a planning application for the site funderway.
- The SO which represents an updated assessment of the site, identified that the south eastern part of the site has dense tree cover and would not be appropriate to develop. Educes the potential development area on the site to around 0.6ha. The proximity to the railway line may also be a constraint, however, due to tree coverage along the railway and the development to the north which has been built up to the edge of the railway, this is unlikely to reduce the developable area further.
- 123 Vehicular access in the policy is required from Prince William Way, onto Frenze Hall Lane, as it was in the SNLP allocation. This is to avoid further mixing of residential and industrial

traffic, and to prevent further pressure on the junction of Vince's Road and Victoria Road. This junction already receives a considerable volume of traffic from the concentration of dwellings and commercial/industrial units that are currently served by it. It is currently a real challenge to exit Vince's Road, particularly during peak traffic hours. The Highway Authority are working on a potential improvement scheme, which is identified in the *Diss Network Improvement Strategy* (DNIS)⁷, that will improve congestion at this junction, but the scheme is not sufficiently advanced at the point of writing DDNP. Without significant improvement at this junction, the access for DDNP7 must remain onto Prince William Way/Frenze Hall Lane.

POLICY DDNP7

This 1.18ha site is allocated for residential development to accommodate approximately 10 homes. The development we expected to address the following specific matters:

- a) Trees in the southern part of the site must be retained and managed for their biodiversity and amenity value for new occupiers;
- b) New homes are located to the north of trees at a density similar to those in the adjacent residental development;
- c) Any planning application will need to be at a impanied by an arboricultural impact assument, with development proposals dependent on the cass represent of trees not supported;
- d) Deliver vehicle in access to tenze Hall Lane through Prince William Way, the adjacent busing development to the north of the site.
- e) Ensure appropriate landscaping along the boundary to yyment area;
- f) Achie connectivity with green infrastructure along Frenze Beck, including to the County Wildlife Site and adjacent land was is currently used for informal access;
- A high standard of design is expected in accordance with the Diss & District Design Code, including provision of private rardens; and
- h) Wastewater infrastructure capacity must be confirmed prior to development taking place.

⁷ Diss Network Improvement Strategy (2020)

6.4 ALLOCATIONS IN ROYDON VILLAGE

DDNP8

Land south of Roydon Primary School, Roydon



MAP 5 Allocation in Roydon vill

- This site is cure to still sed, agricultural land. It is well located, south of Roydon Primary School and with good access to local amenities including the shop, garage, village hall, put and bus stee Development in this location will further erode the gap between the village of the built-up area of Diss, which includes part of Roydon parish. The gap contdent in some detail in Section 8.1.
- 12 Ince SOA mes this site as amber, which means the site may be appropriate for allocation if certain issues can be resolved or constraints mitigated. It is within close proximity to a few services in Roydon, though the north-eastern part is closer to Diss services. There is current no access to the site, but it has road frontage on one side. The site is at medium surface water flooding, which will require mitigation. The site is part of a larger field, without a boundary to the east. There are views of the urban edge of Diss and therefore has high sensitivity to visual amenity. There are views across the site from the Old High Road across the River Waveney Valley and to the south-east and as set out above, development of the site would reduce the gap between Roydon and Diss and lead to a threat of coalescence. Landscape impact will need to be mitigated.

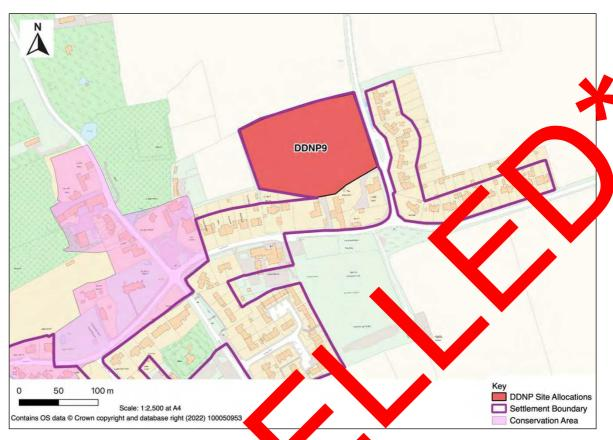
- 126 In November 2020 we consulted on five potential sites for housing development in Roydon. This site received the most support from residents and from a suitability perspective has the fewest constraints.
- Directly to the south of the site is a well-used pedestrian and cycle route between Roydon and Diss. Informally, this is known as Roydon Loke. It is a section of the disused, old A1066/Denmark Lane. Roydon Loke forms part of Roydon's ecological network (see Appendix A, Ecological Network Basemap) and is maintained by Roydon Parish Coup volunteers, with the consent of the Highway Authority.
- Given its proximity to site allocation DDNP6 on Denmark Road in Diss (including out of Roydon), there could be cumulative impacts on traffic along the A1066 between Distant Roydon, when this site is delivered. The stretch of the A1066 between its and Roydon currently 40mph. The opportunity to extend the 30mph speed limit a pull be considered when this site comes forward for development.

POLICY DDNP8

This 1.25 ha site is allocated for residential opelopment to accommodate approximately 25 mW homes. To development will be expected to address the following specific matters.

- a) Appropriate highway access it created to Old High Road taking into account the close toximal of periodic school traffic peaks;
- b) Adequate septration, in accordance with the strategic gap identified in Poly 14, is montained between the development and strategic gap readow properties;
- c) trees a hedgerow along the boundary should be retired and entired;
- d) Provising of approximately 10m landscape belt to the stern by indary to provide a soft edge to the lent.
 - Provision of pedestrian and cycle access to Roydon Loke, causing minimal disturbance to the latter due to its Green corridor status;
- f) A Landscape Management Plan must be submitted alongside any application to demonstrate how the design is fitting with an edge of village location, and ensure impacts on the wider landscape are minimized; and
- g) Where delivered, street lighting should be in accordance with Policy 6: Design.

6.5 ALLOCATION IN BURSTON



Map 6 Allocation in Burston

DDNP9

Land west of Gissing Qad, The Market Control of Control

- 129 This is a large field site liacent to the built-up area of the village, within close proximity of the bool.
- The sittle screened bethree sides by mature trees and hedgerow and runs adjacent to a green derridor protection. Policy 8. It therefore provides an opportunity to enhance the corridor group habital creation and improvement, and expectation is that a proportion on the site of the devoted to new open green space.
- The SQA rate this site as amber, which means the site may be appropriate for allocation if certail issues can be resolved or constraints mitigated. The site is adjacent to the settler int boundary and housing on the opposite side of the road. It is well related to set and character of the village. Initial highway evidence has highlighted concerns that there are potential access constraints on site, but these could be overcome through development. Also, subject to suitable footpath provision, any potential impact on the functioning of local roads could be reasonably mitigated. There are no concerns over contamination ground stability, loss of high-quality agricultural land, loss of open space nor ecology. Other constraints include possible impact to listed building and conservation

- area. Anglian Water has advised of major constraints to provision of sewerage infrastructure and substantial off-site sewerage will be required to connect foul water.
- 132 In the consultation on Issues and Options for the DDNP this site was the second most supported by residents, with just under 50% supporting its allocation within the Plan.

POLICY DDNP9

This 1.54ha site is allocated for green open space and residential development, accommodating approximately 25 homes. The development will be expected to address the following specific matters:

- Deliver new open green space, which includes habit improvement and creation that specifically enhances to function of the adjacent green corridor;
- b) The public footpath running along the north a boundary of the site is retained;
- c) Wastewater infrastructure capacity must be confined, prior to development taking place
- d) Sufficient landscaping to ensure no impa on the Grade II listed Manor House Fare, and
- e) To include a mix of homes, such includes some single-storey.

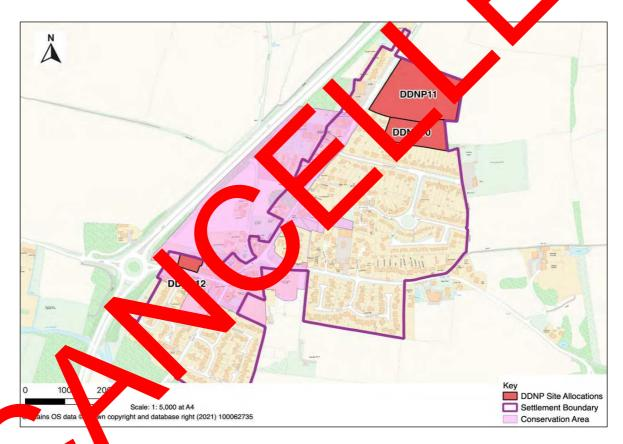


6.6 ALLOCATIONS IN SCOLE

DDNP10

Flowerdew Meadow, Scole

- 133 This site could be seen as an extension to an adjacent, recent development for 11 home
- Part of the site is already allocated in the SNLP (Ref SCO1) for 15 dwellings. This allocation carries that site forward, but to deliver 25 new dwellings at a slightly higher density which is reflective of the local character.
- 135 This is a large greenfield site that is well related to services and character of the village. Input from highways has indicated that there are potential access constraints, by these could be overcome through development. There are no concerns over contaminating ground stability, loss of open space or landscape character. There is a number of constraints, but these may be possible to mitigate.



MAP 7 locations in Scole

- 136 ce was supported by almost 70% of respondents to the Issues and Options consultation in June 2020.
- 137 Preference is for vehicular access to be achieved through the adjacent allocation DDNP11, which will address community concerns about the impact the development may have on existing residents of adjacent housing. The vehicular access road through adjacent housing is fairly narrow and has an unadopted status nearest the boundary with DDNP10.

Should this not be feasible, due to timings of the allocations coming forward or otherwise, expectation is that provision will be made for a vehicular link between the two allocations and a Construction Management Plan that sets out how impacts on existing residents will be minimised during the construction phase.

POLICY DDNP10

This 1ha site is allocated for residential development, accommodating approximately 25 new homes. The development will be expected to address the following specific matters:

- a) Vehicular access onto Norwich Road will be delivered through the allocated site DDNP10, unless satisfactor demonstrated this is unfeasible. Where this is the case, expectation remains that vehicular access will be proved to the boundary with DDNP10 (land east of Norwich Road which enables connectivity between the transites; and
- b) A Construction Management Plan is required a part of the planning application to demonstrate how the imports construction traffic on existing residents of Flowerds with Meadow will be mitigated.

DDNP11

Land east of Norwich Road, Scole

- 138 This site is adjacent to the existing settlement boundary of Scole, within close proximity to the primary school and ther tage services. It will extend the existing built-up area northwards along Norwich Red.
- Originally a much open in size, was promoted by the landowner for 130 new homes. The SOA four this to be suitable for growth, subject to mitigation in relation to noise, he and sun e water.
- The SOA races this cross amber, which means that the site may be appropriate for allocation if the rain issues can be resolved, or constraints mitigated. Due to the proximity of the A140 to ffic noise is audible on the site. So, subject to a noise impact assessment, attenuation must sures may be required. Also, the site is at medium risk of surface water flooding at mitigation is required if developed. The site is adjacent to a Grade II listed wilding a contains no identifiable landscape features. It is suitable subject to establishing an appropriate access and mitigation with respect to heritage, noise, surface water flooding.
- 141 Development of 50 homes at DDNP11 will support delivery of highway infrastructure that is important to the community, including a new crossing point for the school and traffic calming measures along Norwich Road. The site will also enable vehicular traffic to access DDNP10 without going through an existing residential area.

- 142 The level of development being delivered here will result in additional Community Infrastructure Levy funding, which the community would like to use to fund a new accessible footway/cycle link between Scole and Diss. This is identified as link M on the Walking and Cycling Network (Policy 10, Map 19).
- During the issues and options consultation in November 2020 the larger version of this site, for 130 homes, was supported by 30% of respondents.

POLICY DDNP11

This 2.6ha site is allocated for residential development, accommodating approximately 50 new homes. The development will be expected to address the following specific matters:

- a) Include a heritage statement which sets out how development will mitigate any impacts on nearby list buildings, including High House, which is located within the vicinity of the site;
- b) Undertake a noise impact assessment and in Jemen's oise attenuation measures as required;
- c) Deliver traffic calming measures along Norwick Road, including a new pedestrian crossing point to me primary school; and
- d) Provide vehicular access to the site boundary with DDNP9 (Flowerdew North W) where enables connectivity between the two sites.

DDNP12

Former Scole Tigme ite, Diss Road, Scole

- This site is located a see to the village centre, adjacent to the Conservation Area. It is a brown place current the location of a garage and vehicle repair business, which intends relegate smaller site. It is surrounded by other residential dwelling, some toric in reir character, others more modern.
 - 45 This site was not considered in the SOA as has been subject to a planning application and is considered to be committed development.
- In 2020 Jutline permission (application ref. 2020/1236) was granted for demolition of the age garage workshop buildings and construction of 6 dwellings.

POLICY DDNP12

This 0.2ha site is allocated for residential development, for 6 homes in accordance with outline planning permission 2020/1236.

6.7 ALLOCATIONS IN BROME & OAKLEY

- 147 The DDNP makes two allocations in Brome & Oakley. The Plan also reintroduces settlement boundaries, which were removed in 2008 when the Mid Suffolk's Core Strategy (MSCS) was adopted. The boundaries broadly align with those presented in the Regulation 19 version of the JLP, which has since been split into two parts. Part 1 will contain all strategic policies and development management policies, with current settlement boundaries saved from the adopted MSCS. In the case of Brome and Oakley this effectively leaves them without settlement boundaries and the DDNP may the effore recreate them.
- 148 The new DDNP allocations are included within the defined settlement boundaries Maps 8 and 9 and in the *Parish Allocation and Asset Maps*. Anything out ide of the defined boundaries is considered countryside.



Map 8 The ettlement boundary in Brome

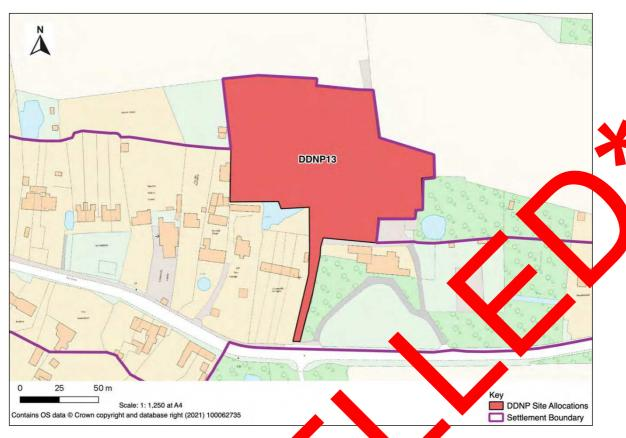


Map 9 The settlement boundary in Oakley

DDNP13

Land north-west of Ivy ouse, Brome

- 149 This site currently consists of a redundant armyard and farm buildings. There is an existing planning application of the site or conversion of one of the barns into a dwelling. This is included within the allocation with a view to the site being developed/dex. The substitute of the site being developed.
- 150 The SOA rates this lite as amber, which means the site may be appropriate for allocation if certure rues can be resolved or constraints mitigated. The site is at medium risk of surface rater and ling and therefore mitigation would be required if developed. Although the site is adjacent to the settlement, it is not close to local services. Any development would need to be sympathetic to nearby heritage assets.
 - Of the four tential sites in Brome & Oakley put to public consultation in November, this received the greatest support, with just under 40% of respondents supporting its inclusion in the Plan. Of the concerns raised, the most common was related to the potential impact on nearby historic buildings.
- The sites allocated in Brome & Oakley are not likely to have a significant impact on capacity at the catchment schools. as they are each under 10 dwellings. Suffolk County Council indicates that the emerging JLP growth has already been accounted for and both primary and secondary schools are forecast to exceed 95% capacity. Two schools will need to expand to accommodate this, which is in existing infrastructure plans.



MAP 10 Allocation in Brome

POUCY ONP17

This 0.61ha site is all lated for respential development, accommodating approximately 9 homes. Development will be expected to add as the Nowing specific matters:

- a) Arlequate high ray access can be established onto The Street or
- b) Design sensitive and in keeping with nearby heritage assets;
- c) size on he site may make it difficult to deliver biodiversity at gain onsite. Where this is the case, creation or improvement to habitat in the green corridors identified in Policy 5 can be delivered;
- d) Include a heritage statement which sets out how the development will mitigate any impacts on nearby listed buildings, including but not limited to Ivy House, Cornwallis Cottages, The Old Post Office, the Magnolias and 1 and 2 the Street, which are located within the vicinity of the site; and
- e) Programme of archaeological investigation will be secured prior to development commencing, given the potential recorded in the Historic Environment Record.

DDNP14

Land south of the B1118, Lower Oakley



Map 11 Allocation in Oakley

- This site is next to the built— area of Oakley profiled been included in the submission version of the JLP, where it is as shown as an allocation for 5 homes. During Examination, however, consideration of the settlement hierarchy and site allocations was deferred to a future date, thus leaving the Date free of create this allocation and the settlement boundary in the meantime.
- The SOA rates to Site at which means it may be appropriate for allocation if certain issues can be resolved or constraints mitigated. The site is gently sloping and forms and fithe rollin valley landscape, it is adjacent to existing development, including the Grave II list the Yeaver's Cottage. Development would need to be subject to sympathy in resign, minimising the impact on the heritage asset and its setting.

POLICY DDNP14

This 0.15ha site is allocated for residential development, accommodating approximately 3 homes. Development will be required to address the following specific matters:

 Set out in a heritage statement how the development will mitigate any impacts on the nearby Grade II listed Weaver's Cottage, with this to include a buffer along the eastern boundary of the site; and b) Programme of archaeological investigation will be secured prior to development commencing, given the potential recorded in the Historic Environment Record.



6.8 ALLOCATIONS IN PALGRAVE

155 The DDNP is not making any allocations in Palgrave but does revise the current settlement boundary defined in the MSLP. The settlement boundary defined in Map reflects recent development and aligns with the boundary presented of the Reculation 1 version of the JLP. The JLP has since been proposed to be split into two parts the settlement boundaries shown in Part 1 will be those used in the 1998 MSL as amounded by the 2008 MSCS. The later proposed JLP Part 2 will review existing settlement boundaries.



Map __ The settlement boundary in Palgrave

6.9 ALLOCATIONS IN STUSTON

156 The DDNP is not making any allocations in Stuston but does reintroduce a settlement boundary, which was removed in 2008 when the MSCS was adopted. The boundaries align with those presented in the Regulation 19 version of the JLP, which has since been proposed to be split into two parts. Part 1 is proposed to contain the majority of strategic policies and development management policies, with current settlement boundaries saved from the 1998 MSLP, as amended by the 2008 MSCS. This effectively leaves Stuston without a settlement boundary.



Map 13 The settleme boundary in Stuston



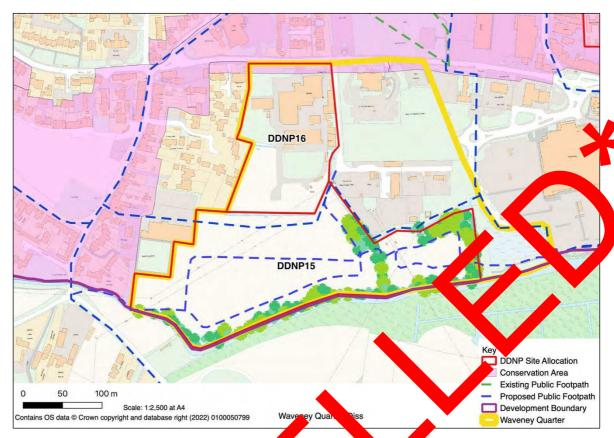
6.10 REGENERATION OF THE WAVENEY QUARTER, DISS

- An essential element of the Plan is to promote regeneration of the south side of Park Road, establishing a new 'Waveney Quarter' along the River Waveney. The vision is to enhance the attractiveness of both this area and the town centre, creating a multifunctional green space that connects the town with the river valley.
- Development in this area will include improved green infrastructure, leisure facilities and some enabling housing development.
- There will be a new riverside walk and enhanced connectivity from the Diss Park of Mere. It is also the preferred location for the new and improved Diss Leisure Cene.
- 160 Regeneration of this area of Diss is a longstanding ambition that is yet to be realised despite previous allocations. A strong case for leisure and retail, in this central location, rather than housing, remains. There are relatively few alternative site to accommodate these uses in a way that enables a thriving market town a key element, the vision or this Neighbourhood Plan. The principle of development in this location is an adversablished as the allocations have been brought forward from the SNLP

POLICY 2 – Regeneration of the Waveney Carter

Proposals for development within the Wateney or ter of Diss should contribute towards it becoming focal point for lessure and recreation. The growth of lessure accommunal facilities in this area is promoted.

- a) Given its prox mity to the Fiver Waveney corridor opportunities could be taken to enhance biodiversity and strengths reconscious networks. Creative and innovative design that is sensing to its accation near to the riverside and rection A as will be expected.
- b) Proposals that strengthen connectivity between this area and the town centre will be considered favourably. Opportunities and the permeability of pedestrian and cycle links within the Waveney Quarter are encouraged. All development will be expected to integrate well with the surrounding network of pedestrian and cycle links.
- c) Sensitive residential development that is proportionate to the area will be permitted.
- d) This area is underlain by safeguarded mineral resources therefore Policy CS16 (or any successor policy) of the Norfolk Minerals and Waste Core Strategy (NMWCS) applies to planning proposals.



Map 14 Waveney Quarter – allocations south gark Road

161 Two sites are allocated to support regarder of the Waveney Quarter:

SITE REF	SITE		ALLOCATEL O	APPROXIMATE SIZE (HA)	NO. OF HOMES
DDNP15	Land off Park Roa Dige		Open ace and resential	4.6	10
DDNP16	Feather Mills 5 P Road	ark	Leis Centre and residential	2.21	12

Land of Park new Diss

- 16 The allocation comprises a site allocated in the SNLP. The principle of development is already accorded, and it is expected that development will take place within the DDNP timefrace, which mirrors that of the emerging GNLP.
- This all cation is central to the vision for this part of Diss, with the key focus on improving only, green space and links with the river valley. Its development is a key component of enhancing the leisure offer in Diss and creating a more attractive link between the town and the river valley.
- A certain amount of enabling housing growth is considered acceptable, though more may be accommodated subject to sensitive design and layout being achieved that takes account of the proximity to the River Waveney and Conservation Area.

The site is located on the A1066 Park Road, the main east-west road through Diss. Pedestrian access across Park Road to/from the town centre on the existing crossing needs improvement, as crossing safely can be difficult due to the volume of traffic.

POLICY DDNP15

This 4.6ha site is allocated for leisure, open space and residential development, accommodating approximately 10 homes. The development will be expected to address the following specific matters:

- a) Scheme design must be sensitive to the adjacent Conservation Area and River Waveney with any built development element delivered as far away as possible from the river corridor.
- b) It must deliver an area of open space and habitat impresement for local wildlife. This should enhance the function of the adjacent green corridor and buffer the river corridor;
- c) Facilitate the provision of a riverside walk to the existing riverside walk which currently runs past both Morisons and Tesco and connects to 'The Lows' leading to Palgrav
- d) Expand provision of the footway/cycle bay across the ske frontage;
- e) Include connectivity betwee DDNP15 and L 16;
- f) The homes must be located in Flora Zone 1 (taking into account reprofiling of the site) must be rell related to existing development and closely related the related to exist other (isolated properties will not be permitted). These homes must be designed and site (sensitively to reflect their position in the river valley and profimity to the Conservation Area;
- g) Development will incorporate opportunities to improve surface was a self-rate particularly in the creation of new site access and egress points where there is known high surface water flood risk on adjacent roads; and
- water frastructure capacity must be confirmed prior to develop. It taking place;
- i) reasures are in place to mitigate against noise emitted from adjacent electricity substation; and
- Policy CS16 (or any successor policy) of the Norfolk Minerals and Waste Core Strategy (NMWCS) applies, as this site is underlain by safeguarded mineral resources.

The adjacent allocation, DDNP16, is the preferred site for the new Diss Leisure Centre. If the Diss Leisure Centre is relocated elsewhere, other commercial, business and service uses as defined within Class E of the *Use Classes Order 1987 (as amended)* would be acceptable on this site.



DDNP16

The Feather Mills Site, Park Road, Diss

- 166 This is the preferred site for the new Diss Leisure Centre. It is highly sustainable as it is within close proximity to the town centre, good walking and cycling links (including the new riverside) and the bus station.
- The allocation is adjacent to DDNP15 above and is an important part of delivering the vision for the Waveney Quarter. It is adjacent to the Conservation Area and Diss Port the Mere lies just a short distance away. The site also lies nearby Morrisons systemarket, an electricity sub-station and the town centre.
- 168 It is on the A1066 Park Road, the main east-west road through Diss. Per strian a less across Park Road to/from the town centre on the existing crossing meds improvem as crossing the road safely can be difficult due to the volume of the sic.
- Given its sensitive location adjacent to the Conservation Area, development promosals will need to pay particular attention to design. This site was allocated in STAP and is carried forward in the DDNP.

POLICY DENP16

This land amounting to some 2.20 a is allocated for a sure and housing, with any housing only constituting a small (no may than 25% of the area) proportion of the site. The developer of the site will be required to address the following small is max as:

- a) This is the preferred site for the W Diss Leisure Centre
- b) Any resident uses must be concentrated along the western bounds (ad) cent to existing housing);
- c) Scheme de yn me. ensitive to the adjacent Conservation Area
- d) Polic access owed through the site to DDNP15;
- e) Imprograments must be made to the existing pedestrian crossing on the A106 Park Road;
- f) onto tion made towards green infrastructure provision at DDNP15 (including habitat creation along the River Waveney);
- Potential for contamination on the site must be assessed (and managed appropriately if any contamination found);
- h) Impacts on TPO trees on Park Road are avoided;
- i) Measures to be in place to mitigate against noise emitted from the adjacent electricity substation; and
- j) Policy CS16 (or any successor policy) of the Norfolk Minerals and Waste Core Strategy (NMWCS) applies, as this site is underlain by safeguarded mineral resources.

6.11 EMPLOYMENT GROWTH

170 There is a concentration of commercial and industrial businesses to the east of the Diss town centre, located either side of the railway line. There is a wide range of employers.



Map 15 Employment allocation north of Diss Busines Park

171 This employment allocation, brough a ward from the SNLP. The land is yet to be developed but the rinciple has been accepted and it is expected that development will take place within the DDNP time.

DDNP

Land at Salar Lane (north of Diss Business Park), Diss

POLICY DDNP17

This 4.22ha site is allocated for employment uses in Classes B2 and B8. The development will be expected to address the following specific matters:

- a) Development is restricted to use Classes B2 B8;
- b) Provide walking and cycling links along the western boundary of the site in accordance with the DDNP cycle network (Map

- 18), to enhance footway and cycle links to the town centre and railway centre;
- c) Take account of the constraints caused by a gas pipeline within the northern part of the site;
- d) Provide appropriate landscaping to the eastern boundary and retain trees along the northern and southern boundaries of the site;
- e) Protect the adjacent County Wildlife Site to the east from unacceptable impacts by implementing an effective ecological buffer;
- f) Contribute towards protection and enhancement of green infrastructure, in particular that along Frenze Beck, is adding enhancement of the County Wildlife Site and adjacent land currently used for informal access. All green infrastructure should be integrated with that of surrounding sites;
- g) Confirm wastewater infrastructure capacity before any development takes place;
- h) Policy CS16 (or any successor policy) of the No folk Molerals and Waste Core Strategy (NMV CS), as this site of derlain by safeguarded mineral resources.

Diss Beiness Park, Hopper Way, Diss

172 Discrete siness Park is located a short distance from the town centre, near to the railway station. It was allocated in the SNLP and has mostly been developed. It includes the Diss Business Hub, which provides meeting and conference facilities as well as office space for small businesses.



MAP 16 Diss Business Park

POLICY 3 - Des Masines Park

Development or rede elopment at Dissussiness Park will need to meet the following:

- a) Development is estricted uses B2 (General Industry), B8 (Storage and Distribution), E(g) (Offices, Research and Processes) and other appropriate end byment and development;
- h) Any de lopment proposals will need to take a coordinated proach the delivery of footway/cycle infrastructure with the action;
 - Protect and enhance the function of the nearby Green Corridor (see Map 17) and Frenze Beck County Wildlife Site, demonstrating how any significant harm to wildlife using this will be mitigated to accord with Policy 8: Green Corridors and Biodiversity Enhancement.
- d) Policy CS16 (or any successor policy) of the Norfolk Minerals and Waste Core Strategy (NMWCS), as this site is underlain by safeguarded mineral resources.

6.12 Housing Mix

- 173 Paragraph 61 of the NPPF requires plans to have policies that meet the housing needs of different demographic groups, such as older people, people with disabilities, self-builders, people wishing to rent and families.
- 174 Policy 4 in the *Joint Core Strategy* for Broadland, Norwich and South Norfolk (JCS) requires developments to comprise a mix of housing to meet the needs of the area. Policy 3.1 of the SNLP sets out that, "All housing proposals should help contribute to a range dwelling type and bed spaces to meet the requirements of different household, as identified through the current Strategic Housing Market Assessment."
- 175 Policy CS9 in the MSCS requires proposals to provide a mix of housing to neet a grent needs.
- Looking at the evidence shown in the HNA, it suggests that the housing profile of the Plan area is different from that in much of South Norfolk and Mid Suffolk, an proportion profile of the Plan area is different from that in much of South Norfolk and Mid Suffolk, an proportion profile of the Plan area is different from that in much of South Norfolk and Mid Suffolk, an proportion profile of the Plan area is different from that in much of South Norfolk and Mid Suffolk, an proportion profile of the Plan area is different from that in much of South Norfolk and Mid Suffolk, and proportion profile of the Plan area is different from that in much of South Norfolk and Mid Suffolk, and proportion profile of the Plan area is different from that in much of South Norfolk and Mid Suffolk, and proportion profile of the Plan area is different from that in much of South Norfolk and Mid Suffolk, and proportion profile of the Plan area is different from that in much of South Norfolk and Mid Suffolk, and proportion profile of the Plan area is different from the Plan area is different from
- The age profile is broadly similar to that of South Norfolk, cough there is a slightly higher proportion of older people, and this is increasing over time. By 2036, people aged over 65 will be the single largest group in South Norfolkand Mid Suffolk. The existing housing stock of smaller dwellings would appear to onter well for this, enabling older people to downsize their homes if they so wish. On the other hand, there is a large and increasing proportion of families with non-dependent children, which could indicate difficulties experienced by younger people in buy, alongly or remaining in the area, which perhaps indicates a need for additional and for dwellings to delip younger adults get on the housing ladder.
- Analysis completed as part of the HNA in cates that the housing stock could usefully include proportionate few properties ith two bedrooms and four or more bedrooms, and more presented in the bedroom or three bedrooms.
- 179 There is also a prificant new for many new homes to be available to rent to cater for new households lationar parand legislation also aim to support people wishing to build their own homes.
- 180 Further analysis provided in the *Evidence Base* that accompanies this Plan. Earlier consultations of uncompanies across the area for a housing mix policy to meet local ed as rejected in the HNA, including homes for rent and support for self-builders.

POLICY 4 - Housing Mix

All new residential development proposals should provide a mix of housing types and sizes or show that they are meeting specific housing needs. In particular, proposals should demonstrate that they are:

- a) Supporting the need for one and three bedroomed homes;
- b) Helping to meet the needs of an ageing population by including housing that is suitable for older people; and

- c) Providing housing that is suitable for younger people, enabling them to have a home of their own.
- d) This applies to all housing on an application site taken as a whole, including both open-market and affordable housing combined. This will need to be met unless a different mix is fully justified on the grounds of viability or evidence of local housing need.
- e) Support will be given for smaller 2 and 3 bedroomed homes that are adaptable (built to optional M4(2) standards), to meet the needs of the ageing population, without excluding the needs of the younger buyers and families.
- f) Proposals for homes to be built for private rent will be supported.
- g) Proposals that would make a proportion of serviced chelling plots available for sale to self-builders or custom builder will be supported where in compliance with other policies in De NP Major residential developments will be expected to provide 5% self or custom build properties on site through the provision of serviced plots unless this can be satisfactorily demonstrated to be unfeasible. Once completed and vailable for development, the serviced plots should be varketed by a period of not less than 12 months. If following this period are suche 64 serviced plots remain unsold the may be built out by the developer.
- Although a mix of housing as so out in Police 4 will be expected, it is recognised that with building conversions it must no the possible to meet the size requirements as it could be constrained by the existing a ilding. Furthermore, some proposals will primarily aim to provide for carticular a using need rather than a mix. All proposals should have due regard to the last HNA.



6.13 AFFORDABLE HOUSING

- The NPPF and the PPG set out a national policy approach to affordable housing, including the need to increase the availability of affordable homes to buy, such as discounted openmarket houses. Policy 4 in the JCS sets out the affordable housing requirements for housing proposals, whereby the percentage varies according to the size of the development. It also sets out a tenure split of approximately 85% social rented and 15% intermediate/shared ownership tenures. The emerging GNLP requires 33% of major residential developments to be for affordable homes, and has no set tenure split.
- 183 The JLP and the MSLP 2006 Alteration set out that a contribution of 35% afficiable housing will be required on sites of ten or more dwellings or 0.5ha or more. Proposals for new affordable housing will be expected to have regard to the mix and type of housing needs identified in the most relevant district needs assessment expense.
- 184 Rural Exception Sites, which are small sites used for affordable housing, perpetury where sites would not normally be used for housing, such as outside of the settlement boundary, are also covered in the NPPF. Policy DM3.2 in the SNLP sets out the settlement supporting affordable housing on Rural Exception Sites to must local need. The MSLP 2006 Alteration also covers Rural Exception Sites.
- There is currently a new government strategy for circs Homes', which are only available fo people buying their first home, with a primum or point of 50% below full market value. After the discount is applied the critial sale price is a not exceed £250,000. First Homes will be subject to legal restrictions entering discount is retained for future occupants and to stop the allowance of resing or suppletting. There is a national requirement that First Homes make up 25% cafe redable housing provision on development sites.
- 186 The HNA indicates that the a fordable housing, which comes forward as a percentage of the larger allocated site show focus a Social Rent tenure, but there is also a need for more Shared Ownership provision.
- The overall affordable housing need extends beyond Diss and District, and so needs to be covered by the local plans.
- Given the water policy amework, the DDNP does not need a separate policy on Rural Exceptic. Site as a sis adequately covered in the local plans and NPPF. The local plans will also do at the percentage requirement of affordable housing as part of larger residential evelopments. It would be useful to have a policy that reflects local need as shown the HNA where this is different to the need across the districts. This can then be used by outh Norfolk and Mid Suffolk Council when negotiating with developers. There is a bit level of support for this approach across the DDNP area.
- The comparison of tenures within the district council areas as a whole and those in the DDNP area strongly suggests that homes in Diss and surrounding villages are less affordable than those throughout the wider area, with local affordability expected to worsen. This is a particular issue for those on lower incomes who are priced out of any form of home of their own, even Affordable Rent properties. Future rental provision should therefore focus on Social Rent where possible. For those on average incomes,

- gaining access to affordable home ownership through discounted homes will likely need a greater discount compared to the wider area.
- 190 The evidence also suggests that the affordable housing need is generally for smaller dwellings of three bedrooms or less as with the districts as a whole, but there is a much higher need for affordable one-bedroom properties compared to the district average.
- 191 Realistically, most of the new affordable homes will be delivered in Diss. South Norfolk Council will use a 'cascade' such that people who live locally or with a local connection get first refusal. This only applies to housing for rent, not affordable routes to owner such as those discounted off the market value. Any homes left will then be offere more widely across the district.
- However, the convention is that until the homes have been offered to people elsewhere in South Norfolk, they will not be offered to people in the neighbouring viid Suffolk parishes as they are in a different district, despite being close and being part of the same Neighbourhood Plan. There is local support for having a policy that encourages South Norfolk Council to include the Mid Suffolk parishes in its cascade. This, however, it not strictly a planning issue and so this is reflected in COMMUNITA CTION 1.

POLICY 5 - Affordate Housing

The relatively high need for Social cent homes withe reighbourhood Plan area will need to be a sign cant consideration when negotiating and agreeing the tenure mix for the condable bousing. Future provision should focus out that Ren rather can other Affordable Rented housing where possible.

Provision will also need to ensure a sufficient supply of smaller dwellings, notably one edroome dwellings.

Shared Ownership could be preferred over discounted homes for sale. When the latter provided, the discount required will need to take into a point the provided of the DDNP area.

- The LPAs should have regard to the latest HNA when negotiating and agreeing the tenure mix of new all ordable housing provision.
- The housing number or site area threshold that triggers the need for affordable housing to be provided is set out in national planning policy and guidance, and the proportion of omes the need to be provided as affordable homes, once this is triggered, is currently contained in the local plan, and so there is no need to have anything on those aspects in a DDNP policy.
- 195 However, the HNA is useful evidence reflecting local need and this can be used when deciding on the type of affordable housing needed on any site.

COMMUNITY ACTION 1 - Affordable Housing Cascade

The DDNP supports the inclusion of the Mid Suffolk parishes of Brome & Oakley, Palgrave and Stuston in South Norfolk Council's affordable housing cascade when this is next reviewed by South Norfolk Council.



196 It is recommended that cascade criteria used by South Norfolk Council where coviding affordable housing for rent to people is reviewed as follows:

People who apply for affordable housing to rent in Diss are prioritised (by Social Norfolk Council) according to a cascade system. If this include the Midsuffolk parishes it could look like this:

- Residents of Diss who have lived in Diss for a total of at least 3 the last 10 years;
- Former residents of Diss who lived in Diss for at least of the Lat 10 years;
- Residents of Diss who have lived in tiss of e adjacent parishes for the last 3 years or more;
- People working in Diss and was have the so for the last year or more for at least 10 hours each week.
- Residents of the adjoinant parishes who know lived in one or more of those parishes (or lives) for the late 3 years or more;
- Residents of kess when have lived Diss for less than 3 years;
- Residents of the place. Parities who have lived in those parishes (or Diss) follows than 3 pars;
- Resident of the Iving Jolk parishes of Palgrave, Stuston and Brome & Oakley;
- the idents South Norfolk;
- A v e ler person.
- Where afficiable housing provision is made under the DDNP in a parish other than Diss, then the same conditions of preference shall apply as above with regard to that parish, ie the wor 'Diss' is replaced, for example, by 'Roydon'.
- This Lowever, will be a decision in due course for South Norfolk Council, which will need to come to a view bearing in mind many other considerations

6.14 DESIGN



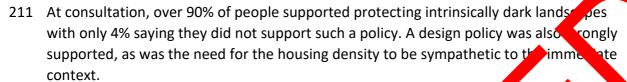
FIGURE 3 AECOM's Design Code document (DDDC) proceed for the DNP. It is one of the many submission documents that are available view on www. hp.inf

- 199 Chapter 12 of the NPPF requires plans to have design policies that have community support and pick up the defining characteristics and historic character of the area. Design covers not just appearance but how plans functions. National policy encourages innovative design with high leads of sustainability. Housing density is a key part of design. Paragraphs 122-12 for the accourage low densities as a poor use of land, but densities also need to be in keeping with the local character, and so this is often a balance.
- Policy 2 of the JCS III mates high quality design, including having due regard to the use of traditional nuturals, the setting, historic character, and landscape. Policy CS3 of the MSCS also cours this. Policy DM3.8 of the SNLP includes a number of design considerations, including sustainable access, internal space standards, complementing and integrating with the local area, high quality, locally distinctive, master planning for trage developments, respecting local landscape, reducing crime and anti-social behaviour, landscaping and retaining important existing natural features, and providing parking spaces which do not dominate the street scene.
- 201 Important as these are, they are quite general considerations. Good design will vary between places because of the different local characters, and so it is important to consider the local context. SNC has its own detailed Design Codes in its 2012 *Place*

- *Making Guide*, which is a Supplementary Planning Document (SPD). This has a whole section on the key characteristics of Diss, as well as traditional designs and materials used in South Norfolk.
- The DDNP area has a considerable history. This area around the Waveney Valley was one of the first to be settled and by Roman times it had been extensively settled, a general trend which continued onward from the early mediaeval period. The area, therefore, has a large number of listed buildings, as well as wider key areas such as the conservations areas in Diss, Palgrave and Scole and Burston. Listed buildings and the Conservation freas already have protection, whilst identifying Non-Designated Heritage Assets (NP A) is covered in Section 12: Protection Policy Historic Environment. Design will ged to be especially sympathetic in the vicinity of heritage assets.
- Good design is, however, about far more than preserving our history the *Diss and Nistric Design Code* (DDDC) has been developed by AECOM for the DDNF at describes the character and design of the area, both historic and more modern, an ait wariety across the area. It also sets out how good design can preserve and enhance the local granacter and how it functions. So, whilst Diss is characterised as a sumpact market train, especially towards the town centre, the rural part of the Plan area is proceful in its character, with a pattern of small villages set within the agricultural landscape. Further evelopment in the villages could erode this character if not planned and designed sentitively.
- The DDDC will be a valuable tool in securing context usiven, his requality developments. The immediate context is important. Use erstanding the preares of a site and its setting is essential. For example, the village great in Broaton has a very distinctive character, as do the Conservation Areas mentioned earlier revelopment in and around such places will need to avoid harming the character.
- The philosophy behind the uidelines is to the existing built environment, should be viewed in isolation.
- It is not only about builtings, be how the eets, spaces and buildings work together to create a place that people contito live in, visit and care for. When dealing with small infill and building are satisfication must be informed by the wider context, considering not only the immediate neighbouring buildings but also the townscape and landscape of the wider of the
- The local patter that reets and spaces, building traditions, materials and ecology should all help traditions the character and identity of a development, recognising that new building technologies are capable of delivering acceptable built forms and may sometimes a more efficient.
 - The corcultations revealed a degree of concern with the loss of dark skies with more street ighting as housing developments have been delivered. The NPPF states that planning policies and conditions should "limit the impact of light pollution from artificial light on local amenity, intrinsically dark landscapes and nature conservation". This is supported by National Planning Policy Guidance on Light Pollution which explains how light pollution considerations should be applied in planning decision-taking.

⁸ South Norfolk Place Making Guide

- 209 Diss town centre, with its streetlighting and night-time economy falls into one of the brightest categories, with light effects spilling out beyond the settlement. Some parts of Brome & Oakley, Burston & Shimpling, Palgrave and Stuston, which are much more rural in their character, have some of the darkest skies.
- Darkness at night is one of the key characteristics that distinguish rural and urban areas. Security lights, floodlights and street lights all break into darkness and create a veil of light across the night sky. There is increasing awareness of the impact that light pollution can have on wildlife.



During the consultations there was support for housing densities on the weap perment in the villages reflecting the more rural open nature, so not being too densited urban

POLICY 6 - Design

New development within Diss and District that demonstrate highquality design will be supported. High quality design is defined by:

- a) Being sensitive to defining ocal characteration and materials, reinforcing kerd distinctiveness. Manning applications will be expectable demonstrate an understanding of Sea, design tharacter and density, drawing on the latest disign codes. For hour developments expected to have a significant impact on the townscape or landscape, this hould be in the form of site-specific design codes and laster this:
- b) Polivering deconstrable net biodiversity gain to meet st. Mory and ents and, where appropriate, linkages to Gree. Sorridors (Policy 8);
- Ensuring tood quality and safe access for people walking a ling, including creating safe linkages to existing walking and cycling networks and provision of safe and secure cycle storage, in accordance with adopted cycle parking standards;
- d) Avoiding external lighting (including street lighting) in or adjacent to areas of intrinsically dark landscapes. Where any proposed external lighting cannot be avoided it must be justified as having over-riding benefits and designed and operated so as to minimize any adverse impact on dark skies, landscape and wildlife. Likely light spill from within buildings will be minimized through good design;
- e) Residential developments having a housing density that

- makes an efficient use of land whilst responding sensitively and sympathetically to the local character in the immediate area, with this being especially important on the edges of the villages and the transition to open countryside; and
- f) Housing density outside of Diss should aim to achieve 25 dwellings per hectare, which is in keeping with the prevailing rural character of the area, unless it can be demonstrated that this significantly harms viability or is at odds with the local character of the immediate area.
- g) Securing high density residential development in and around Diss town centre.
- h) All new development will be expected to demonstrate that it is minimizing energy consumption by means of yout, orientation, massing and landscaping.
- i) In all cases, an exceptional standard of design will we have significantly in favour of proposals, especially in terms of high standards of energy efficiency. Design of poor quality will not be supported.
- j) Reference should be made to the Diss & District of gn Code at all stages of the decision making process.
- Proposals should have full regard to the DDDC pecifically and SNC's *Place Making Guide* generally, as well as any national design wites and other guidance such as the national *Manual for Streets* ⁹ and 'Security Design police nitiative¹⁰.
- 214 Site specific design codes for major developmed will be proportionate to the size of the site and should be drawn up through compunity engagement. They should not be too specific, so they should not specify supply rs for example, and the code should be used to set broad parameters for the site. The focus on place-making rather than architectural features.
- Intrinsically dark indscapes are those entirely, or largely, uninterrupted by artificial light. For the purpose of the DDNP, an intrinsically dark landscape is considered to be those areas where availing that is below 0.5 Nw/cm²/sr, as shown in the *Evidence Base*
- It is of plane importance that new development relates well to the landscape setting and character of the existing settlement, and in particular the immediate area around the development. Analysis of current housing density in the area shows how widely it varies. The Cercus built-up-area reports data¹¹ suggest that Stuston has a very low density of around dwellings per hectare, Scole and Burston are around 11, whilst Diss is higher.

 Lensities in the rural villages are indeed very low, and development with such low densities would likely not meet the national requirement to make the best use of land. A

⁹ Manual for Streets

¹⁰ Secured by Design

¹¹ These are all likely to be slight under-estimates because of the way the boundaries around the built-up-areas are drawn

compromise that delivers a higher density is needed, but not so high as to be out-of-keeping with the location. Design is critical and should allow dwellings to be comfortably accommodated, appropriate to their scale and setting.

217 Section 7.4 shows the walking and cycling network for the area, much of which still needs to be implemented through targeted improvements. Developments will, where reasonable, be expected to ensure safe access to this network and implement parts of it (see also Policy 10: Walking and Cycling Network). Consideration of the Green Infrastructure Network and its delivery is covered by Policy 8.

Design is a wide-ranging concept, and includes many other considerations, such avoiding settlements joining up (often called coalescence) and retaining key important views. These have been covered separately in other policies within this Plant



7 GROWTH AND INFRASTRUCTURE POLICIES

- The housing growth set out in Section 6 will need to be delivered in a way that is sustainable. Up to a point this needs to be considered for each site, such as the creation of habitat on site, and providing access for pedestrians and cyclists (see Policy 6: Design) Policy 1: Scale and Location of Housing Growth also sets out some site-specific improvements, such as the link road for site 1a north of the cemetery in Diss. However, there is also a need to consider the sites in combination and in a wider context. For example, the benefits of providing localised improvements for cycling will be mitted if cycling in the wider area is seen as too dangerous because of the poor cality of the infrastructure.
- 219 Infrastructure in this sense can be green or habitat infrastructure a support the natural environment, community or cultural infrastructure, and physical infraction as roads, cycle routes and foul water facilities. Some of these will need to be improved to ensure they have the capacity to cope with the planned growth (such as four water facilities), whilst others will need to be improved to make the rowth more sustainable, such as improvements to green infrastructure and cycle routes.
- The community is also concerned about the proside of green space. Local Green Spaces (LGS) are designated in Policy 15 and the local Plans in the green space requirements for new developments.
- To deliver and support the growth plant up ned with this section the following new and improved infrastructure years equin

Transport	Measures to help reduce vehicle speeds through the villages approved walking and cycling infrastructure, especially as part of the intified network. Implicated infrastructure and capacity, especially on the A1066 hrough Diss such as the Morrisons junction covernents where necessary to adjacent Public Rights of Way
Commonity facilities	A new Leisure Centre in Diss, with the preferred location identified at the Feather Mills site, south of Park Road (Allocation DIS 7)
Green into structure •	Improvements to designated Local Green Spaces; and New habitat to achieve a net gain in biodiversity and develop Green Corridors
Digital	Better broadband

- 222 Poncy DM1.2 in the *South Norfolk Local Plan* (SNLP) covers the need for development to provide the necessary infrastructure. Policy CS 6 of the *Mid Suffolk Core Strategy* (MSCS) covers services and infrastructure, including schools and libraries.
- 223 Some specific infrastructure requirements, such as for new open space and affordable housing as integral parts of new developments, are adequately covered in the local plans.

- Other infrastructure providers, especially those needing to plan for the required capacity, such as the Local Education Authority, the Local Highway Authority and Anglian Water, will respond through the plan-making process and during planning applications, setting out whether proposed development sites, individually and as a whole, have adequate highway access and capacity, school places, or foul water capacity. Such considerations are often strategic matters rather than just local and so take account of growth and change over a wider area than the DDNP.
- Infrastructure considerations will be built into the DDNP where this can add value. To make the Plan more sustainable, environmentally and socially, the infrastructure reds set out in on the previous page have been identified. The development of Green Corridors had the strongest level of support out of all the policy proposals in earlier consultations.
- When this Plan is made (adopted), the parish councils will see their proportion of monies from the Community Infrastructure Levy (CIL) increase from 15% to 25% Inciddition infrastructure being important for planning decisions, the town and parish puncils will be guided by the following policies when deciding how to invest their own Infrastructure Levy monies.



7.1 FLOOD AND WATER MANAGEMENT

- 227 Flooding can cause serious damage and have significant impacts for homeowners and businesses. By thinking about flood risk early, it may be possible to avoid it, manage it more efficiently or in a way that adds value to the natural environment and biodiversity.
- The River Waveney, which runs through the Plan area, is a key feature of both the landscape and water management. Flood Zones¹² show the fluvial flood risk in Diss is associated with the River Waveney that flows to the south of the town. Flood risk greatest to the south, following the river, and to the east. A number of properties between Rose Lane and Stuston Road are shown to be within Flood Zone 3¹ Surther properties to the north of Ling Road, south of Victoria Road, in the vicinity of Road, Lane, London Road/Whitehorse Street junction are within Flood Zone 2.
- 229 Mapping shows that the town is at risk from surface water. However, it is nostly confined to gardens and the road network as well as the floodplain of the exist rewatercords. There is significant flooding risk to property from overland flow routes cardinate from the vicinity of Mount Street and extending in a south-east direction toward victoria. Street and then the River Waveney. The Norfolk Local Flood ask Management Strategy identifies 90 properties at risk of surface water flooding in Diss and 25 in Scole.
- The Lead Local Flooding Authorities (LLFA) in the long are the county councils and they are required to keep records of flooding in idents. According to LLFA datasets of flooding reports to private property (gardens, releveways and home extending from 2011 to present day, there are 41 records of in renal cooling and 44 records of external flooding in the Plan area, as follows:
 - Brome & Oakley: 1 regard of internal flooding
 - Burston & Shimpling: Frecords of ternal flooding, 9 records of external flooding
 - Diss: 12 record intimal flooding 12 records of external flooding
 - Palgrave: 1 record finte life mg, 5 records of external flooding
 - Roydon; 2 records of ternal flooding, 5 records of external flooding
 - Scole: 10 cords
 I flooding, 7 records of external flooding
 - Stuston: 1 reard of external flooding
- In Dec. 715. 2020 the twas an exceptionally high amount of rainfall, leading to widesproad floors, and devastating impacts on people, homes and communities in the EDNP are desidents report that these floods were the second worst in memory, after the floods 11968.
- There is real concern from residents that with climate change predictions estimating 30% more range fall, and for this to fall in extreme events, these flooding incidents will become more common and damaging.

DDNP SUBMISSION DRAFT June 2022

¹² There are three flood zones as defined by the Environment Agency (EA): Flood Zones 1, 2 and 3. These areas have been defined following a national modelling project for the EA and are regularly updated using recorded flood extents and local detailed modelling. The zones are based on the likelihood of an area flooding, with Flood Zone 1 areas least likely to flood and Flood Zone 3 areas most likely to flood.

¹³ Areas within Flood Zone 3 have been shown to be at a 1% or greater probability of flooding from rivers or 0.5% or greater probability of flooding from the sea.

- Strategic policy in the NPPF and local plans seeks to minimise development in areas at risk from flooding, and reduce the risk of flooding associated with development, both on the development site and elsewhere. The DDNP aims to strengthen the recognition of local flood issues and ensure these are adequately considered in future planning proposals. The DDNP seeks to ensure Sustainable Drainage Systems (SuDS) are incorporated as both an effective way of reducing runoff rates and delivering wider biodiversity, water and public amenity benefits.
- Drainage systems can contribute towards sustainable development and improve places where people live and work. Approaches to manage surface water that take accords of water quantity, quality, biodiversity and amenity are collectively known as SuD. Traditionally piped drainage networks convey water much more quickly that natural processes. Flooding can occur when housing and other development surface increases the volume and speed of run-off. SuDS seek to manage rainfull in a similar way to natural processes, by using the landscape to control the flow and volume of surface water, prevent or reduce pollution downstream of development and projecte rechanging of groundwater. Natural vegetation, including trees, in SuDO belps attenuated as a, traps silts and pollutants and promotes infiltration.
- Policy 7 focuses on maximising the use of natural SuDS features which making flood risk but also provide benefits such as enhancing public then space, continuating to the character of an area, and providing wildlife hantat. Such schemes that consist of underground plastic/concrete boxes to store rainwater, an outer recognised to reduce flood risk by releasing rainwater more storyly will not deliver the additional benefits.
- The DDNP requires that any future development (or recovelopment) proposals show there is no increased flood risk from an existing door source and mitigation measures are implemented to address surfact water arising within the development site. It is recommended that applicants abmitting planning proposals refer to guidance provided by the LLFA.
- 237 With regard to surface water poding the expectation is that development will:
 - Not increase your site or wider area from fluvial, surface water, groundwater, wers or artificial sources;
 - Have a train or putive impact on surface water drainage;
 - Demostrate engagement with relevant agencies and seek to incorporate appropriate mitigation measures to manage flood risk and reduce surface water run-of to the development and wider area such as:
 - Inclusion of appropriate measures to address any identified risk of flooding (in the following order of priority assess, avoid, manage and mitigate flood risk).

 Where appropriate undertake sequential and/or exception tests.
 - Locate only compatible development in areas at risk of flooding, considering the proposed vulnerability of land use.
 - Inclusion of appropriate allowances for climate change.
 - Inclusion of SuDS with an appropriate discharge location.
 - Priority use of source control SuDS such as permeable surfaces, rainwater

- harvesting and storage or green roofs and walls.
- To mitigate against the creation of additional impermeable surfaces, attenuation of greenfield (or for redevelopment sites as close to greenfield as possible) surface water runoff rates and runoff volumes within the development site boundary.
- Provide clear maintenance and management proposals of structures within the development, including SuDS elements, riparian ownership of ordinary watercourses or culverts, and their associated funding mechanisms.
- A number of DDNP site allocations fall within or adjacent to the Internal Drainage District of the Waveney, Lower Yare and Lothingland Internal Drainage Board. This manns that the Board's Byelaws apply. Where surface water discharge is proposed to a water ourse within the Internal Drainage District then the proposed development will require landrainage consent.

POLICY 7 – Surface Water Management

Development proposals must be designed to manage flood or effectively and not increase, and whether possible reduct, the overall level of flood risk both to the site and elsewhere, with solutions appropriate to the low-lying nature of the across Proposals specifically to improve surface water drawage, such as would be reinstate an effective drainage scheme, an encouraged.

Any new development of gnificant alteration of an existing building must be accompanied by a proportion the assessment that gives and appropriate consideration to allequices of flooding and proposed surface water draining.

Proposals should incorporate Sustainable Drainage Systems (SuDS) that appropriate to the scale and nature of the development and design to be an eval part of the green infrastructure. These may include:

- Attentation ponds;
- Pla. 1g;
- c) Introduction of permeable driveways or parking areas;
- Rainwater harvesting and storage features;
- e) Green roofs.

To mitigate against the creation of additional impermeable surfaces, there should be attenuation of greenfield (or for redevelopment sites as close to greenfield as possible) surface water runoff rates and runoff volumes within the development site boundary. These measures will be required unless the developer can provide justification to demonstrate that it is not practicable or feasible within the constraints or configuration of the site.

239 Watercourses, including drainage channels both piped/culverted and open ditches play a key role in water and flood management. Good maintenance and care are important to sustain or improve their functionality. Both Norfolk and Suffolk County Council have guidance¹⁴ for riparian owners, with whom the town and parish councils will aim to work proactively.

COMMUNITY ACTION 2 - Maintenance of Drainage Ditches

The town and parish councils will work proactively with riparium owners, landowners and statutory agencies, such as the Legis Local Flood Authority, to ensure that watercourses are properly dintain with a view to ensuring that they continue to play their rolling the management of water and flood risk.



¹⁴ Norfolk and Suffolk Guidance links for riparian owners

7.2 Green Infrastructure

- Green infrastructure encompasses multi-functioning green spaces that can meet a wide range of social, economic and environmental needs. For example, greenspace can function as wildlife habitat, a public open space or flood storage facility. It is usually defined as a network of green corridors that include natural greenspaces such as woodland and ponds, man-made managed greenspaces like parks and gardens, as well their connections which could include footways, waterways and hedgerows.
- 241 Individually, these core sites or greenspaces are insufficient for protecting speces and ecosystems but linking them together can establish a functioning Green Infra vucture Network.
- Green infrastructure also has a key role in improving quality of life for communities and investment in such can provide important benefits, including improving the realth and wellbeing of local people. The importance of this to residents was highly inted during the issues and options consultation, when many comments were received as put the personal and community benefit of having access to wildlife and given spaces. Furthermore, 817 people (95% of respondents) indicated that they felt the Plan should have a policy requiring development to improve areas for wildlife, including the attention for new areas.
- The Greater Norwich Green Infrastructure Strateg, ⁵, produced to support the Joint Core Strategy for Broadland, Norwich and South Norfolk (1, 5) identifies two strategic green infrastructure corridors which centre of Diss, the East Describer and Mulbarton − Diss Corridor. The DDNP identifies local green corridors that link with the strategic network.
- The Environment Act 2021 and other 1. If the *No. onal Planning Policy Framework* (NPPF) afford considerable support for protection and enhancing key landscapes and areas of value in terms of budiversity. Pangraph 174 sets out that planning policies should minimise imports on and provide set gains for biodiversity, including by the establishing of coherent colog. The parks. Furthermore, paragraphs 98 -103 cover protecting existing green of an spaces and creation of new ones.
- 245 Policy 1 of the Suppose at conservation and creation, as well as open green spaces. Policy DM 14 in the SNLP reflects the NPPF in terms of conservation and enhancement of the neutral environment, including biodiversity net gain. Policy CS5 in the MSC is significant.
- a requirement for positive ecological gain from development and support for the creation of Gree Infrastructure Networks. Policy CS5 in the MSCS has a similar approach.
- Although there are no national or European designated wildlife sites within the DDNP repairer are 21 County Wildlife Sites, distributed throughout it. They include a range of different habitat types, one of which, Roydon Fen, is also designated a Local Nature Reserve. Roydon Fen is situated on the edge of the Waveney Valley, part of a chain of

٠

¹⁵ Greater Norwich Development Partnership, *Green Infrastructure Strategy – A proposed vision for connecting people places and nature* (2007)

https://www.greaternorwichgrowth.org.uk/dmsdocument/109

- fens that are strung like jewels along the Norfolk and Suffolk border. The reserve is tucked away down a small lane within a mile or so of Diss, offering a sense of the wildness and extensive wetland. Like all valley fens Roydon Fen is incredibly wet most of the year, with spring-fed, deep peat soils permanently water-logged. Walking trails, including a boardwalk, run through the fen.
- There are also designated ancient woodlands in Scole parish, some of which are locally identified as County Wildlife Sites and are some of the most important in the county. Ancient woods are areas of woodland that have persisted since 1600 in England and Wales. They are relatively undisturbed by human development. As a result, they unique and complex communities of plants, fungi, insects and other microorga was.
- Added to this there are patches of priority habitat, with deciduous woodland and floodplain grazing marsh featuring strongly within the area of the Plan qually import at for wildlife are the hedgerows, ponds, meadows and veteran trees that are so characteristic, and an integral part of the landscape in the Diss and District ea. These are really important for and support a wide range of wildlife, including dealing proadow wildflowers, butterflies and bats.
- 250 In terms of managed greenspaces, the Mere and surrounding pok is a key ocal point, but each community has its own important play spaces churchyards and all aments that are socially important.
- Public rights of way and The Angles Way long distance who effect vely provide green links between some of these natural attraction, including Royal en.
- The most special of the green spaces acrow the dan area are identified in Section 9 where they are protected by their containing in Section Space (LGS). This includes a good number of natural and managed green space and are particularly important to the local community but is certain not all of them.
- Identifying green corridor for to DDNP has included a desktop survey of local information, including the proping for ciral and managed greenspaces, priority habitat, hedgerow, rivers atreams and notpaths. This 'basemap' is shown in Appendix A. The mapping has been hopiemed to local knowledge and verification. There has also been input from ecolorists at Norfolk Wildlife Trust, with the plan area forming part of the proposed laylands using Landscape project. This aims to enhance the management of existing sildlife to thats, increase the extent of habitat including grasslands, woodlands a chiedgerows; and encourage the more sensitive management of farmland, thereby create g a more joined up Green Infrastructure Network, as well as encouraging more sensitive lanagement of farmland. To achieve this the Norfolk Wildlife Trust is working cliefly with community groups and landowners to raise awareness of wildlife and encourage active participation.
- The Green Corridors, see Map 17, link the key blocks of habitat in the Diss and District area, identifying where there is likely to be best opportunity for improving ecological connectivity. Further work to determine the condition of existing habitat and engagement with the local community and landowners to identify the exact location and nature of improvements will take place over the course of the Neighbourhood Plan and beyond. In this respect the mapped corridors are indicative, as it may be that the best opportunities

to improve or create habitat arise adjacent to or just outside of the corridors.

In terms of how they should be considered in the planning process, however, the corridors identified in Map 1 should be considered a focus for protection and enhancement as set out in Policy 8 unless formal updates are provided as part of monitoring or reviewing this Neighbourhood Plan. Note that the corridors shown in Map 17 do not all stop at the DDNP boundary because ecological connectivity does not accord with administrative boundaries. Policy 8, however, relates specifically to the DDNP area.

POLICY 8 – Green Corridors and Biodiversity Enhancement

The management, enhancement, and creation of wildlife half cats within the green corridors identified in Map 13 is a key provity. Those will be a focal point for local conservation to create a male joint up Green Infrastructure Network and where possible increase profic access, helping people to experience wildlife first-hand. There will be key focus on working with local landowners.

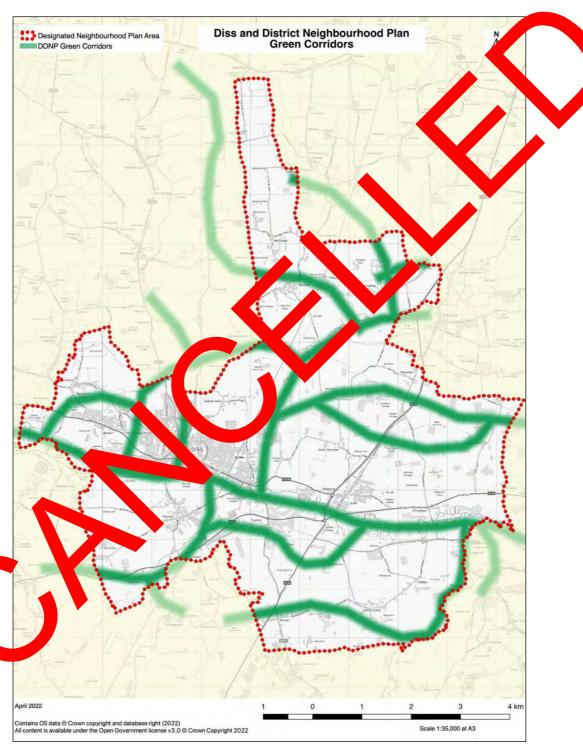
New development proposals must recognise the identified grain corridors (shown in Map 17). Proposals for new development within or adjacent to a green corridor must delive measurable newgains in biodiversity which exceed nations or local policy remarks or deliver qualitative improvement to the corridor. This should relate to quality of habitat or its ability to facilitate movement of fauna or flora.

Proposals in the vicinity of greek corridors of ust maintain and where possible enhance the function of the condor and demonstrate how they will mitigate any significant harm to wildlife using it. Harm is likely to be caused by the introduction of barriers, such as housing, roads, hard hardscaped and are icial lighting, or the re-direction of water sources of water cases.

All decopy and its be DDNP area must maximise habitat opportunities, making provision for local wildlife (for example, incorporation of bird boxes, swift bricks and bat boxes into structures and attural feedures) and promoting the freedom of movement of vildlife time gh development sites (for example, incorporating largehog highway gaps in barriers between gardens). Existing natural feedures of a site should be retained. These include existing headerows, trees, water courses and water bodies. Applications will be required to be accompanied by an ecology report that demonstrates how habitat opportunities will be maximised and retained.

256 Policy 8 aligns with national requirements set out in the Environment Act (2021) which requires biodiversity net gain to be achieved through the planning process. Until national requirements and guidance on measuring biodiversity net gain is released, the latest

Defra Biodiversity Metric should be used to assess changes in biodiversity value brought on by development or changes in land management. This is a habitat-based approach to determining a proxy biodiversity value and determining if the policy target of 10% gain has been delivered. Focus should be on creating greater ecological connectivity, linking habitat created as part of development with existing wildlife corridors or nature-rich sites and preventing fragmented habitats. Corridors of native habitat joined together provide opportunity for wildlife to move and are more resilient to a changing climate.



MAP 17 The 13 corridors link the key blocks of habitat in the Plan area

7.3 TRAFFIC

- The impact of traffic is a cause for concern across the neighbourhood plan area. In the rural villages and along some country lanes speeding is a common issue that affects quality of life and people's perception of safety. Rat-running is also an issue on certain streets in the villages, with people aiming to avoid busier roads through Diss. These issue will impact upon people's travel choices and may put some people off walking or cycling which is the opposite of what we want to encourage, see Section 7.4 for further information on this. Some of the villages have community speedwatch or vehicle activated signs to help slow traffic, which have been met with varying successions.
- In Diss, road traffic congestion is an issue within the town centre and along the 1066. Traffic modelling for Norfolk County Council's *Diss Network Improvement Strategy* (DNIS)¹⁶ shows that this will increase as a result of housing growth whis is a significant cause of concern, particularly where the historic character of Diss much comprovised, as it already has been in some areas including Victoria Road. This has been a kernactor in determining the growth strategy for the Neighbourhood lan as a whole. Consideration has been given not only to where housing will be delivered at the scale of growth on each site. The modelling showed that an additional 300 new houses irroiss town centre will result in a 1% increase in traffic at peak time. Whereas, larger cale growth (2,000 homes modelled) to either the north or some of the pwn, ever if it were to provide a link road, would significantly worsen track conditions at this che town. Our approach has been to distribute growth more even across the town as a whole, making use of brownfield sites in the town centre when a scale of for further details on the housing site allocations.
- A series of measures to improve traffic flow this ugh Diss are identified in the DNIS. This includes improvements to the A1066 More sons Roundabout Junction which is currently the most constrained paction. These improvements are very much needed to support the planned growth in the DNP and surrounding area, and Policy 9: Road Traffic Improvements with a that pay are delivered in advance of significant growth. It is anticipated that improvements will be delivered through County Council infrastructure funding for Parish Pathership Funding, with remaining schemes delivered through associated growth. There is an expectation that given the historic nature of Diss, road traffic measures and an angineering solutions will be designed sensitively to fit with their roundless.
- The majorit of traffic on the roads in Diss is related to the town. The DNIS includes the results a recent study using automatic traffic counters placed at key radial routes, which i dicated that 17% of traffic is travelling through Diss to get elsewhere. This shows arough traffic is not a particular issue and therefore investment in a link road to either the north or south of the town would not represent good value for money.
- 261 In terms of other constraints, a study undertaken in the last five years by Diss Town Council does not indicate that public car parking is a particular issue. Similarly, analysis of

¹⁶ Diss Network Improvement Strategy (2020)

- road traffic collisions has not identified road safety to be a particular concern, though there are areas of the town where interventions could be considered.
- Paragraphs 108 and 109 of the NPPF are concerned with highway safety and network operational efficiency. Policy DM 3.11 of the SNLP generally reflects national policy and there is no need for the DDNP to repeat this.

POLICY 9 – Road Traffic Improvements

Engineering solutions to improve capacity at key junctions, in line with the Diss Network Improvement Strategy, will be delivered prior to the cumulative impacts of growth becoming severe. This includes improvement to the Morrisons Roundabout on the A1066.

Road traffic measures, especially those delivered within or blace to the historic core of Diss, will be sensitively designed so that the care sympathetic to the historic nature of the town and its Conservation Area status.

Policy 1: Scale and Location of Housing Growth ets of that a new link road will be required as part of the large development orth of the Conetes. More modest highway infrastructure improvements are likely to be required for other sites to improve or deliver access.

COMMUNITY ACTION - Vivage Traffic Speeds

The rural parishes will in principal support actions by others, and carry out their own actions, to reduce speeding through the villages, for example withpied by vehicle activated signs or village gateway schemes. For ling to support this activity may derive from Community and structural evy or through the Parish Partnerships initiative.



7.4 WALKING AND CYCLING NETWORK

- Diss is a fairly compact market town, which means the town centre is easily accessible by walking or cycling for most residents, including those living in nearby villages such as Roydon. Most of the urban area of Diss is accessible within a 25-minute walk for those living within the town. The existing circulation of footpaths and cycleways added to the location of public open spaces within Diss, also creates interest for residents and visitors.
- The walking infrastructure overall is of a good standard and at the time of the 2012 census 17% of people indicated that they walked to work. Cycle infrastructure othin Dissis also of a good standard and 6% of people cycle to work. The urban area on riss is accessible within a 10-minute cycle, and Roydon, Brome and Scole are at lessible within a 15-minute cycle. The Sustrans National Cycle Route 30 passes the outsirts of Diss, including an on-road link to the Railway Station. The route connect cyclistration Therford, Diss and Harleston. There is also a shared pedestrian/cycle in talong the 1066 in parts, which allows for off road cycling.
- There is significant opportunity to increase walking and cycling across the highbourhood plan area, and indeed a third of Diss residents indicate that they travel less than 2km to work. There are, however, barriers to walking and cycling, such they roads, lack of signage and a conflict with traffic at some junction. The car remains the dominant mode of travel within the Plan area, which in turn increase traffic are congestion.
- There is an ongoing trend for people towork from home less to the Coronavirus pandemic, and therefore many resident are low making use of their local shops and services on a more regular basis. This includes those rervices in neighbouring communities. The popularity of cycling has a lorder sharply and nationally the government is promoting in provements to cycle infrastructure to support this.
- Chapter 9 of the NPPP promines sustainable transport, including making walking and cycling access integral to lesign finew evelopment. Policy 2 in the JCS refers to design that incorporates and prior ises walking and cycling access and Policy 6 also supports improved walks transport did access to public transport. The SNLP Policy DM3.10 supports sustainable transport, including integrating with local sustainable transport network. There are wrious local strategies that support the aims of the DDNP, including Suffolk punty ancil's Green Access Strategy, which sets out the Council's commitment to enhance public rights of way, including new linkages and upgrading routes.
- In 2017 the Government published its first *Cycling and Walking Investment Strategy*¹⁷, setting out the ambition for walking and cycling to be natural choices for shorter journeys or as part of a longer journey. It encouraged local authorities to develop their own *Local Cycling and Walking Infrastructure Plan* (LCWIP) and provided technical guidance on how to go so.¹⁸ Realising this will take sustained investment in cycling and walking infrastructure, and partnership working to build local commitment. In response to this, local authorities including Norfolk and Suffolk County Councils (in partnership with the

¹⁷ Cycling and Walking Investment Strategy (2017)

¹⁸ Government guidance for preparing Local Cycling and Walking Infrastructure Plans (LCWIP)

- district councils) are developing LCWIPs, with the purpose of creating a cycling and walking network. The DDNP will contribute towards these plans.
- 270 Residents are ambitious about improving walking and cycling links within the DDNP area to support accessibility and promote healthier lifestyles. A new walking and cycling network (see Maps 18 and 19) that is safe and efficient will be developed over the plan period. As well as delivering key improvements within Diss town centre, the network will enhance connectivity between communities, link key services and employment locations and encourage more people to walk and cycle for essential trips. The network has been developed based on feedback received from almost 1,000 residents across the planarea. This includes responses received to questions about links from Diss into the surfunding villages. Significant investment is required to deliver improvements to the retwork. This will be a key focus for investment derived from housing growth that is derivered with the planarea.
- 271 A new Riverside Link, is envisaged south of Park Road in Diss. This will a socke an interval part of the walking and cycling network connecting nearby villages and enuncing recreational links with the town. The link is an important part of regenerating as south side of the town; it will be delivered as part of the regeneration of the Waymey Quarter and allocations DDNP15 and DDNP16.
- The improvements listed in Map 18 to be delivered. Diss town centre were largely taken from the DNIS. They were prioritised as part of a consulation activity in summer 2020, with all respondents to a survey asked to itentify their top providings. 622 individuals from across the Plan area fed into this providing at an exercise, providing good evidence of public opinion. 52% of respondents also again with the Dissource needed to be more pedestrian friendly, making it easier and more mass of to walk around.
- In alignment with Policy 8 on Geen Corridor, there will be a focus on creating a greener walking and cycling network. Depending on the route and feasibility of different options, this may involve adjacent obital pation tee planting, hedgerows and planting of wildflowers. This will not only tave wellbeing benefits for people walking and cycling but enable these route accompany ridors for wildlife such as small mammals and birds.
- During the consultation exercises a key theme to emerge was around maintenance of existing for easy, footpools and cycleways. Common issues include overgrown hedges, impassable and be maths during winter months and poor signage making it difficult to navigate.

POLICY 10 – Walking and Cycling Network

Improvements to walking and cycling infrastructure will focus on developing the network identified in Maps 18 and 19. Sources of funding will include direct contributions from developers as part of on/off-site highway works and Community Infrastructure Levy. Opportunities to secure funding from elsewhere will be sought to complement this. The delivery of safe off-road walking/cycle routes as part of development proposals will be considered a benefit.

New cycle infrastructure will be required to be high-quality and sa designed in accordance with latest government guidance, including Cycle Infrastructure Design (LTN 1/20) or updated versions this.

Every effort will be made to create a green walking and cling network that is beneficial to both people and wildlife.

COMMUNITY ACTION 4 Care Walks and Cycle Routes

The Parish Councils where we nother gencies to ensure effective management the walking and caling network, in particular coordinating regularly cutting lack vegetation where it infringes on the walking ack.







MAP 18 Walking and cycling network routes, and improvements, Diss

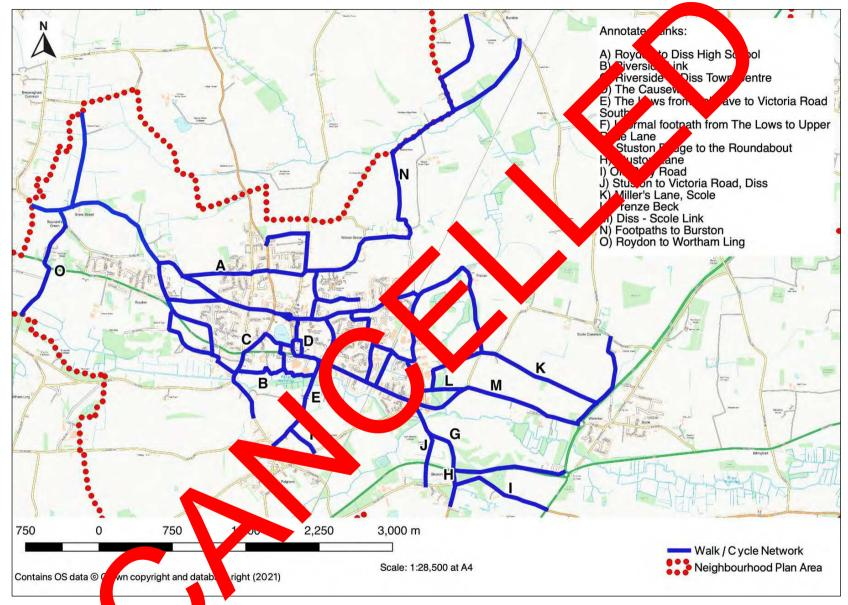
231

KEY TO MAP 9 ON PREVIOUS PAGE

- 1 A new crossing point (Toucan/Tiger Crossing) to improve access to the Railway Station at Vince Road;
- 2 Improve the track from the railway bridge that runs past Frenze Hall and comes out at Dia Busines Centre, I make it suitable for cyclists;
- Continuation of the existing shared-use cycleway from Diss Leisure Centre to connect the pedestian crossing opposite Diss Methodist Church;
- 4 Improved cycle route from the junction of Skelton Road and Frenze Road, contacting with the A1066;
- 5 Improvements to wayfinding, general signage and cycle parking in Diss Town Cent
- 6 Explore options for opening up the route to cyclists from Merc's Motor along Madgetts Walk and through the Park, to Denmark Street;
- 7 Create a new walking/cycling network linking to paths at algorithms.
- 8 New cycle parking and signage at the Railway Storn,
- 9 Extend the shared-use cycleway from Sawmil Road to the unction of Mission Road with the A1066;
- 10 New on or off route cycle lane at the beinning the junction with The Entry to Walcot Rise;
- 11 Extend the shared-use cycleway past Prince Villiam ..., until the junction of Frenze Hall Lane and Walcot Green;
- 12 New signage and advisory cycle Road to improve access to the Railway Station;
- 13 Widening the existing footpath and was finding signs at Field House Gardens.

DDNP SUBMISSION DRAFT June 2022 page 89 of 144





MAP 19 Rural walking/cycling networks

page 90 of 144 DDNP SUBMISSION DRAFT June 2022

Code	Link	Notes including required improvements
Α	Roydon to Diss High School	A direct route from the main housing area of Roydon to Diss High School
В	Riverside Link	New route with huge amenity potential to be delivered as part of nocations ONP15 and DDNP16.
С	Riverside to Diss Town Centre	Most of this is already in place – existing piece of riverside part (needs approvement of for dual use) – Morrisons access road – the bottlebank link to Victoria Road – then wide show piece of pavement to existing A1066 crossing – then widen existing paths through the park to Mere's Mouth.
D	The Causeway	An existing dual use path that links Victoria Road (north and south specifically) to the town centre. Needs upgrading and removal of barrier on cycleway.
E	The Lows from Palgrave to Victoria Road South	An existing dual use path that links Victoria Road (nort, and south the extension) to the town centre. Needs upgrading and removal of barrier on cycleway.
F	Informal Footpath from The Lows to Upper Rose Lane	To be registered as a footpath.
G	Stuston Bridge to the Roundabout	Considerable public support for New footpath, voley,
Н	Stuston Lane	Resident support for a footway especially from School Lane to Rectory Lane to support community use of church.
1	Old Bury Road	A popular walking are eyeming route improvements needed at the crossing point of the A140 to enable safe cycle crossing.
J	Stuston to Victoria Road, Diss	From Stuston village, crosses A14 to cottages by Golf Club. Unsatisfactory verge needs surfaced pavement from Golf Club to Stuston Bridge to engage safe approach to the town.
К	Miller's Lane, Scole	Existing footput (and high cyceway) from Scole to Diss Business Centre.
L	Frenze Beck	Position on the new footpath via Frenze Beck to connect with either Millers Lane or alternative route to proper to Fs.
М	Proposed Diss – Scole footway /cycleway along the A1066	A new reside to be created in the field alongside the A1066, very well supported to replace existing roadside path.
N	Footpaths to Burston	Positions for a new footpath via Frenze Beck to connect with either Millers Lane or alternative route to processed.
0	Roydon to Wortham	re route between Hall Lane and Doit Lane is currently unsafe to use. There needs to be a footway/cycleway eated on the south side of the A1066 (possibly across the corner of the field) to connect the two roads. A rouction in the speed limit on the A1066 from 50 mph to 30 mph is needed here.

TABLE 4 tes, including required improvements to parts of the rural walking/cycling networks indicated in Map 19

DDNP SUBMISSION DRAFT June 2022 page 91 of 144

7.5 LFISURE CENTRE

- The current Diss Leisure Centre on the A1066 Victoria Road dates back to the old open-air swimming lido. It was taken over by SNC in 1974 and a roof added to the pool in the 1980s. It remains predominantly a wet-facilities centre today. The size of the site has constrained the expansion of other facilities, and although located near to Diss town centre, limited parking has affected its usage.
- The Greater Norwich Indoor Sports Facilities Strategy (2014)¹⁹ identifies that to meet the demand and requirements of the sports users, improvements are needed to curent leisure provision in the Diss area. This includes provision of a four-court sports have a artificial grass pitch. The last major investment in the leisure centre was found five years ago, with modest investment made more recently to improve the charging rooms.
- 277 SNC, which runs the leisure centre, plans to deliver a new state-of-the-transfer. It could be four or five years before work starts as alternative land is needed as the surregulate on Victoria Road is too small. Policy DDNP3 is therefore allowing it for high ansity housing.
- The NPPF requires that *Local Plans* define a list of the main uses supply for town centre location the 'main town centre uses'. These are defined as including leisure and entertainment facilities, and the more intensite sport and recreation uses such as health and fitness centres.
- The JCS provides for the major expansion of toy a centre uses in or adjacent to the town centre and the strengthening of the toyn centre uses's smaller scale non-food and leisure provisions. Policy DM 2.4 (Location of the 'main use centre uses') in the SNLP supports the delivery of new leisure fact ties in, or was good sustainable access to, town centres. Diss town centre is defined on the policies map in the SNLP.
- A key objective of the DDN is to a intain and improve the vitality of the town centre. The attractiveness and vitality of town centres depends on the mix of uses within them, and leisure is a key the. In therefore strongly supports the delivery of a new leisure centre in or way good access to the town centre.
- 281 Earlier co. Su. Tion suggested that the main considerations for local people were avoiding land profession for nature conservation, preferably using brownfield land, ample parking and tion good access for people wanting to walk or cycle. The first two of these are perhaps a gody covered by national and local policy.
- A preferred location for the new leisure centre is identified in Section 6 Delivering Growth, as part of Allocation DDNP16, the Feather Mills site, south of Park Road. This is a side of a highly sustainable site, adjacent to the town centre, close to the bus station and well located on the walking/cycling network. There is also ample space on this site to meet car parking needs. Delivering the leisure centre in this location is seen as an integral part of creating the Waveney Quarter and regenerating the south side of Park Road.

-

¹⁹ Greater Norwich Indoor Sports Facilities Strategy (2014)

As with all allocations, there may be challenges in delivery. In light of this, the Plan includes Policy 11 which sets criteria for the location of a new leisure centre, should it not be possible to deliver this as part of DDNP16.

POLICY 11 – Diss Leisure Centre

The Neighbourhood Plan supports the relocation of the leisure centre by South Norfolk Council. The choice of location will need to enable:

- a) Good access for people choosing to walk or cycle, such as bong on or adjacent to the cycling and walking network; and
- b) The site to accommodate the estimated vehicle parling need.
- 284 Should it not be possible to deliver the leisure centre on the Feather Massite ass Town Council will work proactively with South Norfolk Council identify an alterative suitable site.



7.6 DIGITAL

- The NPPF sets out that advanced, high quality and reliable communications infrastructure is essential for economic growth and social wellbeing, and that planning policies and decisions should support the expansion of electronic communications networks, including full fibre broadband connections. Plans should also prioritise full fibre connections to existing and new developments.
- The *Evidence Base* shows that a relatively high proportion of people work from home could be more likely to use local services or those in neighbouring communities, and rely on good technological infrastructure. The number of people working from home at least some of the time, is likely to increase, with this perhaps accelerating following the Coronavirus pandemic. Improved Broadband will support people working from home well as reduce the need to travel.
- 287 Consultations found considerable support for more investment in technology such a Broadband, and 85% of people in the earlier consultations supported implied Broadband speeds as part of new developments.
- Independent of planning matters, there are other projects aiming to improve broadband. Better Broadband for Norfolk and Suffolk are multimillion pound patro ships, transforming broadband speeds across the county by installing high-speed fibre optic networks. It is funded through Norfolk County Council, witish Telecom and the Department of Culture, Media and Sport of Broadband Decry UK. There is also additional support from the New Anglia and Enterprise Partnership and five of Norfolk's district councils. Locally, Parish Councils are to involve in Broadband for the Rural North (B4RN), with this recently installed in Builder reimpling.

PLICY 12 Broadband

Developments broadband infrastructure is provided for new developments. To use they should register new sites with broadband it astructure providers. Major residential developments that themploynent developments which provide fibre to the premises for high rejection speeds will be supported. For smaller schemes, the expectation is that fibre to the premises will be provided where practital. Where this is not possible, then non-next generation access technologies that can provide speeds of more than 24Mbps should be delivered.

7.7 FUNDING OF INFRASTRUCTURE

- The growth in housing that the DDNP will help to deliver over the coming years will trigger the need for infrastructure because of capacity issues, such as highway junction improvements to tackle congestion. It will also trigger the need for infrastructure to make the Plan more sustainable, such as green spaces and habitat improvements.
- 290 Some infrastructure improvements will be directly linked to particular site allocations, and it is likely that the development will need to provide that infrastructure. Such improvements are included in the site allocation policies.
- Other infrastructure improvements will be more strategic and linked to the growth considered overall, so not site specific. Mostly, this will be the responsibility of the Local Planning Authorities (LPA) rather than the DDNP, and the funding will come from a hold range of sources, including CIL. Local authorities, the health service and utilizes bodies all have access to other funding sources for strategic infrastructure, and often a competitive process as to how the funding is allocated.

POLICY 13 – Funding and Delivery of National Sture

New major development must decloration that it will not overburden existing infrastructure and that apacitors available or can be made available to serve the development. It cincludes, but is not limited to, sewage and highways. Applications for major development must submit an infrastructure in acct statement which assesses the impact of the proposed development accordal infrastructure.

Funding from the community in pastructure Levy provided to the parish councils will, where reasonable, be spent on projects that either support and more more sustainable and acceptable the overall level of planned growth in the area of the DDNP, or that are otherwise identity of a contraction projects. This will include, but is not limited to, the following:

- Further eveloping the Green Corridors including habitat sement;
- Delivery of a new leisure centre for Diss;
- Regeneration of the Waveney Quarter, south of Park Road in Diss;
- d) Priority projects on the walking and cycling network; and
- e) Traffic calming in the villages where speed of traffic is an issue.
- The 25% of CIL that will come to the parishes (including Diss Town) involved in the DDNP (once the plan is adopted or 'made') can be used to fund local infrastructure projects.

 This does not exclude contributing to the delivery of strategic infrastructure, if that is a

- priority of the community. Neighbourhood plans have a key role in setting out project action plans for use of local CIL funding. Furthermore, project funding bids (whether for local or strategic infrastructure) are greatly enhanced by evidence of community support.
- 293 With regard to Policy 13, major development, such as that of ten dwellings or more, will be expected to submit a narrative with the planning application which sets out the impact on infrastructure, including any capacity constraints, and how any unacceptable impacts will be mitigated. This can be included within the Planning Statement or as a separate report or a series of separate reports. Evidence should be used, proportionate to the scale of the proposal.
- In some cases, the growth proposed, either overall or on a particular site, will in be possible without improvements in infrastructure, particularly utility provision, and development may therefore need to be delayed until improvements are made.



7.8 RENEWAL OF DISS TOWN CENTRE



FIGURE 4 Diss town centre is very popular, especially for stopping. He ever, retail has been undergoing change for some time and the progression of the center shapping, accelerated by the Covid-19 restrictions, risks more empty shaps.

- 295 Diss has a wide selection of crops ranging from chall local businesses to large superstores, meaning it not only serves it residents but the surrounding rural catchment. The town centre has a mixture of attractions including Georgian and Edwardian buildings, a public park, the Mere, actions are the Diss Corn Hall arts venue, and a marketplace with a regular friday marke
- The 2019 Norfon Market roll centre Report²⁰ found that Diss has 160 town centre retail and business units. Fost town centre units are comparison retailers, which include clothin and harity shows. Vacant units have reduced in the town centre by 7 units since 2018; in 019 very units were recorded. This of course does not take into account impact the Coronavirus pandemic, the full impact of which is yet to be determined.
 - There is an attractive historic town centre within an extensive Conservation Area, that extend to Sunnyside at the north and Park Road to the south. The historic core of Diss is formed by the Market Place, Market Hill, and St Nicholas Street and the town includes an excelling concentration of listed buildings. A number of open spaces are located within the heart of the town, including the Mere and adjacent park, as well as private open land that contributes significantly to the character of the town.

²⁰ Norfolk Market Town Centre Report (2019)

- The area to the south of Park Road, along the River Waveney, is currently underused and there is significant potential to regenerate this area, making it a focal point for leisure and recreation, improving links between the town centre and the attractive Waveney Valley. (See Policy 2: Regeneration of the Waveney Quarter).
- 299 Diss town centre is very popular, especially for shopping. However, retail has been undergoing change for some time and the progression of internet shopping, accelerated by the Covid-19 restrictions, risks more empty shops. Policies DM2.4 and 2.5 in the 2016 SNLP cover support for town centres and controlling and managing any change of use There are also policies in the NPPF on enhancing town centres. Furthermore, man changes of use are either not considered to be development or are allowed by trmitted development rights.
- 300 A recent study²¹ for the emerging *Greater Norwich Local Plan* (GNLP) irracated that it are was a need for more convenience retail within Diss town centre. They are currently three supermarkets within Diss: Aldi in the town centre and Morrisons deesco on the edge of the town.
- Whilst town centre uses are covered by overarching local an enational planning policies, the DDNP needs to support the vitality of the town centre in other ways. The includes managing road congestion caused by the planned growth. Road transic angestion is an issue within Diss town centre and on the A1066; this could be exacers ated through housing development. Not all of this can be realgated to pugh his way improvements and so care is needed when deciding when growth goes as the scale of growth. The evidence seems to suggest that the Montans justion is over-capacity at the moment and will get worse with the planned growth as would a quire layout modification to improve its reliability and reductane queuing (as Parcy 9: Road traffic improvements).
- Diss is a fairly compact market own meaning that its town centre is easily accessible by walking or cycling. The DDNP is ludes a wall and cycling network to help people get around and to the town centre we put using a car (see Policy 10: Walking and Cycling Network).
- Assets (see Policy 17) ill also be important, as will supporting the Heritage Triangle.

MUMTY ACTION 5 - Town Centre Action Plan

The own council will lead on the development of an area action plan for the town centre with the aim of making it more pedestrian friendly and promoting its vitality. The Town Council's Strategy Plan includes a variety of objectives in line with this, for example improving cleanliness of the streets, improving the water quality of the Mere, attracting more footfall to the town centre by increasing market activity.

-

²¹ Greater Norwich Town Centres and Retail Study Update (December 2020)



FIGURE 5 The DDNP includes a policy designed to make the town centre me pedestriff riendly

- The DDNP *Evidence Base* indicates that collisions evolving pedestrians are concentrated mostly in the centre of the town. This concentration of collision is consistent with there being a larger concentration of pedestrians in the area. The DDNP is successful in encouraging more people to use and bit the town centre, and in particular to walk or cycle, it will be necessary to improve the taking analyceling environment, including making it safer and with less paffic conflict. These verefore been decided that the DDNP will have a policy on making the town centre more pedestrian friendly.
- This policy was put to local people in the prlier consultations. A majority of respondents (53%) were in favour on his (0.50% of those expressing a preference²²), whilst 40% were against. This is perhaps not clear-cut matter and will require close working with the community and the community and the community and the community and the community.



²² Excluding those with no opinion

8 PROTECTION POLICY - PREVENTING COALESCENCE

STRATEGIC GAP BETWEEN DISS AND ROYDON



- 306 Retaining the local identity of the different communities in the DDNP area is important.
- Over the last few years, the gap between the village of Roydon and the built-up rea of Diss (which includes part of Roydon parish) has narrowed, mainly due to the expection of Diss. If this continues in the long term the boundaries will become increase gly blurn and there may be continuous development from Diss into the main village cents of Roydon.
- 308 This is something that local residents would like to avoid. During consultation (1) or issues and options for the Plan, 80% of people who respond to the survey that they strongly agreed that it was important to protect the poso as to:
- 309 Protect the setting and separate identity of each;
- 310 Retain the openness and character of the land between the two places.
- 311 Many comments were received about the importance certaining the gap:
- 312 "I agree that it is essential to have protected open deas for precreational, physical and emotional benefits to the residents of both trees. The suggested protected areas are well chosen and are a valued source of the search vildlife that is so important to physical and mental wellbeing."
- "Open countryside is needed at a buffer to provide green lungs for local residents, to enhance the landscape, safet and space tween different communities and protect the settings of village and the vin."
- There is also very trong feeling from residents of Roydon that the parish should be kept whole, despite son properties thing the built-up area of Diss. Many residents living adjacent to Diss continue to have a strong 'Roydon' identity.
- The designation of a stratucic gap between Diss and Roydon will not prevent future development near the being met. The Site Options and Assessment (SOA) report that panies the DDNP highlight the level of interest in future development from local landowners. On those sites assessed, whilst some fall within the designated gap, many do not.

POLICY 14 – Strategic Gap Between Diss and Roydon

The area of separation identified in Map 20 between the built-up areas of Diss and Roydon village will be retained. Development that detracts from the open character or reduces the visual separation will not be permitted.





MAP 20 The Roydon Gap

9 PROTECTION POLICY - LOCAL GREEN SPACE



FIGURE 6 Roydon's Snow Street allotments, a highly valued asset in the commun.

- The National Planning Policy Framework (NPP) sets on that area of land that are demonstrably special to the local community may be provided gainst development through designation as Local Green Space (LGS). These are often found within the built-up area and contribute to the character of a solution. The can vary in size, shape, location, ownership and use.
- 317 The designation should only bused where:
 - The green space is reasonally close to be community it serves;
 - The green space is a constably special to the community and holds a particular local significance, for example because of its beauty, historic significance, recreational constables of the community and holds a particular vor richness of its wildlife;
 - The green space oncerned is local in character and is not an extensive tract of land.
- A robust to as has been followed to determine which green spaces across the DDNP area should be departed. A working group of residents from each parish was used to identify potential sites for designation. These were then mapped, visited and evidence gathered as to their current use, history, importance locally and special qualities.
- Potential ties were reviewed to determine if, at a glance, they met the national criteria, with all the which did or may do put to consultation. Residents were asked to what tent they agreed that the green spaces put forward in their community were special to them, and if they had any specific comments as to why they are special. A benchmark of 80% of residents agreeing or strongly agreeing that the spaces were special to them was used as a guide to determine which of those consulted upon should be designated.
- Any landowners affected by LGS designation were specifically contacted to make them aware of the potential implications and given the opportunity to provide their views.

 Though LGS can be designated without the express consent of the landowner, their views,

- were considered through this process, and are captured in the *Consultation Statement*. Additionally, it is not necessary for LGS to be publicly accessible or in public ownership.
- 321 The DDNP designates 52 LGSs across the Plan area, these are identified in Maps 21-27. They are important not only for the wildlife they support, but provide significant quality of life benefits to residents, for example through encouraging recreation.
- Many of these contribute to the distinctiveness of their local community, making it an attractive place to live. Support for the designation each of the LGSs can be found in the Local Green Space Assessment Report on the DDNP website. Justification for the and content of Policy 15 is given in Appendix B.

POLICY 15 – Local Green Space

The areas shown in Maps 12 to 18 are designated as Local are a Space for special protection. These will be protected from inappropriate development in accordance with Green Belt Policy, except for the following deviations:

New buildings are inappropriate development, with e only exceptions to this:

- a) Buildings for forestry or agriculture there the Local Green Space is used for commercial was aland or fair land.
- b) The provision of approximate factories in connection with the existing use of land where the accilities preserve the openness of the Local Green (Local and a pot connect with the reasons for designation that make it special to the community, such as for recreation or cology;
- c) The extension calteration of a building if it does not impact on the openings or to reach as for designation that make Local Green Space social to the community; or
- d) The replace of a building provided the new building is in the same se and not materially larger than the one it replaces.
- rappropate development includes:
 - e) fig. sing operations that are temporary, small-scale and result in full restoration;
 - The re-use of buildings provided that the buildings are of permanent and substantial construction; or
 - g) Material changes in the use of land where it would not undermine the reasons for designation that make it special to the community.

Proposals that are on land adjacent to Local Green Space are required to set out how any impacts on the special qualities of the green space, as identified by its reason for designation, will be mitigated.

*

BROME & OAKLEY LGSS



MAP 21 Designated Local Green Space in Brome & Oakley



BURSTON & SHIMPLING LGSS



MAP 22 Designated Local Green Space in Burston & Shimpling

DDNP SUBMISSION DRAFT June 2022 page 105 of 144



DISS LGSS



MAP 23 Designated Local Green Space in Diss

page 106 of 144 DDNP SUBMISSION DRAFT June 2022



PALGRAVE LGSS



MAP 24 Designated Local Green Space in Palgrave

DDNP SUBMISSION DRAFT June 2022 page 107 of 144

ROYDON LGSS



MAP 25 Designated Local Green Space in Roydon

page 108 of 144 DDNP SUBMISSION DRAFT June 2022



SCOLE LGSS



MAP 26 Designated Local Green Space in Scole

DDNP SUBMISSION DRAFT June 2022 page 109 of 144

*

STUSTON LGS



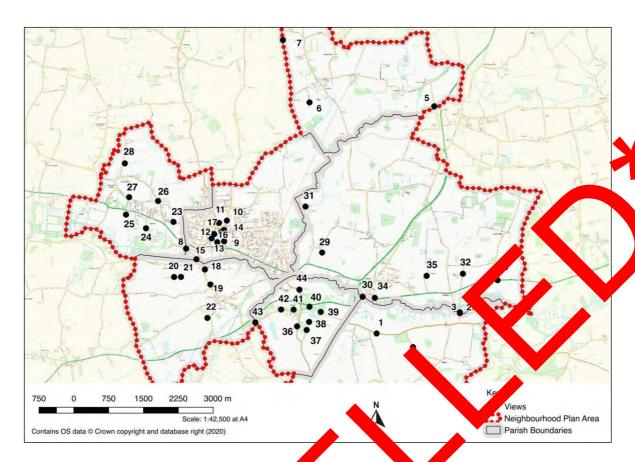
MAP 27 Designated Local Green Space in Stuston

10 PROTECTION POLICY - KEY VIEWS



FIGURE 7 A view from Market Lane in , one 4 view Mued by the local community

- The NPPF indicates that planning policies and decisions should protect and enhance valued landscapes, recognising the intrinsic character and beauty of the countryside. There are some specific views and vistar within the DDNP area that are of particular importance to the local community.
- A working group received to meach parish identified specific views they felt were important. Wider winions from the local community were sought as part of the 'Issues and O'co'c consultation in July/August 2020. Suggestions for other important local views were also aught as part of the consultation. These were reviewed by the working groups at 15 oject to additional community consultation. Some of the key views identified of residents in Diss are within the Conservation Area. It is noted that these will already have some protection.
- Overall the DDNP seeks to protect 44 public views for future enjoyment. The intention is not to cop development within these views, but to ensure that their distinct character is retained. Within the views afforded protection through Policy 16, development that is overly intrusive or prominent will not be supported locally. Any proposals within these views will need to demonstrate that they are sited, designed and of a scale that does not significantly harm them.
- 326 Supporting evidence, including illustrations, for all the views are given in the *Key Views Assessment Report* on the DDNP website.



MAP 28 Key Views in the DDNP area

POLICY 16 - Protection of Key Views

The views identific in No. 250 35 and described in the DDNP Key Views Accessment Report are important public local views in the Diss and Districtions area.

Development, roposals that would adversely affect these key views with the supported. Proposals are expected to demonstrate that they are accounted designed to be of a form and scale that avoids or mit was any harm to the key views.

BROME & OAKLEY KVS



MAP 29 Key views in Brome & Oakley

DDNP SUBMISSION DRAFT June 2022 page 113 of 144

BURSTON & SHIMPLING KVS



MAP 30 Key views in Burston & Shimpling

page 114 of 144 DDNP SUBMISSION DRAFT June 2022



DISS KVS



Map 31 Key views in Diss

DDNP SUBMISSION DRAFT June 2022 page 115 of 144

PALGRAVE KVS



MAP 32 Key views in Palgrave

page 116 of 144 DDNP SUBMISSION DRAFT June 2022

ROYDON KVs



MAP 33 Key views in Roydon

DDNP SUBMISSION DRAFT June 2022 page 117 of 144

SCOLE KVS



MAP 34 Key views in Scole

page 118 of 144 DDNP SUBMISSION DRAFT June 2022

STUSTON KVS



MAP 35 Key views in Stuston

DDNP SUBMISSION DRAFT June 2022 page 119 of 144

11 PROTECTION POLICY - HISTORIC ENVIRONMENT

- This area around the Waveney Valley attracted early settlement and by Roman times this had become more extensive, a general trend which continued into and beyond the early medieval period. As a result, the DDNP area is one of historical significance and manimportant heritage features remain today. Some of these are protected in Conservation Areas, which have been designated in Diss, Burston, Palgrave and Scole. There are also over 350 listed buildings across the area, including seven Grade I which are of particular note, and one scheduled monument, the Scole Roman Settlement.
- There are also many historical features that are of local note and sign scance the Plan identifies 37 Non-Designated Heritage Assets (NDHA) of local important meir location is shown in Maps 36 to 41 and they are listed after each map. Further evidence of their heritage significance is given in the NDHA Assessment Report in the DDNP we site.

DISS



FIGURE 8 The area known as the Heritage Triangle is the traditional centre of Diss. Formed by St Nicholas Street, Market Hill and Market Place, it is bounded by the Corn Hall in the west, St Mary's Church in the east with Diss Museum and Market to the south.

Historically, Diss has been an important focal point for the area. In the Domesday Book the town is noted as a royal manor, and by the end of the 12th century, its commercial importance was firmly established. The market dates from 1135 and a charter for the

- great annual fair was granted in 1195. Diss enjoyed good communication in all directions, in particular the river crossing at Denmark Bridge, while the rising ground north of the Mere was clear of the flood plain, and had a good supply of water.
- The area known as the Heritage Triangle is the traditional centre of Diss. Formed by St Nicholas Street, Market Hill and Market Place, it is bounded by the Corn Hall in the west, St Mary's Church in the east with Diss Museum and Market to the south.
- Today its period buildings include many diverse and independent shops and businesses. The Conservation Area includes this historic core, but also important spaces at Fair and the Mere and Park, Rectory Meadows and the Parish Fields. You can catch glipt ses of the Mere through archways and openings in the centre, but it is the unparalleled anoramic view from the park, over the Mere to the church tower and beyond which is released.
- Over time, the Mere has been used as a water supply, wash tub, a down and venue various sporting or recreational activities. It has not only determined the slope of the town, but helped ensure the survival of Betjeman's perfect market to Betjeman is a poet with strong connections to Diss.
- The Diss Conservation Area Appraisal²³ reports that most colldings appear to be in good condition. One identified of particular concern is the Old Infa. School in the Causeway. This site has been allocated for housing, up to 10 dwellings, in the Drap, with Policy DDNP2, outlining the aspiration for the building to be retained and incorporated into the design and layout of the development.

COMMUNITY ACTION - Diss Pritage Triangle

Diss Town Council will engage with the Corn Hall Trust, local businesses and over interested parties to promote and enhance the special character of comparcial attractiveness of the Heritage Trically within the core of the town centre.

SCOL

- Scole is the legest parish in South Norfolk, and whilst it comprises five historic settlement, the historic core of the village, which is designated a Conservation Area, 24 developed to the original Roman road (the Pye Road) to Venta Icenorum (near Norwich). Diss by lerve, (formerly The Scole Inn), which is Grade I Listed, still dominates the centre with the Church of St Andrew to the north set above the street.
- One of the housing allocations in Scole, on the Engineering Site, is adjacent to the Conservation Area. The layout and design of this development will need to be sensitively designed to consider potential impacts on the Conservation Area.

²³ <u>Diss Conservation Area Character Appraisal and Management Plan</u> (2012)

²⁴ Scole Conservation Area Appraisal and Management Plan (2017)

336 Directly to the south-west of the Conservation Area lies Villa Faustini, Scole Roman Settlement, which is designated a Scheduled Monument. This appears to be a major roadside settlement or small town. Remains cover an area of some 35 acres, and finds indicate occupation throughout the Roman period. Modern buildings and roads now cover half of the settlement, and some of the areas subject to agricultural activity have been badly damaged. Excavation indicates that Roman occupation was not limited to the roadside, but that the settlement stretched back either side of the road, and potentially onto both sides of the River Waveney. Various finds of archaeological importance, mainly from excavations in advance of the A140 bypass construction, evidence the area's significance²⁵.

PALGRAVE

- Palgrave sits on slightly higher ground between the southern bank of the Tver Wave ey that here forms the county boundary and a tributary joining the river. The suffolk instoric Environment Record lists over 20 sites of archaeological interest from all periods, including some crop marks and ring ditches, reflecting its agricultural importance. There are 41 listed buildings, half of which fall within a Conservation Area at the village centre.
- 338 The older buildings are predominantly domestic in scale, a few having former commercial uses, and mostly timber framed and plasters, with panta roofs the Grade I listed Church of St Peter provides the exception with flint lubble and and pantile roof. It is mostly 15th Century and perpendicular in the content building of note is the Grade II* former Guildhall, opposite the church now used Brack indale. This is timber framed and plastered with some exposed timbers and a jett. Most floor.

BURSTON & SHIMPLIN

Burston Conserve to the was essignated in 1994 and is focused around the historic core of the village around the check of St Mary, the village green and the Burston Strike School. The Strike School built in 1917, is the site of the longest recorded strike in England's listeral tips Grave II* listed and of national significance to the trade union and labour movement. The chool teachers Kitty Higdon and her husband Tom came to form in 1500 to take charge of the school. She was a fully qualified teacher whilst he worked as held ssistant. Following conflict with the School Managers, in April 1914 sixty-six of the sevency-two children of Burston School, supported by their parents, went on strike. A nationwide fund enabled a second school building, the Strike School to be confered in 1917 with this situated between the green and the Church. Until 1939 two schools existed in the village, the Strike School and the Council School. The Strike School, is now a museum covering the background and history of the strike and a commemorative rally is held on the green each September.

²⁵ Norfolk Historic Environment Record, <u>Number 1007</u>

ROYDON

The parish of Roydon has a long history and certainly was well established by the time of the Normal Conquest, its population, land ownership and productive resources being extensively detailed in the Domesday Book of 1086. A significant prehistoric site found to the north of Sandstone Way dates to the Iron Age. Here, the cropmark of a ring ditch was noted on an aerial photograph in 1977. Partial excavation of the feature recovered Neolithic flint tools and fragments of Iron Age pottery, and the site was interpreted as an Iron Age defended settlement²⁶.

STUSTON

- 341 Stuston is a small parish of about 190 properties in the very North Suffoll which read on Diss as its community "hub".
- The village lies just inside the Suffolk County Boundary on the South side of the Waveney valley and is at the intersection of two ancient routes, the \$143 from the nameval capital of East Anglia Bury St Edmunds, and an even older North—bouth route from Colchester to Norwich a roman road now identified as the \$A140.
- 343 Most of the village lies within a "Common Enclose" meaning that would require the signature of the Secretary of State to perpenant development of thin the defined area.
- The natural features are that it is located on glacel deposition on the last ice age, which have left a number of small ponds or ago's through the centre of the village. This also means that surface water drainage through the village is somewhat problematical.

²⁶ Norfolk Historic Environment Record, Number 12834

NON-DESIGNATED HERITAGE ASSETS



FIGURE 9 Mediaeval moated site of Bush Hall, Roydon

- The Government's *Planning Practice Gue since* (PFa) recognices that there are buildings, monuments, sites, places, areas or landscapes centified a having a degree of significance meriting consideration in planning elecisions, but which are not formally designated heritage assets. In time areas local actionities keep a local list of Non-Designated Heritage Assets (NeHA), incorporating those identified by neighbourhood planning bodies. Paragrach 197 of the *National Planning Policy Framework* (NPPF) determines that the effect term appears on the significance of an NDHA should be taken into accounting determining the application.
- NDHAs should be its tified again. a clear set of consistent criteria. A comprehensive review by the working a cup of designated heritage assets, Conservation Area Appraisals and the Hoton convironment Record was undertaken before considering whether there were other seet of no clage value worth identifying in the Plan. Each community imped a confirm converse of important buildings and historic features and, making use of local knowledge and the Historic Environment Record, researched these to find out more about the inistory. These were then put to residents as part of the Issues and Options Consultation; respondents were asked if the assets put forward were important to them. In the bocoric assets that achieved 80% 'strongly agree' or 'agree' to this question were subsequently assessed in accordance with Historic England's guidance on Local Heritage Listing, using the commonly applied selection criteria. Those determined to have historic significance are identified as NDHAs. Their locations are shown in the maps on the following pages and there is a brief description of them beneath each one. They receive protection in accordance with Policy 17, below. As well as individual assets, some historic groupings of assets that constitute a sense of place have been identified.

POLICY 17 - Non-Designated Heritage Assets

The character, integrity and appearance of existing historic assets will be protected and where possible enhanced.

The Non-Designated Heritage Assets listed on Maps 36 to 41 have considerable local significance. Development proposals should avoid harm to these heritage assets and have regard to their character, important features, setting and relationship with surrounding buildings or uses. Any development proposal that affect these assets or their setting will need to demonstrate that they do not harm, or have minimised harm, to the significance of the asset and should make clear the public benefits that the proposal would delive to that my harm to the asset's significance or setting can be weighed as anst the bar fits

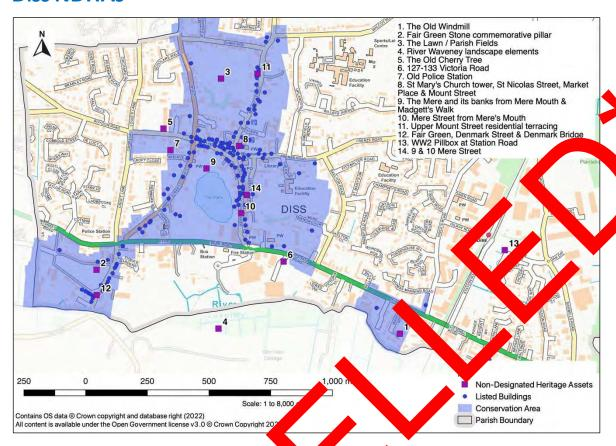
Any planning or listed building consent application for works to condesignated heritage asset will need to be supported by a havinge Statement. This will describe the significance of the asset, the works being proposed and why, and how the significance of the asset wilk a affected by the proposals along with any mitigation measures.

Proposals for works to or adjacent to Non-Designated Peringe Assets should demonstrate that consideration has be given to presenting:

- a) The heritage asset and its directive in oric focures;
- b) The positive elements and setting that combute to the asset's historic significance;
- c) The contribution the asset and setting makes to the character of the local area.



DISS NDHAS



MAP 36 NDHAs in Diss

NDHA1 The Old Windmill

Early 19th century we dmill conveyed to house in 1972. Claimed locally to date from 1771, but no record prior to 817. Possibly used to power a Yarn Mill at Lincoln, Victoria Poad.

NDHA2 Fair green stone comemorative pillar

Commo porce. The pof Fair held on Green for 800 years. Last fair held in 1985, but siting entertainment/circus fairs since.

NDHA3 Fields a The Lawn

private the k created in the late 18th century for The Cedars (Listed building 7 posite on Mount Street. Originally accessed by entrance flank walls minoring those surrounding The Cedars. The only example of a detached private park in Norfolk. Designated as Local Green Space but requires more ringent further statutory protection and possible incorporation into publicly wned open space.

Nonce River Waveney landscape elements

Land adjacent to the River Waveney, long identified as available for a new Waveney Quarter but as yet undesignated. Forms, together with lands in Palgrave, an essential and integral central element of the Waveney valley.

NDHA5 The Old Cherry Tree 8 Roydon Road

Formerly public house. 19th century brick facing conceals remains of 17th century three-cell building.

NDHA6 127-133 Victoria Road

Grand 19th century terrace with central arch constructed like triumphal arch. Ends arranged with main elevation facing sides. Centre is Chesterfield House, with central doorway and window in pilastered surrounds.

NDHA7 Old Police Station 9.9A-11 Roydon Road

Former police station with open porch and Tuscan colonette, two gasted sections of irregular length, one with rounded first floor window give a flat bay window, the other with a tripartite window with segmented peacetet to central light. Converted to housing 1996, said to retain cells for and on inal tiled walls.

NDHA8 St Mary's church tower at junction of St Nicolas Street, Place a Mount Street

This group of buildings, the approach south down Mount Street, and down the narrows of St Nicholas Street and north from the Market are the iconic defining images of Diss and a core heritage asset.

NDHA9 The Mere and its banks from Mere Math and Madge walk

This significant vista is the setting of the expanse of the Mere and its landscaped banks that were yield for drying over cloth, primarily linen from the noted Diss weaving shorts, in 17th 19th centry. The banks were sometimes known as 'The Clynt' and with its ad town background forms a significant vista.

NDHA10 Mere street from Pere s mouth

From Diss sign north, traditional 17 and 18th century mix of buildings, some disfigured with nodern shop from the but forming traditional historic 'High Street' group of accepts and street.

NDHA11 Upper Mount seet resential terracing

Trace 117th and 18th century cottage buildings and rectory, grouped on the road and embanism.

NDHA Fair Green Penmark Street and Denmark Bridge

Graphing of 2th & 18th century buildings, most listed at junction of Denmark Strate, be mark Bridge and Fair Green East side.

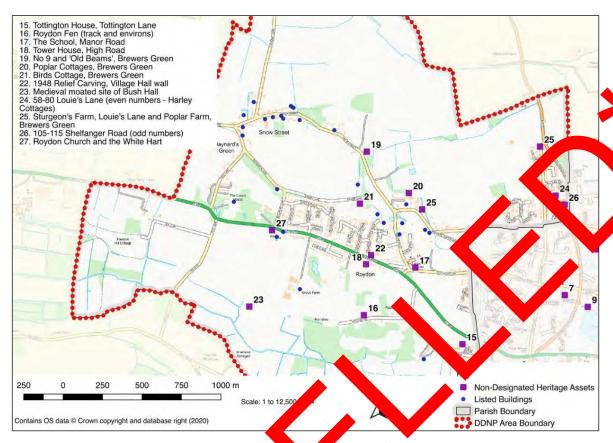
שא HA13 W2 Pillbox at Station Road

as memorial to Home Guard in 1995. This casement is of type FW3/22. During WW2, these bunkers were used for the defence of the UK against possible enemy invasion. They were built in 1940 and into 1941.

NDHA14 Numbers 9 and 10 Mere Street

An integral part of the terrace which contains numbers 11 and 12, both of which are listed.

ROYDON NDHAs



MAP 37 NDHAs in Roydon

NDHA15 Tottington House, Tottington Lane

Used to be the mill puse. Much oder than the houses around it. The postmill itself was built in 17 and demol ned in 1883.

NDHA16 Roydon Fen (Trais and wire)

An aspect of the cur wal heritage and importance of Roydon Fen track is the link between a graph ties and historical land uses. The first row of houses, from number 1 to 9, were used by workers for the flint and gravel extraction to be north. The twere probably built around the turn of the 18th and 19th enter shows on the Bryant map of 1826.

NDHA17 The Smool, Manor Road

The stylistically unusual, part 1896.

NDHA18 www House, High Road

uilt in 1930 as a water tower to supply water to homes in Roydon, the tank oming from Diss railway station. It continued as a water tower until 1960 when it was converted into a residence and offered for rent.

NDHA19 No 9 and Old Beams, Brewers Green

Former farm workers' cottages, little altered and probably early or pre-19th century.

NDHA20 Poplar Cottages, Brewers Green

Mid to late 19th century clay lump cottages, also known as the Barracks. Probably built as farm stables and cart lodges and later converted to domestic use.

NDHA21 Birds Cottage, Brewers Green

A small cottage on the edge of the common where, in living memory, the milkmaid for Pheasantry Farm lived.

NDHA22 1948 Relief Carving on wall of village hall

Made from oolitic limestone, depicting coconut palm trees and a boy, it represents the materials of brush and mat making. Made in 1948 David Kindersley, moved in 1997 from the Aldrich's Brush and Mat Foctory Factory Lane, Roydon, after being in storage since the factory's deposition in 15.3.

NDHA23 Medieval Moated Site of Bush Hall

excavations before 1942 found medieval sherds and half so an white ware beaker.

NDHA24 50-80 Louie's Lane (even numbers, Harley Colores)

Patterned brick-faced Victorian terraces, built in 126

NDHA25 Sturgeons Farm, Louie's Lane, and Palar Farm, Brewesseen

Early 20th century Arts and Crafts buildings with tiled upper levels by architect and South Norfolk MP Arthur Sounes. Crewed after resplit up a large farm with Poplar Farm and Sturger as Farm being and the farmhouses.

NDHA26 105-115 Shelfanger Road (Olymphoers)

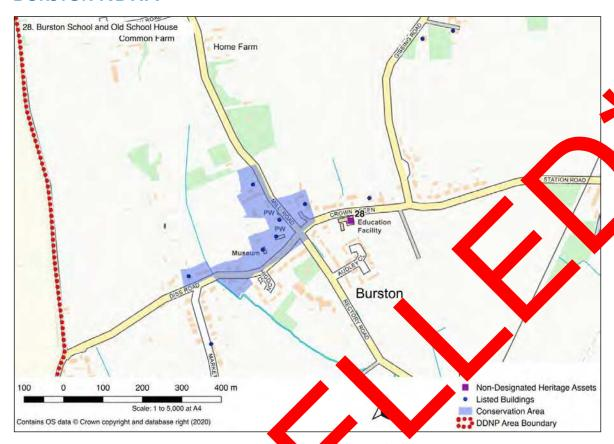
Run of terrace, Roydon islas, with 105 bong distinctive with a recessed corner entrance, a shop converted into a work, and 113 The Old Mill House, behind which is its mill tover, (115), restored as a dwelling.

NDHA27 Roydon Cherch al White Hay

Grouping of Cyrch, yechy d and public house (The White Hart) off highway with broad vista cross the Waveney Valley to the south.



BURSTON NDHA



MAP 38 NDHA in Burston

NDHA28 School and Old School House

The house is a ca 18 kin red and lack brick. The headmistress was evicted from the house, royok the long Burston School strike of 1914. Highly significant, especial in trade union history.

PALGRAVE NDHA

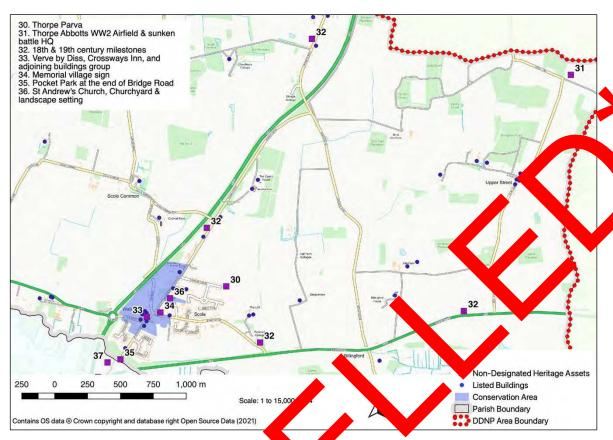


MAP 39 NDHA in Palgrave

NDHA29 Wortham Commun/Ling

Undeveloped and intended last running south of the River Waveney, part of extensive are of valing der trunning the full 'Palgrave length' of the River Waveney from Log Road northwards.

SCOLE NDHAS



MAP 40 NDHAs in Scole

NDHA30 Thorpe Parva

Mentioned in Doom day book, remaining moated wall and remaining church tower converted to vecot.

NDHA31 Thorpe Abbots WII A field a sunken battle HQ

Headquarters of De Army Air Force 100th Bombing Group, World War II. Control tower to the dings remaining with Pickett Hamilton 3 man 'pressure' Fort consisting of two recractable interlocking precast pipes. Museum and Memorial to be 'Bloody 100th'.

NDHA32 8th an oth century milestone markers

To the 14 remaining 18th century milestones of the 1768-69 Norwich to Scie Turnpike, 'disturnpiked' in 1874, and two of the remaining milestones on the eccles to Scole Road, possibly an extension of the Yarmouth to Blythburgh rnpike.

NDHA33 erve by Diss, Crossways Inn, and adjoining building group; 1655-1800

This is the historic centre of Scole with 1655 Norwich Turnpike Hostelry and 16th century inn at the junction of Norwich Road and The Street.

NDHA34 Memorial and village sign in landscape setting

Juxtaposition of sign, memorial and setting provides a focus with historic meaning.

NDHA35 Pocket Park at end of Bridge Road

Historically important as location of original ford crossing and likely centre of Roman settlement.

NDHA36 St Andrews Church, churchyard and landscaping

Church and trees with surrounding graveyard raised above street level form strong sense of place and setting.

STUSTON NDHA

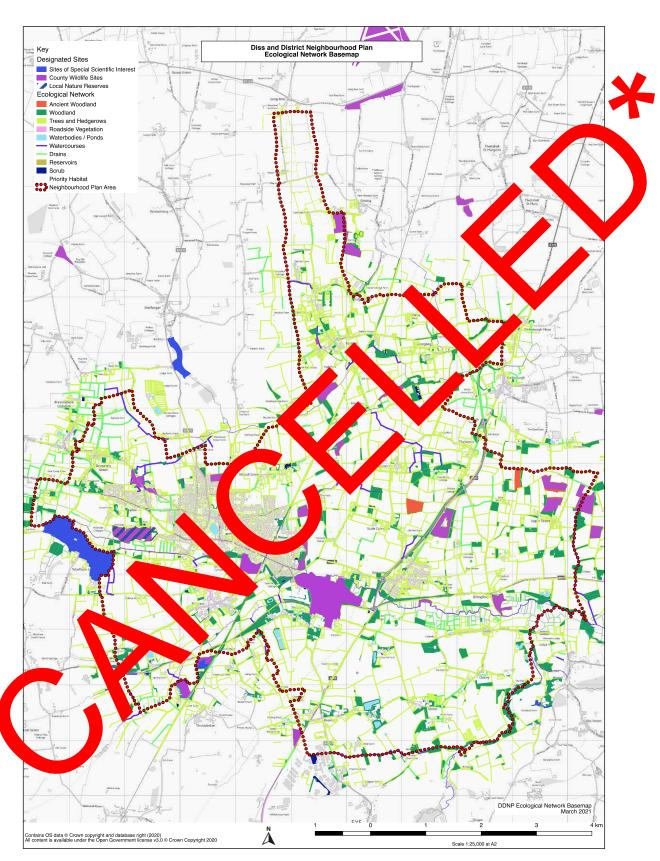


MAP 41 NDHA in Stunn

NDHA. 7 normal sand site of a Roman river crossing

Evidence of foundations to a Roman camp, bridge or ford. Site of a Roman road sssing the River Waveney and Villa Faustini.





MAP 42 Ecological Network Basemap; for more information see paragraph 253 on p.80

APPENDIX B - LOCAL GREEN SPACE POLICY WORDING

- 347 Since the legal challenge, appeal and High Court Judgement in 2020 against Norton St Philip's Neighbourhood Plan, qualifying bodies, Local Planning Authorities and Examiners have shown caution in relation to Local Green Space (LGS) policy wording. Indeed it is common practice currently for LGS policy to simply list the spaces being designated. We believe this is a misinterpretation of the judgement and this Appendix sets out clear justification for the DDNP LGS policy wording and its deviation from national policy.
- Paragraph 103 of the *National Planning Policy Framework* (NPPF) sets out the "Policies" for managing development within a Local Green Space should be consistent withose for Green Belts." This at least implies that LGS designations require a major development, rather than just a list of those designations. This seems likely
 - First, it refers to LGS 'policy' for managing development. Policy could set out how decisions should be made when determining a planning application. A list of ass does not do this as it does not guide the decision maker, amply informing to be of which sites are LGSs.
 - Second, Para 103 implies that LGS policy is a separate entity to national green belt policy.
 - Third, development affecting an LGS cannot be letermined using green belt policy; green belt policy applies only to green belt, not to GSs. Trattempt to use green belt policy is likely to be unlawful and mallenge ale.
 - Fourth, the NPPF does not contain Nice or LGSs, without a policy in the NP, there would be no policy and the in energy in each to managing development within each LGS.
- Regarding Lochailort Investments Limited a. Mendip District Council and Norton St Philip Parish Council, [2020] WCA by 1259, the found that LGS policy needs to be consistent with Green Belt policy at that the departure needs to be explained in a reasoned way. According to that judgement "The ordinary meaning of "consistent" is "agreeing or according in substance on congruous, compatible". What this means, in my judgment, is that havional planning policy provides that policies for managing land within an LGS on the besubstantially the same as policies for managing development within the Green Edt."
- 350 The neighbourhood plan needs to have 'due regard' to this requirement. 'Due regard' does not not an LGS policy has to conform to the requirement in every respect, but any departure we nevertheless need to be fully justified and explained. The judgements support his, explaining that, "provided the departure from the NPPF is explained, there may be divergence between LGS policies in a neighbourhood plan and national Green Belt ham V."
- 351 It is therefore necessary to assess green belt policy in the NPPF to identify its features and requirements.
- 352 National Green Belt policy at para 148 explains that openness and permanence are essential characteristics of Green Belt and that is why it is designated to preserve its openness and permanence. This is the purpose. The designation of LGS aims to protect

- smaller parcels of land for a variety of purposes that are in addition to their openness, such as its ecology, recreational value or history as set out as examples in the NPPF.
- 353 These must (NPPF para. 101) be capable of enduring beyond the plan period; this is a lower bar than needing to be permanent. It can endure beyond the plan period as long as there is not undue pressure for needed housing on those parcels of land, either by virtue of allocations for meeting local housing need being provided in the neighbourhood plan, or there being other land available to meet any unmet need. Another threat to the capability to endure would be a long list of different types of development that could be appropriate or acceptable.
- The judgement in the case of R (Samuel Smith Old Brewery (Tadcaster) and others) very North Yorkshire County Council [2020] UKSC 3, found that openness is not jost a special or volumetric concept, but a visual one such that visual impact is a key matter. This is like to be a particular matter of relevance for Local Green Spaces given that they to be small and so any development will have a visual impact.
- 355 The NPPF sets out that local planning authorities should plan positively to hance neir beneficial use.
- Green Belt policy sets out that inappropriate development is, by definition parmful to the Green Belt and should not be approved except in very special circumstances. It goes on to say that 'very special circumstances' will not exist uposs the potential narm to the Green Belt by reason of inappropriateness, and any other had resulting from the proposal, is clearly outweighed by other consideration.
- New buildings are considered to be inappropriate in Green Belt. There are some exceptions to this. Green Belt policy sets out ast of decrepment that is not inappropriate, such as in-fill in vitages, and after labble nousing. Certain other forms of development are also not inappropriate in the Green Belt provided they preserve its openness and do not conflict with the purposes of including land within it. This includes mineral extraction and local transport infraction. These examples might still not be permitted if they would restrain hand para 148 says, "When considering any planning application, local training authorities should ensure that substantial weight is given to any harm to the Green Belt.
- There are trany exceptions listed at paras. 149 and 150 of the NPPF. As Green Belt areas are large, his purpible the many such developments could take place within the Green Belt withou under min. It its overall openness and permanence, or resulting in only minor This is not the case for LGSs, which cannot be extensive tracts of land. This means that even small scale development risks undermining the purpose of designation and having an immediate and harmful visual impact. A LGS policy that would simply refer to the list of the Belt exceptions in the NPPF could undermine the designation process as a large number of exceptions would suggest that the designation is not capable of enduring beyond the plan period. LGS policy therefore needs to consider each in turn, and with the aim of limiting the number.
- The table on the following two pages reviews each element of the DDNP LGS policy and provides justification for the diversion from Green Belt policy. In particular, the table justifies diversion from Green Belt policy with respect to what is considered an exception to inappropriate development, for example in-fill or minerals extraction.

LGS Policy

New buildings are inappropriate development with the only exceptions to this:

- a) Buildings for forestry or agriculture where the Local Green Space is used for commercial woodland or farmland.
- b) The provision of appropriate facilities in connection with the existing use of land where the facilities preserve the openness of the Local Green Space and do not conflict with the reasons for designation that make it special to the community, such as for recreation or ecology.
- c) The extension or alteration of a building if it does not impact on the openness or the reasons for designation that make the Local Green Space special to the community.
- d) The replacement of building provided the building is the saland not materally larger than the one it is laces.

Justification for deviation from Green Belt Policy

Para 149 (of the NPPF) sets out that the construction of new buildings is inappropriate apart from identified exceptions (listed a-g below). A number of these exceptions could undermine the openness of LGS or impact upon their reasons for designation -

- a) Buildings for agriculture or forestry; this is a reasonable exception for LGS policy where land is commercial woodland or farmland as it may otherwise hinder someone's business.
- b) Provision of appropriate facilities; this a reasonable exception for LGS if such development could support the ongoing use and help to make the LGS capable of enduring.
- c) Extension or alteration of a bolding provided it does not result in disproportion as additions over and above the size of the original bolding; this is a reasonable exception for LGS where it does not impact upon its opennion or reasons for designation.
- d) Replacement of a building, provided it is the same used and not not erially leger; this is a reasonable ception for LGs
- e) simited of ill in villages; This is not a reasonable exaction for 16.5. Openness is not just a spatial concert, it is also visual, as determined by the Supremi court. Any infill on small LGS designations will seriously undermine their openness and their reasons for designation.
- mited affordable housing for local community needs; **This is not a reasonable exception** for LGS. Any affordable housing on small LGS designations will seriously undermine their openness and their reasons for designation.
- g) Limited infilling or the partial or complete redevelopment of previously developed land, whether redundant or in continuing use; this is not a reasonable exception for LGS. It is unlikely that LGS will be brownfield when identified in accordance with Para 101, and infilling and complete redevelopment is likely to fully undermine the designation of the LGS.

Other appropriate development includes:

- Engineering operations that are temporary, smallscale and result in full restoration; or
- b) The re-use of buildings provided that the buildings are of permanent and substantial construction; or
- c) Material changes in the use of land where it would not undermine the reasons for designation that make it special to the community.

Para 150 sets out that certain other forms of development are also not inappropriate provided they preserve the openness of Green Belt and do not conflict with the purpose (listed a-f). A number of these exceptions could undermine the openness of LGS or impact upon their reasons for designation -

- a) Mineral extraction; **This is not a reasonable exception**. Though highly unlikely to apply in any LGS, but nevertheless the quarry would be so large and the operations so long term that would not enable the LGS to endure beyond the plan period.
- b) Engineering operations; **This is a casonable exception.** LGS policy could all of for this temporary, small-scale and restricted by
- c) Local transport infrastructure; This not applicable as it specifically requires a Belt location
- d) Re-use of buildings; This reasonale exception.
- e) Material changes in the use of land (such as change of use to putdoor port or recreation, or for emeterics and a rice grounds); This is a reconable exception. LGSs are designated for reason related transir specific use or quality, such as a sreation or ecology. Change of use could be support on LGS policy as long as the new use would not undermine the reason for designation that makes it special to the community.

 Decopment, including buildings, brought forward under Community Right to Buy or Neighborhood Development Order; this would not apply as the community is designating the land as LGS so as to keep it open and protect its special qualities.

Proposals native on and authorised set out how any impacts on the special qualities the green space, as tentifical by its reason for designation, will be mitigated.

There is no requirement in Green Belt policy that relates to adjacent land. However, the setting of LGS or adjacent land use may be part of or impact upon what makes it demonstrably special, particularly where LGS are very small.

APPENDIX C - GLOSSARY OF ABBREVIATIONS

AECOM A multi-faceted, multinational American company contracted by <u>Locality</u> to provide technical support to neighbourhood planning groups. The name is an acronym formed from the initial letters of 'architecture, engineering, construction, operations, management'. The technical assistance commonly includes the creation of supporting documents that must accompany the submission of the Plan itself. These include the SOA, HRA and SEA above which further information can be found against their entries in this gloss?

CIL Community Infrastructure Levy

A charge that can be imposed on certain types of development by LPAs; important source of funding to provide the new or extra afrastructure that added pressure resulting from development may require.

CLLP Claylands Living Landscape Project

A Norfolk Wildlife Trust initiative. [more info]

DDDC Diss & District Design Code

A document prepared by AECOM for the DDNP that for a sart of the suite of supporting documents submitted to the PAs for Examination. All of them can be accessed on www.ddnp.info.submission documents

DDNP Diss & District Neighbourh d Plan

DNIS Diss Network Improvement Say

Norfolk County C

GNLP Greater Norwich cal Plan (emerging)

[more info]

HNA Housing Need Assessment

A document prepared by AECOM for the DDNP that forms part of the suite of supporting submitted to the LPAs for Examination. All of them can be accessed on www.ddnp.info/submission-documents

HRA bitats Revealations Assessment

A document prepared by AECOM for the DDNP that forms part of the suite of porting documents submitted to the LPAs for Examination. All of them can accessed on www.ddnp.info/submission-documents

JCS Joint Core Strategy (2011, as amended 2014) for Broadland, Norwich and South Norfolk

more info

JLP Babergh & Mid Suffolk District Councils Joint Local Plan (emerging) [more info]

LGS Local Green Space

Areas of special value to the community that can be protected from development by receiving this designation in a Local Plan or a Neighbourhood

Plan. Paragraph 102 of the NPPF places constraints designation, depending on closeness to the community, size and the extent to which the space is be demonstrably special and hold a particular local significance..

LLFA Lead Local Flood Authority

[more info]

LPA Local Planning Authority

Defined in the NPPF as 'the public authority whose duty it is to carry out specific planning functions for a particular area'. The LPAs covering the DDNP area South Norfolk Council and Mid Suffolk District Council

LCWIP Local Cycling and Walking Infrastructure Plan

Norfolk County Council is working in partnership with all district and boroconcouncils to create a Local Cycling and Walking Infrastructure can (LCVNP) for Norfolk. The Norfolk LCWIP builds on plans already complete of force eat Yarmouth, King's Lynn and Greater Norwich.

<u>Suffolk County Council</u> produced a <u>draft LCWIP</u> last year and sever the local authorities now have them in preparation.

[See here for government guidance on their preparation]

MSCS Mid Suffolk Core Strategy

It was first adopted as part of the district's by relopment Plan in 2008; an amendment in 2012 had no effect on the settlement boundaries.

MSDC Mid Suffolk District Council

MSLP Mid Suffolk Local Pla (1998)

Long overdue for review, this plantisee were for the original will soon be superseded by the JL. An <u>alteration in 2006</u> affected the affordable housing policies, and other original policies have been superseded by the MSCS.

NDHA Non-Designated Heage Asset

These are bunching monuments, places or areas identified as having sufficient significance to be worthy of consideration when planning decisions hade but a her have not been considered or do not meet the criteria for attutor arignation (listing) by Historic England.

New Jeneration Access

A communications technology expression to describe new or improved two ks that will allow much improved quality and speed. I(t seems to be most ten used to refer to some fibre optic networks.

Norfolk Minerals and Waste Core Strategy

in <u>Norfolk Minerals and Waste Development Framework</u>, Norfolk County Council 2011

NPPF National Planning Policy Framework

<u>See here</u> for a concise explanation of what it is and what it does. Fist introduced in 2012 it has now been revised three times, the latest being in <u>July 2021</u>.

PPG Planning Practice Guidance

This is a <u>web-based resource</u> that supplements the NPPF. It adds a vast amount of detail and is presented under an A to Z list of category headings

SEA Strategic Environmental Assessment

A document prepared by AECOM for the DDNP that forms part of the suite of supporting documents submitted to the LPAs for Examination. All of them can be accessed on www.ddnp.info/submission-documents

SNC South Norfolk Council

SNLP South Norfolk Local Plan

Strictly, this should include the 2011 JCS but this has been referred to separately using those initials throughout this DDNP document. The using SNLP, in the present context, is intended to include the Size Specific Alloca and Policies document and the Development Management Policies document both of which were adopted in October 2015 [more info]

SOA Site Options and Assessment

A document prepared by AECOM for the DDNP that forms part of the suite of supporting documents submitted to the LPAs for Examination. All of them can be accessed on www.ddnp.info/submasion-documents

SPD Supplementary Planning Document

An SPD expands on matters included in the Lond Jan; it does not have the statutory status of a Local is in policiout it is a material consideration in decision making and can form to of the Loal Development Framework. It is used to build on policies in the Loal Plantand give guidance on how they can be applied.

SuDS Sustainable Drain e System

These are natural approaches to controlling drainage from developments. The aim is to slow rule off from an area and hold it if necessary before allowing its slow rule. The latter a volume can be retained, the more chance there is of contains a pollutants being broken down by natural processes.

TPO Presention Order

A wire corder administered by an LPA that can be used to protect trees that relt to be a particular amenity benefit to the community. It can be applied a single tree or a number of trees in a defined area. The order protect the trus from any level of damage without the LPA's permission.

VCHAP Village Clusters Housing Allocation Plan (emerging)

5.5% of the housing growth in the GNLP area has been assigned to the village clusters in South Norfolk. Allowing for homes already built out and sites with extant planning permission, more sites to accommodate a minimum of 1,200 homes need to be allocated. This is being addressed by South Norfolk Council's VCHAP, which is expected to come into force in 2023. [more info]





INSIDE BACK COVER



Diss & District Neighbourhood Plan

South Norfolk Council Reg.16 Consultation Response

No.	Section	Response
1	6. Delivering Growth; paragraphs 79-84 (pp.29-30)	Paragraphs 79 to 84 set out information on the housing requirement for the D&DNP area. Paragraph 80 refers to there being 122 new homes within existing commitments in Diss. There is no explanation of how the Plan arrives at this figure. The Council expects that this figures relates to the sted number of homes to be delivered through allocations DIS1 1352, DIS3, S6 and DIS7 as of 1 April 2020.
		If this is correct, then it appears that no adjustmer was been wide in the Neighbourhood Plan's calculation of commitment, taking account of the reduced permission on DIS6 (referred to elsewhere in pangraph 80), or the reduced numbers that would be delivered on all pages and DIS7. July 2, DIS3 and DIS7 if the sites were developed in accordance with the promised policies of the Neighbourhood Plan. The constituence of this is the site numbers outlined in the table under paragraph. It would be incorrect and the table therefore misleading.
		As such, if the Council is connect in its assumption, the Plan should be modified to reflect the correct estition in older to comply with paragraph 31 of the NPPF, which states that poolies could be underpinned by relevant and up-to-data evidence.
		There we it halso be consequential amendments to paragraph 90 as a consequence of the allower
		In a dition, the Concil has previously advised that only 49 net additional new times could be counted from the former Hamlin site (DIS6). On review, a County of that these are permitted as C3 dwellings, not as a C2 instructional use. Therefore this site can be considered to contribution 60 net that all dwellings, not 49 as previously advised.
		It should be noted that the Council makes further comments in relation to a umber of policies that would have a consequential impact on the number of homes delivered within the plan.
2	Policy 1 – Scan and Location of Housing Growth	Whilst the Council is generally satisfied that the proposed allocations are appropriate, for newly promoted allocations within the D&DNP the Council would recommend that Neighbourhood Plan group seek statements of common ground with the respective landowners, site promoters or developers which confirm that the allocations is deliverable/developable in line with the definitions set out within the glossary to the NPPF.

1

NI	Cartina	D
No. 3	Policy DDNP1 - Land east of Shelfanger Road and west of Heywood Road (p.36)	Response The Council supports the allocations of the site. In respect of criteria (e) the Council would recommend that it is reworded as follows: "Development to be designed to include pedestrian and cycle links that improve connections to the existing network and connectivity to Diss Sports Ground. Pedestrian and Cycle links should not be limited to the east-west link road but should effectively integrate with existing public rights of provide the most direct links possible."
4	Policy DDNP4 - Land west of Nelson Road and east of Station Road, Diss; paragraph 111 (pp.38-39)	Paragraph 111 refers to the employment allocation not bein taken for ands in the Greater Norwich Local Plan (GNLP). The GNLP does not specifically allocate sites in Diss, relying on the D&DNP to make these exisions. However, policy 7.2 of the GNLP does refer to the callability 10.0.8ha or land for employment purposes. This relates to the retention of an earlier of DISS, 9 and 10 of the South Norfolk Site Allocations Plant 1015. Whilst the Council has not previously raised an objection to the reallocation of the site, the Council does not consider that it has access to the reallocation of the site, per se. Such a psolution could only be formally made through an agreement of the relevant to encil complete. Whilst accepting that (with esidential development or proposed allocation to the north and east of the site, presidential development also be appropriate for employment uses of a type consideration with the neighbouring residential development. The cancil is, on refer the tion concerned about the loss of this site for employment uses of a type consideration of the allocation DDNP17 (previously DIS), and the specific employment Policy 3 for Diss Business Park (previously DIS), and the specific employment Policy 3 for Diss Business Park (previously DIS), agoes a subminital way to providing for the long-term strategic employment opportunities and, given the importance of Diss as a Main Town, the Longil considers that the retention of a variety of sites for employment is important to ensuring that policies create the conditions in which businesses can invest, expand and adapt in accordance with paragraph 81 of the NPPF. The Council therefore considers that this site should be retained as a strategic employment allocation for uses compatible with neighbouring development.
		The Council recognises that this will reduce the overall number of homes provided for within the plan. However, this will not prevent the Neighbourhood Plan meeting its indicative housing requirement provided that the other amendments to sites DDNP6 and DDNP7 that the Council considers necessary are incorporated as recommended.

DDNP5 - Land north of Nelson Road, Diss; Paragraph 115 (p.40) Paragraph 115 (p.40) Paragraph 115 (p.40) Paragraph 115 (p.40) Policy DDNP6; paragraphs paragraphs 117 - 120 (p.40) Policy DDNP6; paragraphs 118 - 120 (p.40) Policy DDNP6; paragraphs 118 - 120 (p.40) Paragraph 118 - 120 (p.40) Policy DDNP6; paragraphs 118 - 120 (p.40) Paragraph 118 - 120 (p.40) Policy DDNP6; paragraphs 118 - 120 (p.40) Paragraph 118 - 120 Paragraph 128 - 120 Paragraph 1	No.	Section	Response
that it is suitable for allocation subject to certain constraints beit a vercome. (pp.40-41) The Council has reviewed the SOA conclusions report. Per graph 4.4. of a SOA report sets out that DIS3 is suitable for allocation, with at caveat. The reference to DIS3 in table 3 of the SOA (page 73) that rates the tite as graph deeming the allocation of 42 dwellings as appropriate to carry for our of the overall rating for the site in the SOA as set one of Apper A.4 - Site Assessment Proforma of the SOA (page 183 - 15), or as the site of green stating that the "site is suitable for development as allocation in the neighbourhood (plan) subject to confirmation of avanciation on the basis of an expected development capacity or 2 dwellings. On the basis of the information that the Concil As identified, it is unclear why the policy has deemed an excessary to reache that it does not represent an adject of the site of the development as significantly excessing level. The Council considers that the policy should be an ended to state approximately 40 homes in line with the current allocase. This is consure the efficient use of land in accordance with action 11 of the appropriate of the site. Whilst he bost is not significantly excessed along the western boundary of the site. Whilst he bost is not site precised along the western boundary of the site. Whilst he bost is not site proposed Strategic Gap (Map 20) is currently difficult to identify precisely, the site appears to sit outside of the Strategic Gap, is hour, and by existing allotments and setting the development back eastwards by zone from the site boundary would not reflect the extent of the development to the immediate north. The boundary proposed is also double the buffer proposed in the current DIS3 policy. On this basis the Council would recommend that criteria (b) of Policy DDNP6 is reworded to reflect the principle of what is attempting to be achieved rather than the precise boundary i.e. "Provision of landscaping along the western boundary to provide a clear v		DDNP5 - Land north of Nelson Road, Diss; Paragraph 115	Paragraph 115 includes a factual error. The first sentence correctly identifies the recent planning permission for 77 apartments on the site. However, applying the ratio of 1:1.8 to derive the equivalent number of standard dwellings results in a figure of 43. The fourth sentence states 'The equivalent number of dwellings we can equate this to is 10' The figure '10' therefore
	6	117-120	that it is suitable for allocation subject to certain constraints being regrome. The Council has reviewed the SOA conclusions report. Per graph 4.4. of the SOA report sets out that DIS3 is suitable for allocation, with at caveat. The reference to DIS3 in table 3 of the SOA (page 73) the creates the site as going deeming the allocation of 42 dwellings as appround to represent the site in the SOA as set out (Apper 18.4 - Site Assessment Proforma of the SOA (page 183 - 16. The site of green stating that the "site is suitable for development as allocation in the neighbourhood (plan) subject to confirmation of available on the basis of an expected development capacity of 2 dwellings. On the basis of the information that the Conscillors identified, it is unclear why the policy has deemed an excessary to reduce the allocation from 42 homes to 25. This is now decrease and the Guncil is concerned that it does not represent an oricint use on ad, yunch may mean that actual levels of development or signific only excessions level. The Council considers that the policy should be a lended to state approximately 40 homes in line with the current allocase. This is the ensure the efficient use of land in accordance with action 11 of the 19PP. It is used unclear or what basis the Neighbourhood Plan has resolved that a 20m indicage be in needed along the western boundary of the site. Whilst he bost large in proposed Strategic Gap (Map 20) is currently difficult to intensify precisely, the site appears to sit outside of the Strategic Gap, is how, if do yexisting allotments and setting the development back eastwards by zone from the site boundary would not reflect the extent of the development to the immediate north. The boundary proposed is also double the buffer proposed in the current DIS3 policy. On this basis the Council would recommend that criteria (b) of Policy DDNP6 is reworded to reflect the principle of what is attempting to be achieved rather than the precise boundary i.e. "Provision of landscaping along the western b

No.	Section	Response
7	Policy DDNP7; paragraphs	The Council supports the reallocation of the Land North of Vince's Road.
	121-123	
	(pp.41-42)	The Council notes that the Policy allocates the site for approximately 10
		homes. The SOA (page 63) estimates the capacity of the site to be 14
		dwellings. It is unclear why the Policy refers to the lower figure of 10 homes.
		This appears inconsistent with the evidence that underpins the
		Neighbourhood Plan.
		Moreover, the conclusion of the SOA is that it is important to retain the
		treed area to the east of the site on the basis of its ecologic value at
		function as a noise buffer.
		This conclusion is clearly different to that previous reached the Courtil.
		It is unclear on what basis the SOA has conclude that the treed ear of
		particular ecological importance that require ts reteption or that will be
		necessary to substantively retain the trees in or future delopment
		to achieve compliance with appropriate standards respect noise.
		Whilst it may be appropriate to retain an element of the freed area for the
		purposes of noise abatement, it is not to r from the evidence the Council
		has identified that all of it would be necessity from ese purposes.
		Moreover, it is unclear whether there is propulationate evidence that would
		justify the conclusion of the portance of the trees for their own value or
		for the purposes ecology.
		To answer the diversity of the state of the level rectains its
		To ensure that due strictions are not placed on the land, restricting its
		efficient use in accompance with section 11 of the NPPF and its potential control of the section to gove the proposition of significantly boosting the supply
		of and for housing the funcil considers that the following amendments
		should be made to the policy:
		site a be made to the policy.
		he site bould callocated to accommodate at least 14 homes. This reflects
		the findings of the SOA but also the apparent uncertainty in terms of the
		e supporting the need to retain the treed area.
		Criteria a) and c) of Policy DDNP7 should be aggregated. This should require
		an arboricultural and ecological assessment to support any planning
		application to establish the need to retain the area in part or in whole on the
		basis of the arboricultural or ecological value of the trees. It can reasonably
		be expected that any future development will be subject to the need to
		achieve 10% bio-diversity net gain in accordance with the emerging GNLP
		and/or implementation of the Environment Bill.
		Given its position and relationship to Frenze Beck. It is somewhat unclear
		how development can realistically achieve functional connectivity to green
		infrastructure along Frenze Beck. The Council notes that the site does not lie
		along a Green Corridor as defined under Policy 8. At the moment it is
		therefore unclear why this specific criteria is justified. This is distinct from
		the current Local Plan policy criteria of contributing toward the protection
		and enhancement of the CWS and adjacent land.

No.	Section	Response
8	Policy DDNP8, Land south of Roydon Primary School, Roydon (p.43)	The Council welcomes the inclusion of an allocation policy within Roydon. This policy meets the indicative housing requirement for Roydon, is consistent with the Government's objective of significantly boosting the supply of home and is in general conformity with the emerging policies for Greater Norwich.
9	Policy DDNP9, Land west of Gissing Road, Burston. (p.45)	The Council welcomes the inclusion of an allocation policy within Buston this policy meets the indicative housing requirement for Buston, is consistent with the Government's objective of significantly boosting the surpline home and is in general conformity with the emerging policies for Collater No. ich.
10	Policies DDNP10, Flowerdew Meadow, Scole. Policy DDNP11, Land east of Norwich Road, Scole. Policy DDNP12, Former Scole Engineering Site, Diss Road, Scole. (pp.47-49)	The Council welcomes the inclusion of an allocation policies within Scole. These policies meets the indicative housing requirement for Scole, is consistent with the Government's objective of a difficantly boost with supply of home and is in general conformity of the energing policies for Greater Norwich.
11	Policy 4 – Housing Mix (p.64)	The Council is unclear when the reference to 14 plots has been derived from, although it surfects that his has been calculated on the basis of the expected contribution from allowing sits. Given the potential for actual development numbers to ary, and 1 further windfall development to occur during the time time the D&PNP the Council consider that the number "64" is received from the policy. This avoids ambiguity that would other otherwise by contrary, a proagraph 16 (d) of the NPPF.
12	Section 6.13 – Affordable Housing; paragraph 189 (p.65)	The founcil recognises the explanation for the focus on social rent properties and suld simply be that the tenure is unlikely to be financially viable in any sociations, although developments by Housing Associations may be in a been position to achieve this).
13	Policy 5 – Affordable Housing: 1 ragraph 193 (p.66)	The Council re-iterates its recommendation that paragraph 193 should be incorporated into Policy 5. This will ensure that the policy can continue to be pplied in an appropriate and proportionate manner rather than risk becoming out-of-date on the publication of more recent evidence.
14	Policy 8 - Green Corridors and Biodiversit Enhancement (p.81)	The Council does not object to this policy but notes that the Neighbourhood Plan is seeking net gains in excess of local or national standards. Unless there is specific local justification, this policy may be difficult to apply through the development management process. In addition, the Council would also note that only a nominal increase above national and local policies would result in compliance. Therefore, the Council is uncertain how, in practical terms, this policy is likely to effect meaningful change beyond existing policies.

No.	Section	Response
15	Policy 9 – Road Traffic Improvements (p.84)	The Council will assess the impact on the highway network in connection with the determination of planning applications. Where interventions are secured through development these will need to be fair and reasonably related to the development and what is necessary to make a development acceptable may not be consistent with the current Network Improvement Strategy, although this will be considered in decision making.
16	Policy 15 – Local Green Space (p.103); Map 23 – Designated Local Green Space in Diss (p.106)	The Council has previously expressed its in principle support for the identification of Local Green Spaces within the Neighbourhood bit However, the Council would repeat it's objection (raised during the Regulation 14 stage) to the identification of the Diss High chool Playing I lds as Local Green Space. As set out previously, the NPPF states that local anning authorn is for suld give great weight to the need to create, expandor alter chools through the preparation of plans'. The Council remains signicate of concern I that the designation of the playing fields as a Local Green Sp. to would place inappropriate limitations on the possible future expandor of the school. Whilst criteria (b) of the policy goes and way to addressing this concern, the Council believes that criteria such as one allowing for the expansion where it preserves the openness of the land is an exhapt or an inappropriate restriction, about which the Council is concerned. As noted in earlier comments, the Council is concerned. As noted in earlier comments, the Council is aware of several examples of Neighbourhood Plans, day aloped lowly (including Taverham Neighbourhood Plan and Redden Nil was arleston Neighbourhood Plan), that have had school playing fields remains in from the clists of potential Local Green Spaces due to concern is about their theory impact on school provision. What the Council annot foresee that it would support the development of the bool site for ses such as housing, South Norfolk Council has also revious their than two did not support any designation that would reviet the leasure centre and other complementary uses being able to each, ally relocate to this site. Whilst South Norfolk Council will continue to engage with the Town Council about alternative locations for leisure facilities consistent with the Town Council's aspiration for the Waveney Quarter, it is not yet certain that such locations are deliverable. Should locations within or nearby the Waveney Quarter be undeliverable, the restriction on further develo
		in sufficient homes, jobs and other essential infrastructure.



Appendix 3



Equalities and Communities Impact Assessment

Name of Officer/s completing assessment: Vicky West

Date of Assessment: 18/07/2022



1. What is the proposed Policy (please provide sufficient detail)?
For the purposes of the assessment the term 'Policy' relates to any new or revised policies, practices procedures under consideration.

The **Diss & District Neighbourhood Plan** is a community-led document or guiding be future development of DIss and the surrounding parishes of Burston & Shimrang, Roydon, Schap, Brome & Oakley, Palgrave and Stuston (the last three of which falling in Mid & ffolk's authority area). It concerns the use and development of land between 2021 and 2038. It is a first Neighbourhood Plan that has been developed by and for the communities involved. Once the Plan's made (adopted), it will become part of the statutory Development Plan for South Nordok, and South Norfolk Council will use it (alongside documents making up the Local Plan) to determine planning applications covered by the neighbourhood area. The Town and Palish Councils will also use the Plan to respond to planning applications.

The Neighbourhood Plan has been developed ander the Lapalism Act (2012) and the Neighbourhood Planning (General) Regulations 2012 has an exted), giving communities the right to shape future development at a local level. The Pos & District Neighbourhood Plan will complement existing local and national planning olicy, providing a valuable level of local detail attained through consultation with residents and unsing sees, as well as through desk-based research.

The Neighbourhood Plan increoral is an overal vision for the area, a series of objectives on different themes, and a range cooling that seek to achieve these objectives. The Plan was developed over a period of five years before being submitted to South Norfolk Council in July 2022, and the process are always an exhaustive programme of evidence gathering and community and stakehold in involvement. South Norfolk Council will shortly be considering the submitted documents to entire they meet certain criteria, before progressing the Plan to a Regulation 16 constantion. For exing this, the Plan will undergo an independent examination, a referendum and if successful its final adoption.

The rightourhood Plan vision is 'to maintain a vibrant community around a thriving market town'.

The aims of the an that seek to achieve this are:

- Sustaina e Growth
- Land Character
- Growth and Infrastructure
- Ecology and Habitat
- Transport and Traffic
- Sports and Leisure
- Digital Connectivity
- Diss Town Centre
- Community Character
- Addressing Local Climate Change Issues

2. Which Protected characteristics under the Equalities Act 2010 does this Policy Impact: (Indicate whether the impact could be positive, neutral or negative)

Protected Characteristic	Positive Impact	Neutral Impact	Negative Impact
Age	✓		
Disability	✓		
Race		✓	_
Sex		✓	
Religion or Belief		✓	
Sexual Orientation		✓	
Marriage/Civil Partnership		✓	
Pregnancy/Maternity		✓	
Gender Reassignment		✓	

3. Which additional Communities characteristics does this policy appare

Protected Characteristic	Positive Impact	Neutral Impact	Nega e Impact
Health	✓		
Place inc. Rurality	✓		
Low Income and Poverty	✓		

4. What do you believe are the potential equalities in acts of this policy?

Please include:

- Partnership organisations worked with in the development of this policy
- Evidence gathered to inform your decision
- Where you have consulted, Who and How this handforged the decision/policy
- Any other groups impacted not tailed above

Note: Impacts could be positive, neuleal, or negative and impact groups differently

Like most Local Plan document, that a perferned with the development and use of land, the Protected Characteristics that are post impacted are Age and Disability. The former due to the pressures facing young reoperation ble to afford housing in the community, and access employment locally, for example. The later by access to and movement around the town. The Neighbourhood Plan takes repassures to address these issues, primarily through a series of policies; Policy 4 a 155 which all look at housing growth and mix, Policy 6 which focuses on design and Policy 10 years, packs at walking and cycling routes, all of which seek to support a range of improver that which would provide for the needs of these different groups within the companity.

The Veighbourh od Plan includes statements of evidence and justification alongside each of the proposed policies, explaining how public consultation with residents, as well as factual research, has informable policy being proposed. One of the supporting documents published alongside the Neighbourhood Plan is a Consultation Statement which provides more detail of how and when public consultation and engagement was carried out, what the results of this were, and how these results have impacted subsequent development of the policies.

A Neighbourhood Plan Steering Group was formed by the Town and Parish Councils to lead on the project with the help of external consultants. Throughout the process the steering group ensured that the local community and stakeholders were kept informed of the process and were able to get involved in the development of the Neighbourhood Plan. Stakeholder bodies that were

consulted included Norfolk County Council, neighbouring parish and town councils, the Environment Agency, Natural England, Historic England, and South Norfolk Council, amongst others.

Communications methods used during the process included the town council website; parish magazines; posters; flyers etc. During the plan process, several public and stakeholder engagement methods were utilised, including online surveys, meetings and a face-to-face exhibitions. This culminated in a statutory, pre-submission Neighbourhood Plan consultation that took place with the community and stakeholder bodies and a follow up consultation on major modifications prior to the Plan being submitted to the Council.

The engagement and consultation process allowed the emerging policies to be discussed, sted and updated with local residents and stakeholders, before the draft Plan was fix is sed for submission.

Support has been provided by South Norfolk Council, in the form of officer guidance, but so through a grant award. Financial support was also provided by the national support body, Locality.

5. What do you believe are the potential communities' impacts of this licy

Please include:

- How the policy can meet agreed priorities
- Evidence gathered to inform your decision
- Partnership organisations worked with in the development of this policy
- Where you have consulted, Who and How this as informed the deciton/policy
- Any other groups impacted not detailed ab

Note: Impacts could be positive, neutral, or negitive and impact groups differently

As explained above, the overall intersion of the Northborhood Plan (as demonstrated by the Vision) is to encourage sustainable development and seek to benefit the entire community. The Neighbourhood Plan is required to demonstrate to contribution to sustainable development (encompassing economic, entironnental and social sustainability). This is addressed in detail within the Basic Conditions Statement, which is one of the additional, supporting documents that the qualifying body is required to a bmit alongside its Neighbourhood Plan.

The Neighbourhood Plant plicies cumulatively contribute towards the achievement of economic, social and environmental subjainability, which is summarised in the Basic Conditions Statement.

The Basic Conditions Call and also assesses the Plan against the National Planning Policy Framework Sustained Development Objectives. The following illustrates those Neighbourhood Plan opectives and policies that help to address the social sustainability objective within the NP F.

NPP 2021:

A social objective: to support strong, vibrant and healthy communities by ensuring that a sufficient number and range of homes can be provided to meet the needs of present and future generations; and by fostering well-designed, beautiful and safe places, with accessible services and open spaces that reflect current and future needs and support communities' health, social and cultural well-being;

Contribution through Diss & District Neighbourhood Plan Objectives and Policies:

Policy 2 Regeneration of the Waveney Quarter will help to deliver this objective by promoting improvements to areas of public realm.

Policy 6 Design will support the delivery of this objective by promoting high standards of design across the Plan area.

Policy 10 Walking and Cycling Network will help to deliver this objective by promoting improvements to walking and cycling routes which will help support healthy lifestyles.



Policy 15 Local Green Spaces will help to deliver this objective by promoting importments which will help support healthy lifestyles and changes that will support people wellbein.

6. How is it proposed that any identified negative impacts are mitigated?

Please include:

- Steps taken to mitigate, for example, other services that may be available
- If a neutral impact has been identified can a positive impact be achieved?
- If you are unable to resolve the issues highlighted during this sessment, pleas explain why
- How impacts will be monitored and addressed?
- Could the decision/policy be implemented in a different way?
- What is the impact if the decision/policy is not implemented?

This assessment does not identify any particular regative impacts, equalities-related issues concerning the Diss & District Neighbourhood can. This is the identification to the fact that the statutory planning process requires an assessment of the proposed plan's contribution to sustainable development as a matter of cours. Neighbourhood Plans are required by law to have undergone appropriate community and takehour constitution, and to demonstrate that policies are evidenced, justified, deliverable and sustainable.

If successful, and once made by South Norfolk council, the Neighbourhood Plan will primarily be monitored by Town & Parish cuncil but the district Council will also be able to assess its implementation from a development manner point of view and the determination of planning applications within the parish.

Signed by evaluator: Vicky West

Signed by resigns. head department: Helen Mellors

Please send your corrected forms to the equalities lead Victoria Parsons) to be reviewed and stored in accordance with our gal duty.

RE	EW DATE	Y
See	age 2 for	etails of reviews. Please send a copy of the reviewed document to Victoria

arson



Agenda Item 6 Cabinet 26 September 2 22

Update to the Local Development Scheme

Report Author(s): Paul Harris

Place Shaping Manager

(01603) 430444

paul.harris@southnorfolkandbl dland.gov.uk

Portfolio: Policy and External A. irs & Stronger Conomy

Ward(s) Affected: All

Purpose of the Report:

Amendments to the current Local Development Scheme to reflect changes to the timetable for the Greate Norwich Local Plan, South Norfolk Village Clusters Housing Allocations Plan and East Torwic Master plan SPD.

Recommendations

1. Calculate to recommend that Council approves the proposed amendments to the current of Development Scheme.

1. Summary

- 1.1 The Local Development Scheme (LDS) sets out the timetable for preparing new local plans and summarises what they are to contain. This report sets out amendments to the timetable for the production and adoption of the Greater Norwich Local Plan (GNLP), South Norfolk Village Clusters Housing Allocation Plan (VCHAP) and the East Norwich Masterplan SPD.
- 1.2 It is anticipated that the Greater Norwich Local Plan will be adopted in cuarted 2023/24, the South Norfolk Village Clusters Housing Allocations document in ea 2024 and the East Norwich Masterplan SPD alongside the adoption the GNLP

2. Background

2.1 It is a legislative requirement for the Council to publish a Local Development Scheme and to keep this up to date under section 15 of the Roming and Compulsory Purchase Act, as amended by the Localism Act. In land update to the LDS was agreed in February 2022 and set out the timetable for the production of the Greater Norwich Local Plan, the South Norfold Village Clusters Housing Allocations Plan and the East Norwich Masterplan SPL. This LDS can be viewed here: Local Development Scheme – Bros Yand and South Forfolk (southnorfolkandbroadland.gov.uk)

3. Current position/findings

- 3.1 The adopted LDS projected adopted the GMP in late 2022. The examination of the GNLP has taken long whan expected reflecting the discussion of potential modifications to the plan and considers or of the Natural England advice on nutrient neutrality that has published, without warning, during the examination process. To allow time or these maters to be resolved, it is now expected that the plan will be adopted in Contert 4.2 23/24.
- 3.2 The proposed submission version of the VCHAP was expected to be published June/July 2 32; submit for independent examination in November/December 2022 and adopted in late 2023. Completing the further technical work that needed to period out, including securing relevant information and assurances from site proposers, prior to the plan's submission has taken longer than anticipated. It is now typic ted that the VCHAP will be published during November, December or Januar 2022/23, submitted for independent examination in June/July 2023 and adopted in early 2024.
- The stage 1 masterplan was reported to Norwich City Council's Cabinet, as lead authority on 17 November 2021. The stage 1 masterplan was referred to South Norfolk's Regulation and Planning Policy Committee for consideration/comment on 25 January 2022. The subsequent Stage 2 Masterplan was endorsed by Norwich City Council's Cabinet on 8 June 2022. The Stage 2 Masterplan will also be referred to South Norfolk's Regulation and Planning Policy Committee for consideration/comment in due course. Delays to the production of the GNLP are reflected in the expected timetable for the East Norwich Masterplan, with potential for further revision prior to consultation on a proposed SPD. Subject to the

agreement of the partner authorities, it is currently expected that the Masterplan SPD consultation will take place in Q1 2022/23 and adopted alongside the GNLP.

4. Proposed action

4.1 To ensure that the latest timetable for the production of the GNLP, VCHAP and East Norwich Masterplan is properly reflected, it is recommended that the LDS be updated in accordance with the timetable set out in section 3 above.

5. Other options

5.1 Failure to update the LDS may result in non-compliance with the Localism of with implications for the soundness and legal compliance the Local Plan document.

6. Issues and risks

6.1 **Resource Implications** – production of the GNLP is being undertaken by a dedicated joint team comprising officers in an South Norfold and Broadland Councils, Norwich City Council and Marfolk county Council. Annual financial contributions towards the production of the GNLP have also been provided by the local planning authority partners.

Production of the South Norfelk Village Clustors Housing Allocation Document is being undertaken within existing office resources, supported by input from technical consultees. There are currently vacancies for 1.6FTEs within the Place Shaping Team.

A dedicated budget as become the available for the Village Clusters document for 2020/21 and 2021/22, his is being utilised to provide necessary external support including the precure from technical reports and the procurement of an online consultation patform. Remaining elements of this budget has been rolled forwards into 2022/23 and it is expected that elements will also need to be rolled forwards into 2022/21 to relief the revised timetable for the production of the plan.

The List Norwich Masterplan is funded by a public-private partnership led by Norwic City Council. South Norfolk Council is not a funding partner. Officer representation on the officer partnership board is being met within existing officer resources. Additional South Norfolk officer resource would be needed to support the insultation and adoption of the SPD.

- 6.2 **Gal Implications** Not having an up-to-date LDS would conflict with the Localism Act (2011) and result in emerging Local Plan documents not being 'sound' and legally compliant.
- 6.3 **Equality Implications** the LDS is not a policy but is the document that sets out the timetable for the production of Development Plan Documents. As such, it does not itself impact on equalities. The timetable allows sufficient time for community engagement, as required under the Council's Statement of Community

Involvement (SCI). The Development Plan Documents will themselves be subject to equalities impact assessment.

- 6.4 **Environmental Impact** none.
- 6.5 **Crime and Disorder** none.
- 6.6 **Risks** In addition to those risks identified above, it is possible that additional technical/planning issues arise during the examination of the GNLP, production of the Village Cluster Housing Allocation Plan or finalisation of the East Norwich Masterplan. Any changes to the timetable, would necessitate further hanges to the LDS and would be reported in due course.

7. Conclusion

7.1 For the reasons set out within this report it is necessary to update to US to reflect the amended timetable for the production of the Chater Norwich & cal Plan, South Norfolk Village Clusters Housing Allocation Plan, and the East Norwich Masterplan SPD.

8. Recommendations

8.1 Cabinet to recommend that Coccil approves the proposed amendments to the current Local Development Schement

Background papers

None



Contents

1.	Introduction	2
2.	The Adopted Local Plan	
3.	The LDS Programme	5
4.	Local Development Document Profiles	0
5.	Other documents related to the Development Plan Document	. 12
Appe	endix 1: South Norfolk Local Development Scheme Timetable – Schember 2022	. 14
Anne	endix 2: The Adopted Local Plan and Neighborhood Plan	15

1. Introduction

- 1.1 The Council is required to prepare a *Local Development Scheme* (LDS) under the Planning and Compulsory Purchase Act 2004 (as amended by the Localism Act 2011). The LDS is essentially a project plan which identifies, amongst other matters, the Development Plan Documents which, when prepared, will make up the Local Plan for the area. It must be made publicly available and kept up-to-date. This enables the public and stakeholders to find out about emerging planning policies in the area, the status of those policies, what the documents will contain and the timescales for their production.
- 1.2 In addition to providing information about the development plan documents in preparation, this LDS also provides de til about the preparation of Supplementary Planning Documents (LDF), and adopted local development documents, to provide a full account of the planning policies operating in South Norfolk. This document also terms to key documents supporting the production of the local Plan.
- 1.3 The South Norfolk LDS does not cover the Broads within South Norfolk, as the Broads A hority is a Local Planning Authority in its own right and produces its on LDS.

2. The Adopted Local Plan

Development Plan Documents (DPDs)

- 2.1 Development Plan Documents or DPDs, now more usually called 'Local Plans', are the formal policy documents which make up the statutory development plan for South Norfolk. Once adopted, these have full legal weight in decision making. The Council's decisions to approve or refuse any development which needs planning permission must be made in accordance with the policies in the development plan, unless material considerations indicate otherwis
- 2.2 The currently adopted development plan for South Norfolic comprises the following documents:
 - Joint Core Strategy for Broadland, Norwich and Sou Norfolk (the JCS), adopted in March 241, with amendments adopted January 2014;
 - South Norfolk Site Specific Allocations and Olicies Document, adopted October 2045:
 - South Norfolk Development Management Policies Document, adopted October 2015;
 - Wymondham Area Action Plan, Alopte Cober 2015;
 - Long Stratton Area Act, in Plant, adopted May 2016;
 - Cringleford Neighbourhood Pa, prode February 2014;
 Mulbarton Neighbourhood Pa, prode February 2016; and

 - Easton Neigh ourhood Plan, it de December 2017;

Further details on the bove can be found in Appendix 2.

- Each document (a art from Neighbourhood Development Plans) must be accordance with a nationally prescribed 2.3 procedure at out in the Town and Country Planning (Local Planning) ingland) Regulations 2012, as amended. At key stages of planthere an opportunity for the public to comment on ererging policies and proposals in the documents. At the the process, development plan documents must be subletted to the Secretary of State and be independently examined bua vernment appointed inspector to assess their soundness and le le compliance before they can be adopted by the Council and che into force.
- 2.4 Certain other documents must be published alongside each Development Plan Document, including:
 - a sustainability appraisal (SA) report of the DPD at each stage (a sustainability appraisal scoping report is prepared and consulted on at the start of the process to set out what sustainability issues and objectives the SA should cover and what evidence it will

use);

- a *policies map*, setting out the DPD's policies and proposals on a map base (if relevant);
- a *statement of consultation* summarising public representations made to the plan and how they have been addressed (called the "Regulation 22(c) statement");
- copies of any representations made;
- any other supporting documents considered by the council to be relevant in preparing the plan;
- an adoption statement and environmental statement (where the plan is adopted).

Supplementary planning documents (SPDs)

- 2.5 Supplementary planning documents (SPDs) help to separate and explain in more detail how the Council will implement particult policies and proposals in the local plan. SPD an also take the orm of masterplans or detailed design briefs for sites a pocated in the Local Plan. SPDs can be reviewed frequently and elatively straightforwardly to respond to change.
- 2.6 The National Planning Policy Camewood (NPPI) and Planning Practice Guidance (PPG) state that SPDs state be used 'where they can help applicants trake accessful applications or aid infrastructure delivery', and be ald not be used to add unnecessarily to the amplical surder on development. SPDs should clarify and implify existing to cy, not introduce new policy or include excessively detailed suidance.
- 2.7 Current SPDs a ptec v the Guncil are:
 - Worfolk Vace-Shaping Guide SPD (September 2012);
 - Guidalia for Bospotian Browning in Nov. Bosidential
 - Guideling for Recreation Provision in New Residential property SPD (September 2018)

3. The LDS Programme

- 3.1 With an adopted Local Plan for the whole of South Norfolk's planning authority area, the focus is now on maintaining an up to date Plan in accordance with Government requirements. The focus of this work is on the replacement of the oldest part of the Local Plan, the JCS, with a new Greater Norwich Local Plan (GNLP). As well as replacing the JCS the GNLP will also allocate the sites to deliver future growth, replacing sections of the South Norfolk Site Specific Policies and Allocations Document, and potentially some elements of the Wymondham and Long Stratton Area Action Plans, The South Norfolk Development Management Policies Document and some Neighbourh of Plan Policies.
- 3.2 The LDS also reflects the production of the South No. 16 Village Clusters Housing Allocations (VCHAP) Document. During purduction of the Regulation 18 draft GNLP it became approant that the charge of sites available in the village clusters across South Norfolk was not producing the potential options that would successfully across the requirements in those settlements. Come parishes are few sites submitted, often detached from the settlement or with other issues raised via the initial Housing and Economic and Availability Assessment (HELAA), consequently leading a potentially greater concentration of development in other settlements. With its more extensive rural area, significantly larger number of small settlements/parishes, and consequently larger requirement for village cluster allocations than Broadland, a work to address the Village Clusters in South perfolk is not being undertaken in a separate document. The overall strategy requirements, including the total number of new wellings to be allocated in the Village Clusters, will continue to be set out in the GNLP
- 3.3 The profit and time. Les for the GNLP and VCHAP are set out in Section 4 be w.

4. Local Development Document Profiles

Document Title	Greater Norwich Local Plan (GNLP)
Role and content	To provide the strategic vision, objectives and strategy for future development of the Greater Norwich area, to accommodate objectively assessed needs for growth and to identify specific sites for development in the period to 2038.
	The areas to which the policies apply will shown on the Policies Map.
	The GNLP provides the strategy context for the preparation of any lowers vel politic documents prepared by the third constituent district planning authorities, such as Development Management Policitation Area Action Plans.
Status	Development Plan Document/Local Plan
Conformity	The document must conform With the National Plannic Policy Lamework (NLPF) and should be accord with anding Javice in national the Planning Picture Guidance (PPG) and other Government Pricty Statements.
Geographical coverage	The three districts of Broadland, Norwich and bouth Norfolk, excluding the parts of thos districts falling within the Broads A control of the parts of the Broads A control of the Broads
Joint working arrangements (i. Thy)	The plan will be prepared jointly with Broadland District and Norwich City councils, working with Norfolk County Council.
Relations ip with the oted	The GNLP will supersede
	a) the Joint Core Strategy (JCS) for Broadland, Norwich and South Norfolk (adopted March 2011, amendments adopted 2014); and
	b) elements of the South Norfolk Site Specific Allocations and Policies Document (October 2015); and
	c) those other documents identified in the LDSs for Norwich City and Broadland District Councils
	The Wymondham Area Action Plan (October 2015), the Long Stratton Area Action Plan (October 2015) and the South Norfolk

	Development Management Policies Document (October 2015) will not be superseded, although there may be elements of the GNLP that add to, amend or replace parts of those documents.
	The GNLP will be a component of the overall South Norfolk Development Plan, in conjunction with the retained documents and any 'made' Neighbourhood Plans.
Evidence required	Includes (but may not be limited to):
May include selective reviews of the evidence base already in place for the	Strategic Housing Market Assessment(SHMA);
adopted Local Plan and new or updated studies where necessary.	Housing and Economic Land Availability Assessment (HEL/L.);
, necessary.	New Settlement Topic Page
	 Employment Town Centre a Retail Study,
	Viability Study
	Inflatructure study;
	lealth spact Assesment;
	Strategic hand ask assessment (S.RA);
	Water Care Study;
	ne Cape Character Assessment;
	Green infrastructure study; and
	Sport and recreation study.
	Plan must be accompanied by a Sustainability Appraisal (SA) and Habitats Regulation Assessment (HRA) which will
	draw on, and themselves be part of, the evidence base
Product n mir nes	Date

Product n my nes	Date
production.	December 2015
Call for sit — invitation to put forward specific velocitient sites for inclusion in the GNLP.	May-July 2017
Commission, prepare and publish evidence studies required to support the GNLP.	March 2016 – January 2019
Publish initial Growth Options	January-March 2018

and Site Proposals (Regulation 18) for consultation.	
Publish the New, Amended and Small Sites (Regulation 18) for consultation.	October – December 2018
Publish Draft Plan (Regulation 18) for consultation.	January – March 2020
Publish Pre-Submission Plan (Regulation 19)	February – March 2021
Formal submission of GNLP to Secretary of State (Regulation 22).	July 2021
Public Hearings start	January - N. rch 2022
Adoption of the Greater Norwich Local Plan.	Nanuary - March 25.

Arrangements for Production and eview

South Norfolk Governance: Led by Place Maping 7 am. Agreement at each stage through Cabinet. Full Council pproval at 1 quiz on 22 and adoption.

How will stakeholders and the community be involved?

The Council will accord with approved Statement of Community Involvement (SCI)

How will the department iewed?

The document will be monitored and reviewed as part of the Annual Monitoring Report process.

In accordance with the NPPF, Local Plans should be reviewed every 5 years. Such lew will need to determine whether any significant matters have arisen, for example through changes to national policy or the identification of additional development needs, that mean the Plan needs to be updated or replaced.

The current timetable proposes adoption of the GNLP in April 2023, approximately 6 years of commencement of plan production. Consequently, the first review is scheduled for late 2028.

Document Title	South Norfolk Village Clusters Housing Allocations document
Role and content	To allocate housing sites in the South Norfolk village cluster settlements, sufficient to meet the minimum requirements set out in the Greater Norwich Local Plan (GNLP).
Status	Development Plan Document/Local Plan
Conformity	The document must conform with the National Planning Policy Framework (NPPF) and the GNLP and should also accord with standing adv. in national the Planning Practice Granance (Prand other Government Policy Statements
Geographical coverage	Village Cluster parishes in Sou Morfolk Corocil, excluding the parts of those parishes falling within the Broads Authority Executive Area
	Village Cluster parishes a call parishes, except: Chedgrave; Colney; Costes av; Critigleford; Diss; Easton; Frachingham Earl; Frachinam Pigot; Hethersett; Hacham; Loddon; Long Stratton; Poring and; Receiphall w Haceston; Trowse w Newton; and Vymondham. The decument also excludes Indising site in: parts of Roydon and Heywood that wate to be settlement of Diss; parts of Tharston & Happer and relate to the settlement of Long Stratton; and plus of Contor St Edmund & Bixley and Stoke Holy Creat that relate to the settlement of Poringland ramingham Earl.
Joint working arrangements (if any)	Non
Relationship with adoptulocal plan(s)	South Norfolk Village Clusters Housing Allocations document will supersede elements of the South Norfolk Site Specific Allocations and Policies Document (October 2015).
Evidence in gired May include selective indence reviews of the indence for the	Will include: • Housing and Economic Land Availability Assessment (HELAA)
alread of place for the adopted Local Plan and new or updated studies where necessar	The document will draw largely on the evidence base that supports the strategic policies in the GNLP but will in certain instances require specific updates/additional work. This includes (but may not be limited to): • Strategic Housing Market Assessment (SHMA);
	 Viability Study; Infrastructure study; Health Impact Assessment; Strategic flood risk assessment (SFRA); Water Cycle Study; Landscape Character Assessment; Green infrastructure study; and

	Sport and recreation study.
	The plan must be accompanied by a Sustainability Appraisal (SA) and Habitats Regulation Assessment (HRA) which will draw on, and themselves be part of, the evidence base
Production milestones	Date
Commence document production.	January 2020
Call for sites – invitation to put forward specific development sites for inclusion as part GNLP Regulation 18.	January to April 2020
Publish Draft Plan	June 2021
(Regulation 18) for consultation.	
Publish Pre-Submission Plan (Regulation 19)	November/December/Lique 2022
Formal submission of GNLP	Ju (July J23
to Secretary of State	
(Regulation 22).	
Public Hearings start	December/January 2023/24
Adoption of the South Norfolk Village Clusters Housing Allocations Plan.	April/May 2024

Arrangements for Production and Review

South North Government: Led by Place Shaping Team. Agreement at each stage through Council approval at Regulation 22 and adoption.

will secholders and the community be involved?

The Council accord with the approved Statement of Community Involvement (SCI)

www.the document be reviewed?

The document will be monitored and reviewed as part of the Annual Monitoring Report process.

In accordance with the NPPF, Local Plans should be reviewed every 5 years. Such a review will need to determine whether any significant matters have arisen, for example through changes to national policy or the identification of additional development needs, that mean the Plan needs to be updated or replaced.

The current timetable proposes adoption of the in January-March 2024, approximately 4 years from commencement of plan production. Consequently, the first review is scheduled for late 2029.

Document Title	East Norwich Masterplan
Role and content	A supplementary planning document (SPD) for the East Norwich Strategic Regeneration Area to support policy in the GNLP for the coordinated redevelopment of the site and delivery transformational change of this key area Norwich.
Status	Non-statutory supplementary danning ocumen
Conformity	The document must conform whose Nation Planning Policy Framework (NPPF) the relevant site allocation policing the GNLP and should also accord with standing a vice in national the Planning Practice Guidal as (PPC) and other Government Policy Statements
Geographical coverage	East corwich wites including the Deal Ground, Utilities Site, Mr. Goney and Carrow Works itentified at East I witch masterplan map ¹ . This includes and with the local planning authority areas of which Cit. South Norfolk and the Broads Authority
Joint working arrangements (if any)	A polic-private partnership board has been formed to support the delivery of this ambitious apriong-term project – The East Norwich artnership. The partnership is led by Norwich City Council and includes representatives from Homes England, South Norfolk Council, Norfolk County Council, the Broads Authority, New Anglia Local Enterprise Partnership, Network Rail and the landowners.
Polations of 7th adopted local plan(s	The East Norwich Masterplan will be adopted as an SPD by Norwich City, South Norfolk Council and the Broads Authority to support policies set out in the emerging GNLP.
May include selective reviews of the evidence base already in place for the adopted Local Plan and new or updated studies where necessary.	The East Norwich Masterplan SPD is based on a specific masterplan study commissioned by Norwich City Council on behalf of the public-private partnership board. A number of board members have contributed financially to the production of the Study.

¹ East Norwich regeneration: Project overview | Norwich City Council

Production milestones	Date
Completion of Masterplan	October - December 2022
Public Consultation (Regulation 12)	January - March 2023 (Minimum 6 weeks)
Adoption (Regulation 14)	January - March 2024

Arrangements for Production and Review

South Norfolk Governance: Led by Place Shaping Team. Agreement at ear stage through Cabinet. Full Council resolution required for adoption.

How will stakeholders and the community be involved?

The Council will accord with the approved Statement of Community (SCI)

How will the document be reviewed?

The document will be monitored and reviewed as part of the Royal Monitoring Report process.

In accordance with the NPPF, Local Plans should be eviceded every 5 years, this will include the overarching allocation policy for First Norwicz within the GNLP. Such a review will need to determine whether by agnificant matters have arisen, for example through changes to protect policy or the dentification of additional development needs, that mean the policy nearly to be updated or replaced and by association whether any changes would be needed to the East Norwich masterplan.

5. Other documents lated to the Development Plan Documents

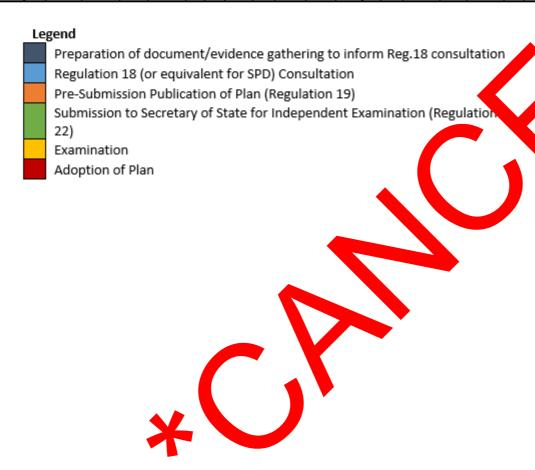
- Various other documents are required alongside the local plan, but do not form part vit. A **Statement of Community Involvement (SCI)** slows how the council intends to involve the community in plan pre-aratic. It planning decision making. The South Norfolk SCI was upon to in June 2019 to reflect changes to national legislation and will be kept under regular review.
- To ensure that plans and policies are effective, an **Annual Molitoring Report (AMR)** must also be prepared to record progress implementing the local plan and whether local plan targets are being met. From 2011, the AMR for South Norfolk has been incorporated within a combined monitoring report for the Joint Core Strategy prepared jointly by the Greater Norwich authorities.
- 5.3 The **Norfolk Strategic Planning Framework (NSPF)** is a nonstatutory strategic policy statement which sets broad targets and priorities for the next round of statutory Local Plans for individual districts and wider areas in Norfolk, facilitating joint working across

district boundaries and helping to fulfil the statutory Duty to Cooperate. Consultation on the initial NSPF took place from July-September 2017, and the document was subsequently endorsed by all of the Norfolk authorities. During 2019 it was updated to reflect the requirements of the revised NPPF, in particular (a) so that it fulfils the remit of a 'Statement of Common Ground' and (b) so that it reflects the new 'standard' housing methodology and Version 2 was endorsed by all of the authorities in late 2019. In order to keep the document relevant and up to date, Version 3 of the NSPF has been prepared and currently in the process of being individually endorsed by all relevant partner organisations.

5.4 Local Planning Authorities must to publish and maintain a statutory **Brownfield Land Register**. The register is intended to clude chails of any previously developed land suitable for housing, which is capable of accommodating five or more dwellings. The first Register was prepared for December 2017 and will be reviewed annually the paper. The Brownfield Register is prepared jointly by the Greater Norwich authorities.

Appendix 1: South Norfolk Local Development Scheme Timetable – September 2022

		2021														2022												2023															20)24					
	J	F	1	М	Α	М	Ţ	ı l	Α	s	О	N	1 [<u>Б</u> .	J F	F	М	Α	М	J	ı J	Α	S	o	N	D	1	FΙ	м	А	м	ı	1	9	s c) [N I	D .	ı F	М	I A	М	Ţ	J	Α	s	o	N	D
														Т	\top						П			\Box	\Box	╗		\top				T		1	Т			Т	Τ				T			\Box	\neg	\neg	
Greater Norwich Local Plan														T																																			
														Т																																			
South Norfolk Village Clusters Housing Allocations Document																																						I			l								
														T												•	~						1					\top											
East Norwich Masterplan SPD																													4																				
														T														\top		1																			
Policies Map - Update														Т																									Т										



Appendix 2: The Adopted Local Plan and Neighborhood Plans

Several planning documents are already in place to guide the council's decisions on planning applications: together these form the existing adopted Local Plan for South Norfolk. As these documents are already in use, they are not part of the formal LDS schedule set out in Appendix 1.

The documents making up the Local Plan must conform to national planning policy in the National Planning Policy Framework (NPPF), supported by national Planning Practice Guidance (PPG).

The Local Plan documents fit into a hierarchy with broad, strategic policies at the top and more detailed policies interpreting the strategic proach at a district or smaller area level.

For the Greater Norwich area (which includes South Norfolk), the adopter **Joint Core Strategy for Broadland, Norwich and South Norfolk** (15) is at the top of the hierarchy. The JCS was adopted March 2011, with amendments adopted in January 2014. It is a strategic punning of cument prepared jointly by the three constituent districts in Greate Nowich and provides a long-term vision, objectives and special strategy for development of the area to 2026.

The **Site Specific Allocations and colicies Document** identifies and sets out policies for site allocations bouth Norfolk indicating where development is expected to a substitution now and 2026. Alongside the Wymondham Area Action Man, the Cringoff d Neighbourhood Plan and the Long Stratton Area Action Plan, it responds to the requirement of the JCS to identify additional sets for appreximately 16,000 new homes in the district by 2026, over and above existing housing commitments at the JCS base date of April 2008. The also removes opportunities to accommodate the overall levels of around in joint and services anticipated over that period and to ensure that the ecan accommodate and located sustainably. It will also help to deliver the commodity facilities and green infrastructure and elements of the sustainable transport network required to support new development as it occurs, in accordance with the JCS.

Development Management Policies Document sets out a range of more detailed policies applying throughout South Norfolk which will be used in the council assessment of development proposals and to guide future council decisions on applications for planning permission. Policies cover a range of topics, building on the national policy principles for sustainable decisions and the strategic policies and objectives of the JCS. In certain cases, the policies also set out local criteria and standards for different kinds of development.

The **Wymondham Area Action Plan** guides development in the town up to 2026. The plan provides for at least 2,200 new homes and 20 hectares of employment land, in the context of: protecting and enhancing a 'Kett's Country Landscape' to strengthen the role of the Tiffey Valley; maintaining the strategic

separation between Wymondham and Hethersett; protecting the landscape setting of the town and abbey; and creating connections and linkages between green infrastructure.

The **Long Stratton Area Action Plan** will deliver at least 1,800 new dwellings, additional employment land, alongside the long- sought Long Stratton bypass to reduce congestion and pollution through the village in peak hours and improve connectivity along the A140 corridor.



The Localism Act 2011 allows for community led **Neighbourh od Development Plans** to be brought forward to complement the adopted Local Plan. The latest updates on adopted and emerging neighbourhood plans can be found on the Council's dedicated Neighbourhood Plan webpage linked below:

Neighbourhood Plans – Broadland and South Norfo' (southnorfolkandbroadland.gov.uk)



Agenda Proc. 9
South Norfolk Capinet
26 Sectemb 2022

South Norfolk Allocations Scheme: Family connection

Report Author(s): Richard Dunsire

Housing and Wellbeing Senior Manager

01508 533620 richard.dunsi southnorfolk broadland.gov.uk

Portfolio: Better Lives

Ward(s) Affected: All

Purpose of the Report:

To propose an amendment to be South Norfolk Allocations Scheme and to provide the rationale for doing so.

Recommendations:

1. Committee to a ree the proposed changes to the South Norfolk Allocations Scheme as the raph 4.

1. Sumary

- This report outlines our proposal to ensure equity of local connection criteria across South Norfolk and Broadland through an additional family connection clause in the South Norfolk Allocations Scheme.
- 1.2 Amough this is not a Ukraine specific policy change, it will have the advantage of enabling Officers to further support evacuees in our district, in particular those who have entered the UK under the Ukraine Family Scheme and who are now in need of housing advice and support.

2. Background

2.1 The current Allocations scheme requires those not yet homeless, but seeking a place on the housing register to meet local connection criteria including:

Be resident in South Norfolk for 6 of the last 12 months

or

- Be resident in South Norfolk for 3 of the last 10 years
- 2.2 In terms of Ukraine, officers have been very proactive in supporting those fleein, the ongoing combat in Ukraine. We have been providing community support to all evacuees whether that be through the Ukraine Family scheme or the Homes 4Ukraine scheme. A summary of the two schemes is given below:

Ukraine Family Scheme

Guests will be accommodated by family members.

Guests have 3 years leave to remain and can access public services

District statutory housing and homelessness duties can apply here (placement breakdown and move-on)

Homes for Ukraine (England)

Guests have 3 years leave to remain and can accessouble services

Guests have a named sponsor. A hour offer accommodation for at least 6 months

Hosts can receive a £350 er month thank payment

Sponsors/Hosts are subject to becks, including DBS, Housing and Welfare

Norfolk Courty Courty Courting receives £10,500 funding per person

District statutory housing and tomelessness duties can apply here to accement breakdow and move-on)

- 2.3 Unfortunately, placement breakdowns can occur, however within the Homes4Ukraine scheme we have been as a to successfully rematch those guest with new hosts. To add all but a few will a covered by the criteria at 2.1 above as Homes4Ukraine placement. The talk as 6 months therefore point one will allow them access.
- 2.4 Within the Ukrace Family Scheme, as there is no designated checking procedure, may be silv place cents are wholly unsuitable, for example with 2 bed flats, already fully abite 1,224 person family welcoming 4 further fleeing family members. This is placify them in a very difficult position. If they were to present to the Council as homelous, they would go into TA and then onto the register. However many of the families are happy to continue accommodating in the short-term providing there is access to the register. At present we cannot provide this access until the 6 month mandue to lack of residency.

3. Current position/findings

3.1 This issue is specific to South Norfolk as a clause already exists in the Broadland Allocations scheme to provide local connection for those who: 'Have a family member (parent, adult child or adult sibling) who lives in and has lived in Broadland for a continuous period of at least five years'.

3.2 Information has been collected that shows that since its inception in April 2021, a total of 46 (5.5%) applicants have qualified via the Broadland family local connection criteria. 11 of these had a need for sheltered housing. 10 out of the 46 also had a local connection to South Norfolk. This represents a very small number in relation to the overall number of applicants who qualified to join the Housing Register during this period.

4. Proposed action

- 4.1 To amend section 3.2 the South Norfolk Allocations Scheme: Qualification Rules include:
 - 'Have a family member (parent, adult child or adult sibling) no lives in an hydrodived in South Norfolk for a continuous period of at least five yes?'.
- 4.2 We do not wish to offer a different service to Ukrainians by vint of the authority that they have family in. By addressing this difference it will ensure to be are treated equally.
- 4.3 There will be some cases where we will rived to exercise literation, for example, where a Ukrainian has moved in with a fanty in our area, however, the family have resided in our area for less than 5 years. In such cases we will need to consider the housing need of the Ukrainian household of the base a housing need then we will utilise manager discretion on a less by use basis to waive the requirement for the 5 year residency of the family members.
- 4.4 There are discrimination concerns regarding only making this change for Ukraine nationals as it will be unfair and have potential political concerns if this is not also afforded to residents of South Norfock. By going through the Allocations Scheme their overall need will be represented in the band provided meaning those in greatest need will have more favourable access than those in less need. This will mean their needs are assessed in line with all residents in South Norfolk

5. Issues and ks

- 5.1 **Resource implications** There are no resource implications in making this ame time to Allocations Scheme
- Legal polications This amendment is proposed to support us to meet our statutory housing and homelessness duties under the Housing Act 1996 as amended by the Honelessness Reduction Act 2017
- Norfolk and Broadland Allocations Schemes. As noted in the report, this will support officers in preventing homelessness within Ukrainians accommodated in South Norfolk. However amending the Allocations Scheme as a whole, rather than a standalone Ukrainian policy, will ensure that no one particular group would benefit above others.
- 5.4 **Environmental Impact** There are no known environmental impacts.

- 5.5 **Crime and Disorder** There are no perceived impacts
- 5.6 **Risks** There are no other risks associated with these proposals.

6 Conclusion



- 6.1 The proposal to amend the South Norfolk Allocations Scheme strikes a in:
 - Providing equity of service across South Norfolk and Broadlag
 - Ensuring officers can continue to work hard to support and photent homelessness in our Ukrainian guests.
 - By amending the Allocations Scheme as opposed to transgeted poly, it loes not favour one particular group or exclude others

7 Recommendations:

1. Cabinet to agree the proposed changes to the South prfolk A Scations Scheme as outlined in paragraph 4

Background papers

None



Agenda Item: 12 Cabinet 26 September 122

Awarding of contracts in relation to the mobilisation of the Horizon Centre

Report Author(s): Debbie Lorimer

Director Resources 01508 533981

debbie.lorimer@southnorfolkan roadland ov.uk

Portfolio: Leader of the Council

Ward(s) Affected: None

Purpose of the Report:

Following the Council decision to move to the Horizon Centre, Officers are working on the mobilisation of the building. As reflected in the Future Office Accommodation Project – Appraisal and Business Case whinet port in May 2022, there is an element of fit out and works required to the building. The cost of this is subject to finalisation of the spatial design and substituted are procurement but is expected to be at a value that, under the Contract Procedure Rules, the subard of the contract will require a Cabinet decision. Due to the ambitious timelars to occupy the building to minimise the costs of running the current of reclinifications. Cost pressures on construction materials and to deliver the benefits of the most of the port seeks a delegation to enable the fit out and other contracts to be warded without delay.

Recommenda ons:

Cabinet to gree to:

The delegation to the Director Resources in consultation with the Leader of the council to award contracts for the fit out of the Horizon Centre and other contracts, that are over a £100,000, as long as they are within the overall budgets as outlined in section 2 of this report.

1. Summary

1.1 Following the decision to purchase the Horizon Centre and relocate the Council's headquarters, there is a need to procure fit out and other contracts associated with the mobilisation. The value of some of these contracts are likely to be above the £100,000 CMLT delegation. This report seeks delegation to award these higher value contracts so as not to impede the project, given the ambitious timeline for occupation.

2. Background

- 2.1 The Council held an Extraordinary Council Meeting on the it May where approved the purchase of the Horizon Centre, which will giver simificant financial and environmental benefits, as well as cultural benefits or the Officer One Team which will lead to improved performance and service deliver
- 2.2 The business case that members considered included an element of fit out and associated mobilisation costs within the overall cost of the delibery of the building which Members approved including the related budget. The entified in Appendix P of the May 16 Future Office Accommodation Project Appraisal and Business Case cabinet report, Wi-Fi is already included within the capital programme for replacement at current sites so with one reassigns. It can be Horizon Building.

In addition, the Building, Mechanic Lord Electroal surveys that were undertaken, identified some work that the stop completed to deliver a fully operational building. While the cost of this is contained within the five-year capital programme in the budget line for South Norfolk House, due to the profile of the expenditure there is a requirement obring forward some of the budget from the next financial year to this financial year and to reassign the revised budget to the Horizon Centre.

3. Current pos. on/findings

- Officers working to an ambitious timeline to enable the two Councils to take occupation in reason for this, is to deliver as quickly as possible the benefits that the rove will bring. In particular, the rising costs of heating & lighting the current readquarters and the inflationary impact on construction materials has increased the need to move quickly.
- Under the Contract Procedure Rules, contracts over £100,000 require Cabinet proval. To mitigate the delay this would have on the mobilisation project, it is proposed that the award of fit out and other contracts are delegated to the Director of Resources in consultation with the Leader of the Council, as long as the total cost doesn't exceed the overall budgets (see section 2) for the cost of getting the building fully operational.
- 3.3 For clarity, this delegation will be sought from both South Norfolk and Broadland Cabinets as both constitutions have the same limits for their Contract Procedure

Rules. If either Council does not agree to the delegation, then that will have consequences to the overall timeline for delivery.

3.4 As the spatial designs are not anticipated to be completed until the end of September it is not possible at the present time to estimate the value of these contracts, as the specifications for the work cannot be drawn up at the present time. However, Members can be reassured that the Procurement Team are part of the mobilisation project team and are involved in the procurement process to ensure any tendering or drawdown from frameworks is carried out in a cordain with the Council's Contract Procedure Rules.

4. Other Options

4.1 Cabinet could decide not to agree the delegation, this would mean that Officers would have to bring in a cabinet report for each contract they ask to award. Depending on the Committee meeting timetable this could require activitional Cabinet and Overview & Scrutiny Committees, interring additional osts and take up additional Officer and Members' time. As identified in 3.1 above there is also inflationary pressures on the cost of materials and the last of deeping the two existing offices open while the Horizon Contre is mobilise.

5. Issues and risks

Resource Implications – Delays the mobilication timeline for occupation of the Horizon Centre will mean a will including the dedicated revenue running costs associated with running the two existing buildings, which are much higher than the Horizon Centre. These costs were detailed in the Cabinet report on the 16 May in the confidential appendix P. In add ion, there is the potential for cost inflation on delivery of the Horizon Centre.

The involvement of the procurement team in the mobilisation project and the letting of an electric puld reassure members that due process is being followed in the award of any contracts under this delegation.

- 5.2 **Led Imp lions** None
- Equal Implications None
- 5.4 **Environmental Impact** The Cabinet report on the 16 May outlined that there is an 8% reduction in the carbon footprint compared to the combined carbon for print of the two existing offices. Therefore, any delay will have a negative impact on realising this benefit.
- 5.5 **Crime and Disorder** None

6. Conclusion

6.1 Following the decision to purchase the Horizon Centre and relocate the Council's headquarters, there is a need to procure fit out and other contracts associated with the mobilisation. The value of some of these contracts are likely to be above the £100,000 CMLT delegation. This report seeks delegation to award these higher value contracts so as not to impede the project, given the ambitious timeline for occupation which will ensure the Councils' deliver the benefits of the move as quickly as possible. These benefits include significant saving in ongoing revenue costs, especially at a time when the current cost of leating and lighting the two offices will be increasing due to the rise in energy phase and to mitigate against the cost of inflation.

7. Recommendations

Cabinet to agree to:

7.1 The delegation to the Director Resources in consultation with the Leader of the Council to award contracts for the fit out of the Horizon contracts and other contracts, that are over a £100,000, as long as they are within the overall budgets as outlined in section 2 of this report

Background papers

16 May 2022 Future Office Account dation roject. Appraisal and Business Case cabinet report



Agenda Item: Cabinet 26 September 2 22

Using intelligence to achieve a First-Class Customer Service

Report Author(s): Sinead Carey

Strategy & Intelligence Manag

Sinead.carey@southnorfolkand. adland v.uk

01508 533661

Shaun Crook

Transformation & Innovation Lea Officer

Shaun.crop@south orfolka. oroadland.gov.uk

01508 5353

Portfolio: Gernance all Efficiency

Ward(s) Affected: A

Purpose Report

The purpose of the reports to set out how the Council proposes to use data and intelligence of the delivery of the ambitions set out in our Strategic Plan 2020 – 2024, a simulated seliver a first-class customer service for our communities and businesses.

Recomme dations:

- 1. Calmet to recommend to Council the agreement of funding to establish a business Intelligence Service as set out in section 4.7 of the report.
- 2. Cabinet to recommend to Council that funding for 2022/23 is drawn from the corporate contingency.
- 3. Cabinet to recommend to Council that funding for the Business Intelligence Service is built into the base budget from 2023/24.

1. Summary

1.1 This report sets out how the Council proposes to use data and intelligence to drive delivery of the ambitions in our Strategic Plan 2020 – 2024, and ultimately deliver a first-class customer service for our communities and businesses.

2. Background

- 2.1 The Council agreed in March 2020 to move forward with implementing the fouryear Strategic Plan which sets out the vision and priorities of the Council
- 2.2 At the heart of the **Strategic Plan 2020-2024**, is the vision for our **Sec.**:

'Working together to create the best place for everyone flow and future generations'

- 2.3 This vision is underpinned by the Council's strategic priorities
 - Growing the economy
 - Supporting individuals and empowering communities
 - Protecting and improving the natural and built pvironment, whilst maximising quality of life
 - Moving with the times, working smally and collaboratively
- 2.4 The first three of the strategic prior ies outlines above are service driven ambitions. The last ambition set a priorit for how we will work in order to deliver the plan. As part of this, our key arbit in for the two Councils is to use the best of technology, customer insight and the right requires to deliver value for money services for our customers.
- 2.5 How we said we would chieve this n our **Strategic Plan 2020-2024**:
 - Continuously charging selves to ensure we utilise our resources in the best posible way and seize opportunities as they arise
 - Becoming an agric, lible and collaborative organisation, working across traditional legal government/organisational boundaries and driving and parting quick to the changing environment
 - Onting a simproving our customer service offerings to best meet our cultomers' needs, using evidence and data to drive our services
 - Columning to use the best technology for the job in hand and making best the opportunities that digital ways of working can bring. Alongside raking our digital platforms easy to access
 - vesting in our team and technology to develop a forward thinking and growth focussed organisation
 - Trying out and testing new approaches and ideas, using the best evidence that we have to inform our decisions and sharing best practice
- 2.6 To date, we have embarked upon an ambitious transformation agenda, with improving and exceeding our customer expectations at the heart of our work. Over the last couple of years and in context of Covid, the Council has delivered a range of successful projects aimed at improving customer experience:

- We have launched a new housing system, giving our customers more flexibility to choose their own home
- We delivered a single website and email address for the Councils, providing us with a platform for improving our digital services for customers
- We agreed a new Customer Charter and resources dedicated to customer insight, agreed by Members in July 2021
- We introduced a new customer satisfaction survey, helping us understand and act upon customer feedback to help us continuously improve services in the future
- We implemented a single telephony system across both councils which allows us to have better understanding of our customer demandon our services
- We have implemented a range of projects to enhance our use of technology across the organisation e.g., Microsoft office 3.5, underplaned by our ICT & Digital Strategy, agreed by Members in Vey 2021 (bouth Norfolk). This Strategy also sets out one of the key pills as for access of delivering a first-class customer service being driving a first-through greater use of data and intelligence
- 2.7 We have the ambition to deliver a first-class customer service, but we know there is more we can do to drive us forwarded pairs and enable us to deliver this ambition more effectively. The recent work down by the Broadland Members Collaboration Working Group also identified using the siness intelligence as being critical to improving the services we provide to our customers.
- 2.8 As set out above, our Strategy. Plantas clear that we would utilise evidence, data and the right technology to help us implice our services for customers. As part of the SPARK Transformation Programme and outlined in the Delivery Plan for 2022-24 (see reference MT1 of the Plant, Members have already agreed, as a priority, to deliver a transfer nation business intelligence programme of work. This is a key area we have identified we can do more, and the remainder of this report sets out the remainder of this report sets.

3. Cumt position findings

Context

- b.1 Demandacross the whole of the public sector is rising, with residents and busiless is under pressure and needing growing support from local government; part ularly in the recent context of Covid and the cost of living crisis. This demand is redicted to grow further over the coming years both nationally and locally, with increase in population and growing older population. For context, Broadland and South Norfolk combined is predicted to see 19%¹ increase in the population by 2043.
- 3.2 Alongside this, we know that generally, customer expectation is also changing with more of a drive towards 'on demand' type services, providing services in a

-

¹ ONS

- flexible way to suit different types of customer need and providing good quality services delivered in a timely and efficient way.
- 3.3 With this context, there is a need for us to effectively understand the needs of our customers better, including those who use, or will use, services and the key outcomes that need to be achieved. In order to do this, we must have good access to, understanding of and use of data and intelligence (termed 'Business Intelligence') to both inform our service delivery, and drive transformation of our services in the future. This will also help us to inform our future strategy and delivery plans for the Council in the coming years.

Our use of business intelligence

3.4 Intelligence and data is critical to the Council as it will help is to be der manage demand, identify savings and make more accurate forecast for the future both in terms of finance and performance. Business Intelligence can be used or both customer insight, but also operational insight, uncorpinning service elivery and effective use of resource:

Table 1 – business intelligence benefits

Customer Insight & Intelligence	peration Insight & Intelligence		
Understand the needs, wants and	En bles conitoring of business		
preferences of our customer and	actives (in real time if needed) to		
target services accordingly 7.	enaure we deploy our resources in		
government grants)	most effective way		
Ability to make evice nce-based	Helps to identify what is working,		
decisions on service levels, location	what might be inefficient and help		
and resources to leet custom	inform continuous improvements in		
demand	services delivered to our customers		
Better support with g our	Provides clear evidence for both		
communications in pugh greater	strategic and operational decision		
awaren ss and tanding of the	making		
customer brough the data we hold			
ds us to in rm service changes	Allows for openness and		
asec in customer trends (e.g. 'on	transparency of our data internally		
ema d'scice)	and externally		

Other local authorities have made use of business intelligence in a variety of way book is an overview of examples from different Councils have what they have done using intelligence however it should be noted that in each case they will have gone through a process, with the right resource and over a period of the, to get the quality of their data right and held in a central location.

Having open and transparent data

 Cornwall Council has used data and intelligence to enable 'data driven councillors' – by providing access to real time data from Council services, allowing for Councillors to look at service performance, but also understand their local constituent's engagement with services by postcode

Using Data Analytics to predict trends

 London Borough of Barking and Dagenham have been exploring data and predictive analytics as part of their focus on improving preventative and Through this, the borough is working to use predictive analytics to etermine which households are at risk of becoming homeless before it has been

Bringing data sets together to provide new insights

Suffolk County Council and local health services are using data, help thate
an integrated service to shift funding towards preventable work and away from
costly reactive service and improve the culture and effect mess of
performance management. This has allowed them to diagnore process in a
system more easily such as why there are high numbers of performence who have
delayed transfers of care from hospitals to reside tial settings.

Using data to provide better reporting

• North Norfolk Council publish their performance against their strategic measures on their website to inform residents and sustomers of how effectively they are delivering. They currently do his through a product called InPhase which enables them to provide reports and visualisations both internally and externally. The technology we are proposing to use for the Business Intelligence Service and enable use produce those types of report and visualisations and such more, but we nout the restrictions which come with using a third-party provider.

Current state

- 3.6 Across the Council, we hold, manage and maintain significant amounts of data about the services, we have some services, or parts of services that use data to analyse, understand and improve their operational delivery. But we also have areas where we only use data to meet statutory or delivery plan stratus reporting requirements.
- Fram ork At present, neither Council has a framework for how we plan to use, manage and store our data and intelligence. This means we do not have a constant approach and are potentially missing out on opportunities to improve our se and analysis of intelligence.
- ways, from utilising existing tools linked to specific service systems, extracting data from systems and placing it into MSExcel Spreadsheets and sometime using paper forms. We know this approach has a range of associated issues such as; risk of data corruption (being copied from one place to another), data integrity and difficulties in retrieving previous data as there is no central storage repository or system.

- 3.9 **Using data and intelligence to inform services** as we currently have no central data store or reporting system in place, extracting data and intelligence from our systems is time consuming across the organisation and often, hard to access. Each service area where a system is used, has its own methods of extracting data and intelligence, which is often stored in multiple places and in a range of formats. This makes it difficult for us to bring together different data sources from different services to help us identify customer trends and improved customer journeys.
- 3.10 Using data and intelligence to understand our performance understanding and reporting on our performance as a council at present, is largely amanual process. Due to the challenges set out above, understanding our performance, which should be something we are able to do all the time, is often time counting and difficult and draws on staff resources just to gather does. This of resource that could be better used to analyse the data and provide insign to be improve services for customers. Our longer-term ambition is to enable terformation to be accessed automatically (both internally and potentially externally) and made available at touch of a button.
- 3.11 **Skills and resources** at present, whilst we have staff excess the organisation who are responsible for producing data all some analysis, we do not have dedicated staff with the right skills with can provide degree levels of insight and analysis.
- 3.12 As prioritised by Members in the politory Plan 2022-24, work has been underway, working in partnership with a sultar s, to expore the opportunities that business intelligence and data could bring to the granisation. This exploratory work has been to date, funded to ough the Covid budget. This work has included delivering a 'pilot' project based to our teleph my system and utilising an analysis and visualisation tool can be resolved to each 'PowerBl'. PowerBl allows the organisation to visualise the data to how meet different data sets and bring the data to life. The purpose of the pilot was to explore whether we were able to bring our data into a single Norage, print transform and visualise data using an in-house solution and a view to be resources and costs to deliver a service for business into the property of that been successful and has given us:
 - A ceater inderstanding of customer contact e.g. successful calls, candonment rates, wait times, average call times, call types. This will low us to be able to manage our service resource more effectively. The ability to identify trends in our customer contact behaviour e.g. peak call times, by day or by hour. This will allow us to make sure we have the right resource at the right time for our customers.
 - The ability to predict future customer behaviour to anticipate changing demand on services.
 - The ability to focus on the analysis by providing the data automatically, it
 has enabled services to focus resource and effort on insight and analysis,
 to improve services and better manage resource.
- 3.13 Alongside the above pilot on telephony, we also conducted some initial work looking at housing and homelessness data. Even at an early stage, this provided

- insights which we would not have identified in a normal course of events (e.g., it allowed us to visualise those on the housing list by geographic location and their most recent application date).
- 3.14 The pilot as set out above provided the assurance, knowledge and evidence that the proposed model for business intelligence is the right approach for the Countries moving forward.

Strategic drivers for change

- 3.15 **Service delivery for customers** as demand for services is changing it is even more important for us to understand this demand in more detay and many sure vare able to ask the right questions to improve our service of tring. It is key treate able to not only use data and intelligence to understand that has happened but also to understand twhy is it happening, what could we do a fearably, who happens if we change xyz' and predict what might happen in the future.
- 3.16 Wider context local government has faced a sust ined reduction in the funding from Central Government over the last few years, with district councils having taken the hardest financial hit², with districts seeing a 35 cm auction in the overall real terms spending power between 2010 cm and 2020-21. Broadland and South Norfolk Councils, like many local Authorities, antinued operate in a climate of financial uncertainty with increasing demands of secrices alongside unpredictable future changes to government adding, come the potential changes to the Business Rates Retention Scheme and the fair funding Review, as well as a lack of clarity around the New Homes Proceeding. This context provides the Council with the need to continuously review our service believery models to ensure they remain efficient, effective and elevant to correct customers. Key to this will be the data, intelligence and insight we use to in orm the decisions we make in the future.
- 3.17 **Open and Transparent Services** both Central Government and the LGA are promoting an increasing need for local government to release open data, enabling data and instance be used more meaningfully to engage with the public and other public services. Recently, the Levelling Up White Paper also announced Governments must towards establishing a new independent body in England focused could be as a new Spatial Data Unit, aiming to empower citizens with a formation about their local area and drive data transformation.

4. Propsed action

Ip der for us to take advantage of the benefits that intelligence and data could give to use to improve our customer offering, it is critical that we invest in the right resources and technology. To enable us to do this, it is recommended that we invest in establishing a new Business Intelligence Service, alongside the proposed technology required. The proposal for this is outlined below.

² Analysis by the Institute for Fiscal Studies

Business Intelligence Service

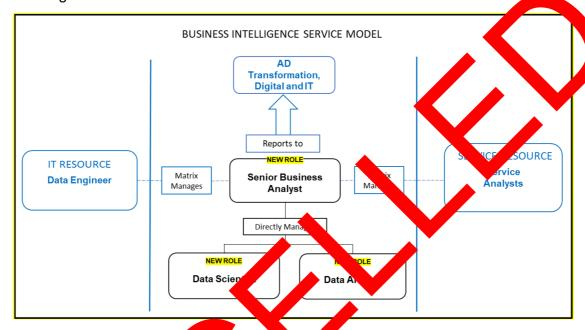
- 4.2 We are proposing to establish a new Business Intelligence Service across the organisation. As set out above, this is something we do not currently have within our existing resources. A business intelligence service will enable the organisation to deploy, manage and use business intelligence tools and technology to improve customer services.
- 4.3 Below is an overview of what the new service would be doing:
 - Provide a secure repository of 'clean' data which becomes a tested and consistent reference point for reporting, trend analysis, planting, decision making and cost/benefit analysis.
 - Automate reporting to reduce time spent on resource itensive, in qual data gathering will release capacity to focus on high value prformal and data analysis.
 - Produce, up to date, dashboards which provide key performance data, at the touch of a button, right across the organisation. This is not both internally (team leader through to senior leaders) and eventually externally (members and residents)
 - Provide a tool for innovative analysis of service cota and releases existing
 resource time to carry new insights which identify a last for improvement,
 savings, revenue generation and information decision making.
 - Facilitate cross organisational data analysis are open opportunities for wider data sharing with over organisations in a secure and controlled way.
 - Provides a basis for many telegent technologies which we may want to consider that will suggest see transformation.
 - Supports complifice with data traction legislation and provides an auditable repository for data Provides consistency of data and data governance projection
 - Embeds specialist skills within the One Team and standardises reporting functionality which was able us to build a cohort of Power BI expertise remaining the rist of a single point of failure.
 - Delive's a next recalable 'in house' solution over which we have the control camend, change, develop without incurring further costs. Surrently revices spend considerable time running both regular and adhoc costs to meet reporting requirements and requests for information. We anticipate that moving to this approach will release capacity that can be adeployed onto analysis that we help us understand how best to deliver revices to customers in the most effective and efficient way and to drive continuous service improvement.

echnolog to enable the service

intelligence model 'in-house' using tried and tested tools from the **Microsoft suite** of services (Microsoft Azure and Microsoft PowerBI). This enables us to build our central data storage at a pace which is suited for the organisation. Whilst these tools are already available and used by the Council, to deliver the proposed business intelligence model, we need to increase the capacity and usage of the tools, which will require investment for the Council (see table x below).

Resources to enable the service

4.5 We anticipate that the Business Intelligence Service will need specialist resource to ensure that the service is correctly managed, governed and has sufficient resource to deliver and maintain a range of services across the organisation. The table below shows the key roles, where they will sit in the structure and includes a brief overview of the responsibilities and connections will existing roles.



Senior Business Analyst – Responsible for governance of the Business Intelligence Service. Reponsible for interpreting data to provide insight and analysis to the organisation. Line canagement and matrix management responsibilities for the team

Data Scient 1 – Respublie for modelling and transforming data to create an information resource for the Data Analysts

Data Analy Responsible for interpreting data to provide insight and analysis to the organization

Costs of service

- The osts of operating a Business Intelligence Service which can support and service the needs and requirements of the whole organisation are set out in table below in paragraph 4.7
- 4.6 This is breaks down between the costs for technical products and cost for the resources and consultancy.
- 4.7 We know that Data Analysts and Data Scientists are highly sought after and can be difficult to recruit in the marketplace. The resources budget we are asking for gives us the flexibility to tailor our approach to as required. This could be though

substantive recruitment, by growing our own skills through graduate apprenticeships, buying in specialist consultancy as needed or a mixture of all of these approaches.

Business Intelligence Service (costs are based on 22/23 prices)			Budget Required (£	:)	X
	2022/23	2023/24	2024/25	2025/26	EUL
Technical Costs	0	12,868	15,146	19,861	19,861
Resource &	45,281	121,241	171,910	166,910	166,910
Consultancy Costs (on-costs included where relevant)					
Totals (combined)	45,281	134,109	187,056	1 3,771	186 771
(45/55 applied) BDC	20,376	60,349	84,175	4,047	84,04
SNC	24,905	73,760	102,881	1 77 f	1,00,724

Next steps

- 4.8 Following agreement to fund a new business intelligance service for the organisation, there are some key activities which will take a set out below:
 - Recruit to the roles required and cable to technology in the most costeffective way, to deliver the secret as outlined in ection 4.5
 - Begin a phased roll out of the ousine cointelligence model across the organisation this will be done by langing operational data into a central data store on a service-by-scale ball.
 - Work with services to start using the read and intelligence to drive improvements to sovices for customers
 - Design and developed new operand transparent approach to providing our strategic performance data on a revenue website.

5. Other optices

5.1 The coan option to continue as we are currently and not investing in a new intergence revice and operating model. However, this would come at the risk of not being able to fully achieve our ambitions of driving a first-class customer service. We would continue to have a less effective and efficient way of utilising intelligence for the customer and service improvement. The desire from service area for data insight and analysis will continue to grow nevertheless and if we cannot provide this as a service within the One Team then we will need to buy in services. Recently one of our services areas purchased a 12month contract for a specialist data analysis and insight service at a cost of £40K per annum.

6. Issues and risks

6.1 **Resource Implications** – The proposals listed in section 4 above outline the costed model for delivering a Business Intelligence Service to achieve a first-class

customer service offering. These proposals include the funding required to deliver this model and will be an increase to the existing budget for the Council.

- 6.2 **Legal Implications** None applicable to this report.
- 6.3 **Equality Implications** None applicable to this report.
- 6.4 **Environmental Impact** None applicable to this report.
- 6.5 **Crime and Disorder** None applicable to this report.
- 6.6 **Risks** None applicable to this report.

7. Conclusion

7.1 In summary, this report has set out how the Council proposes it use cata and intelligence to drive delivery of our ambitions in our Strategic Plant 20 – 2024, and ultimately deliver a first-class customer service is our compunities and businesses. As demand changes, expectations grow and the context we are working in evolves, it is ever more imported that we are a context to efficiency and effectively access, manage, maintain and unjour data and intelligence as an asset, to improve our customer offering.

7.2

8. Recommendations

- 1. Cabinet to recommend a Council the a rement of funding to establish a Business Intelligence ervice as stout in section 4.7 of the report.
- 2. Cabinet to recommend a Council that funding for 2022/23 is drawn from the corporate continguogy.
- 3. Cabinet to recommend to Council that funding for the Business Intelligence Service is a liting the use budget from 2023/24.

Backgroul pap

Delivery Pton 2, 22 – 2024

CT & Digit Strategy



Agenda Item: 12

Cabi

26 September 2022

Annual re-ratification of Strategy for Norfolk Strategic Flood Alliance

Report Author(s): Nick Howard

Assistant Director Regulatory

01508 533787

nick.howard@southnorfolkand. padland.gov.uk

Portfolio: Clean and Safe Environment

Ward(s) Affected: All wards

Purpose of the Report:

This report presents the slightly updated it infolk Strategic Flood Alliance's Strategy for annual re-ratification, or year on from its riginal ratification by Cabinet. Information is provided to outline how the count land the wider Alliance is delivering against the Strategy, and against the wider needs of our communities facing potential threats of flooding.

Recommendations.

1. Calculate the High Norfolk Strategic Flood Alliance Strategy 2022 as set out at Appendix, and note the progress being made.

1. Summary

- 1.1 The Norfolk Strategic Flood Alliance's (NSFA) Strategy, ratified by Cabinet on 13th September 2021, requires annual re-ratification. This helps to keep high-level action to tackle flooding high on the agenda. Re-ratifying the NSFA Strategy for a further one-year period will endorse and support the approach being taken.
- 1.2 Progress is being made by the NSFA on a range of flooding actions both within South Norfolk and more widely across Norfolk.
- 1.3 Local action outlined at paragraphs 3.3 and 3.4 is being taken across the district working with local communities in flooding awareness, prevention, mitigation, preparedness.

2. Background

- 2.1 The flooding experienced across Norfolk over Christmas and No. Your 2020 caused widespread impacts. Responding agencies resources were severely stretched and there were inconsistencies in the responses in different local authority areas. Residents were confused about which trend to contact for help and what level of response they could expect.
- 2.2 Following that flooding, the Norfolk strategic Flood Affance (NFSA) was established in early 2021. Chairs a by Lor Danna the work of the Alliance has involved strategic lead officers as Leguers from a range of agencies involved in flood response and water manager out across the County. The NSFA membership includes, a long others, we Florironment Agency, Anglian Water, the Association of Drainage Authorities the Water Management Alliance, Water Resources East, the Norfolk Resilience Forum, the Broads Authority and Norfolk's local authorities. The Norfolk Strategy was considered and ratified by Cabinet on 13th September 2021. This strategy will be presented annually for re-ratification to maintain a high profile. This re-ratification is perhaps unusual, but it is appropriate given the content of making improvements in flooding problem-solving and improving further prevention and mitigation.
- Their are only anding flooding issues where ownership of and responsibilities for land, these and drains has been unclear. The NSFA is able to highlight these areas and drive these issues forward at a more visible level than previously. The NSFA is intified lists of priority flooding sites of concern for special attention, known as Tranche 1 and Tranche 2.

3. current position/findings

3.1 The NSFA has brought various agencies and interests together successfully. It originally produced a set of guiding principles, the NSFA Strategy, and Tranche 1 and 2 lists including a number of locations for focussed attention in South Norfolk. Progress has been made in a number of locations towards the aim of developing costed, funded solutions to ongoing or periodic flooding. The NSFA was also instrumental in the establishment of Coastal Flooding and Inland Flooding tactical

coordinating groups which have monitored and supported the progress of developing solutions to flooding at Tranche 1 and 2 sites. Much of the progress made would have been difficult to achieve without the focus on the NSFA and its Strategy.

- 3.2 The NSFA Board meeting in July 2022 received an annual report for the previous period of one year, an updated campaign plan and a slightly updated version the Strategy for re-ratification in 2022.
- 3.3 The Council has enhanced staffing resources to focus on flooding though a Flooring and Water Management Officer and, by working with communities, to promote are enforce where necessary the free-flowing condition of land draws to promote or minimise localised surface water flooding.
- 3.4 Through this dedicated staffing the aims are to:
 - 1. Bring strong expertise and organisational knowledge to a 'card focus on flooding, closely engaging with key stakeholder, and local communities.
 - 2. Offer sector-leading proactive service for flood prention nitigation, advice and support.
 - 3. Develop a strong action-focused profile and providing strong reassurance, planning and responses, developing a track ecos, of results.

Key planned activities for Regulary rvices and the Flood and Water Management Officer will in the:

- a) Identifying and marping flood risk threatened areas and past incidents, including surface veter flooding
- b) Prioritising higher risk bood-the attened local areas within the district for close attention, engaging with recal communities and representatives.
- c) Deliver this consultation responses to maximise positive influence of flood prevention, mitigation, protection and resolution of ignificant is used and concerns. Doing this internally on non-major proposed ewarelopments and working with the Lead Local Flood Authority to maximuse a poke consultation on major proposed developments.
- d) De elop and deliver flood prevention and preparedness education and advice as phased programme of activity to equip local people and ensure spensibilities are understood and exercised.
- e) ursuing a prioritised work programme to promote, inspect compliance with and enforce where necessary the responsibilities of riparian owners, prioritising for close attention and working through the areas of greatest risk. This will involve practical inspection and community work by a practical inspector gathering information to enable informal and formal enforcement.
- f) Enabling better local community outcomes through flooding and water management policy and funding, strategic and partnering focus, strong positive relationships with stakeholders and key partner agencies.

g) Promoting local community resilience (flood action groups, community emergency plans, etc.).

4. Proposed action

- As reported previously, the NSFA has proposed that, on an annual basis, members are invited to reaffirm their commitment to working in the Alliance and the delivery of collaborative working in accordance with its guiding principles an NSFA member the Council, by ratifying each year and then adopting the Strategy into its strategic plans, helps to add weight and brings greater unity of purpose as well as coherency and consistency to bear on flooding action.
- 4.2 The NSFA Strategy has received minor updates for 2022 and is prefented Appendix 1 for ratification for a period of one year.

5. Other options

5.1 Cabinet could decide not to re-ratify the NSFA Stratogy for a further one-year period.

6. Issues and risks

- 6.1 **Resource Implications** The NSTA Strategy peks of gain a consensus approach bringing new focus to tember gencie. Existing resources. Reratification of the Strategy as proposer laises no new resource implications.
- 6.2 Legal Implications Mare.
- 6.3 **Equality Implications** No equaling implications have been identified in connection with an addition of the ISFA Strategy.
- 6.4 **Environmental Impa** Localised flooding has evidently become more frequent in the Unite roing and of this is expected to continue and, potentially, to worsen. The NSFA Stategy (in conjunction with other agency plans, procedures and mitigations) will assist Norfolk residents to become more resilient to flooding. If any major sheme are brought forward the Council will have a key role in environmental message processing the projects and schemes as necessary.
- Crime and Disorder There are no identified crime and disorder risks associated with this eport.
- 6 Riss None identified other than set out above.

7. Conclusion

7.1 There are strong benefits in taking a multi-agency approach through the Norfolk Strategic Flood Alliance and keeping flooding action high on the local, regional and national agenda. Re-ratifying the NSFA Strategy will for a further year endorse and support the approach being taken.

8. Recommendations

8.1 Cabinet to ratify the Norfolk Strategic Flood Alliance Strategy 2022 as set out at Appendix 1, and to note the progress being made.



NORFOLK STRATEGIC FLOODING ALLIANCE - OVERALL STRATEGY (2022)

The purpose of the constituent members of the Norfolk Strategic Flooding Alliance (NSFA) is to work together so that Norfolk communities and infrastructure are safer and more resilient to the risks of inland and coastal flooding and better placed to ensure adequate water supplies during droughts.

Introduction. The NSFA was formed following recognition that the county-wide response t flooding and flood-related risks is incoherent and improvements are required to protect and reassure Norfolk communities. Members of the NSFA are united in their determination to e to collaboratively and transparently across boundaries and structures to improve the responsi flooding and increase the coherency and consistency of flood risk management. The que selling point of the NSFA is that it represents a single point of focus and collaboration for all floor challenges facing the County of Norfolk. As the NSFA enters its second year it the strategy should be updated to reflect the experiences of the last year. plan that prioritises and sequences our actions and objectives.

OUR GOALS

- Our Vision. The NSFA will be successful through the cool pated actions of the statutory 2. authorities from central to local government, through to commercial impanies, and and property owners large and small, their communities and individuals themselves. a reg the people of Norfolk will have a high level of confidence that flood are as low as re mably practicable and are being managed within the overall context of improved after management.
- 3. Our Objectives. Our objectives are:
 - , integrated and sustainable approach to water Maintain a transparent, colla rati a. orfolk the is applied coherently.² management issues across the inty o
 - Provide a cooper ve approach to loggregional and national funding opportunities to mitigate Norfolk's floo risks.
 - to im ment w Examine ho le river management best practice for inland waterways from catch. nt area. tne sea.
 - planning system across the County is coherently applied d. cerbate the flood risks to new and existing residents and communities. and does not
 - egory one responders and other relevant bodies, so that when they cepari delivering their statutory or lead-agency responsibilities they will, where te, collaborate through the Norfolk Resilience Forum (NRF) to:
 - enable the Local Lead Flood Authority (LLFA) to compile a common flood risk
 - II. Maintain a consolidated action plan that maps multi-agency activities and
 - III. ensure local flood resilience and the response to flooding events, are streamlined and cohered across the County,
 - IV. achieve synchronised initiatives across Norfolk that mitigate the risk of flooding and enhance communities' local resilience, and

¹ These are distilled further into a series of actions and tasks in Annex A.

² This will include an understanding of other water management strategies and activities already in practice through other bodies and organisations.

- V. deliver a programme of exercises to confirm NSFA effectiveness and assure progress development.³
- VI. instil an approach that increases the effectiveness of a plan-mitigaterespond-recover continuum.
- f. Enhance the confidence of Norfolk communities through regular public communications and engagement on flood risks, mitigation measures and resilience / self-reliance initiatives.
- g. Complete an Integrated Norfolk Water Management Strategy.⁴
- h. Deliver a united Norfolk view on flooding and water management issue to Central Government.
- i. The function of the NSFA becomes a business as usual (Bau) function where strategic direction, oversight and leadership is provided by an electroneader and the La

OUR APPROACH

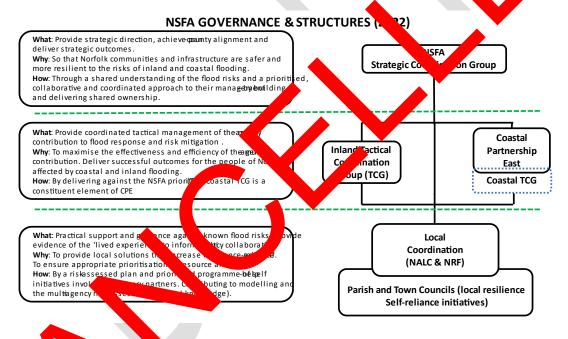
- 4. **Our Principles.** Our guiding principles are:
 - a. We will work together in a collaborative and transport of manner through the statutory duties established by the Civil Contingencies Act (CCA 2004) and its supporting doctrine and guidance as well as making maximum use of Public Scale. Cooperation Agreements, where appropriate.
 - b. Extant statutory or lead responsibilities remained it be relevant agency.
 - c. We will share information an man ge knowledge intelligently.
 - d. We will focus on decrement the becourage for Norfolk communities.
 - e. We will speak with one voice and communicate clearly, coherently and consistently to Norfolk communities.
 - f. We will explore reaction actures and multi-agency for a to reduce duplication and ensure our activities be efficient and effective.
 - g. We we ensure a particed approach delivering quick wins and set the conditions for achieving lower-term success.
 - h. was "I make evidence-based decisions and anticipate future risk through colla orate anal sis and data sharing.
 - i. We learn from others and our own experiences and seek to identify and share 'best practice's appropriate.
- 5. **Str egic Collaboration Threats and Opportunities.** It is unlikely that any single entity will able to develop projects or solutions alone that mitigate the threats of flooding or to promote the opportunities for better water management. Collaboration (not duplication) between NSFA and Water Resources East (WRE) is essential to a coherent approach across the County of Norfolk. From a water management perspective, WRE and its strategic partners will identify opportunities in the short, medium and long-term to connect fluvial flood risk reduction with water scarcity

³ We will do this in partnership with the Ministry of Housing, Communities and Local Government (MHCLG) or the Cabinet Office, partner authorities in the region and the Emergency Planning College, in the design, training, work up and delivery of the exercise.

⁴ To include an integrated approach to resource planning that considers all potential requests for funding to develop a single and prioritised statement of desired outcomes that all can work to deliver.

opportunities, ideally delivering water quality benefits at the same time. This will predominantly focus on the opportunities to capture and store flood water and make it available for use for example for irrigation, energy production and to drive environmental improvement and natural capital net gain. Key partners in this work, alongside Norfolk local authority colleagues and WRE's Norfolk Water Strategy partners (Anglian Water and The Nature Conservancy) will be landowners, internal drainage boards, local community leaders and environmental Non-Governmental Organisations (NGO).

6. **How we Function**. The NSFA operates across 3 levels (using Civil Contingencies Act doctrinal definitions for each level) – Strategic, Tactical and Operational/Delivery – a schematic representation of how this will be achieved, with broad roles and responsibilities, is shown below: The of A recognises that member organisations and authorities have different priorities, funding arrangements, regulators and statutory obligations. It is incumbent on NSFA members to lighlight to the NSFA their constraints to help the NSFA appreciate how best to work around these for a benefit of local communities. While the NSFA will determine its priorities, it country the statutory and funding frameworks of other bodies to realise these priorities. The vorfolk Country Council (NCC) communications team would use this strategy and action plan to delop a procedure communications and engagement plan.



ASSESSING SUCCESS

- 7. What will access look like? Achieving the stated vision will be the ultimate assessment of the VSFA. On our journey to achieving this vision, the NSFA will assess performance against the inductual objectives (para 3) and the specific actions and tasks (Annex A) and we will work together in a collaborative manner according to our guiding principles (Annex B). On an annual basis (July 1) FA meeting) members will in invited to affirm their commitment to the NSFA and the relivery of collaborative working in accordance with our guiding principles.
- 8. **Universal Stakeholder Buy In.** On an annual basis the stakeholders, who are the constituent members of the NSFA, will commit to work together by formally signing off the annual NSFA Overall Strategy and incorporate within their own organisation's strategy and plans.

_

⁵ For local operational/delivery groups to be successful, there will need to be multiple (to spread the load), probably covering either the district council areas (with a number amalgamated to ensure there aren't too many groups for those of us that cover the whole of Norfolk) or Anglian Water water recycling collection areas. Discussions are underway to see if KL&WN might consider joining Coastal Partnership East and therefore remove the need for a bilateral arrangement between the NSFA and KL&WN on coastal flooding matters.



Agenda Item: 13
Cabinet 26 September 2026
Council Meeting 10 October 2012

Public Space Protection Order - Dog fouling

Report Author(s): Teri Munro

Community Safety Officer

teri.munro@southnorfckandbroadlan

Andrew Grimley

Environmental Protection Manage

andrew.grimley southnorfolka. abroadland.gov.uk

Portfolio: Clean and Safe Environment

Ward(s) Affected: All Wards

Purpose of the Report

This report presents for Cab et approval a proposed new dog fouling and dog restrictions Public Consultation Order under the Anti-social Behaviour, Crime & Policing Act 2014. Lis follows public consultation and would establish replacement of the existing Public Sp. e Protection Order on a like-for-like basis.

Recomme dance

That Cabine or commends to Council approval of the Public Space Protection Order No. as proposed in paragraph 4.7 and Appendix 1 over the geographical areas identified in Appendix 2 for period of three years.

1 SUMMARY

- 1.1 A Public Space Protection Order is the mechanism by which the Council can incentivise people to clean up after their dogs if they have fouled in a public place or have allowed their dogs to enter an enclosed play area without reasonable excuse and can enforce non-compliance. Public Space Protection Orders have maximum duration of three years, and a decision is now required whether to approve a new one, either as proposed or differently worded.
- 1.2 Dog fouling remains a significant environmental concern and nuisarce for residents. The report seeks Cabinet to make a new Public Space Projection Orde to apply to the whole South Norfolk Council administrative are under the Antisocial Behaviour, Crime & Policing Act 2014, requiring persons in control under a firstly to clear up after them if they foul in on any public/projecte land open to use air which the public have access with or without payment include or ut not limited to all public highways (to include verges, footways and footpaths, all public parks, pleasure grounds, sports grounds, playing fields and play areas a disecondly to exclude dogs from enclosed children's play areas.

2 BACKGROUND

- 2.1 A Public Space Protection Order (PSCO) is the principal measure available to councils to combat dog fouling off ading by irresponded dog owners. These are made routinely by councils acrea the country.
- 2.2 The previous Public Space in Stection Order was extended in 2021 applying to the whole administrative as a of South North and Required a person in control of a dog to clean up after it when it fouls in a public place; and excluded dogs from enclosed children's playereas (i.e. close enclosed by a fence) in South Norfolk that are open to the cir, he even sey have a limited duration.
- 2.3 The Order order of the state of the stat
- Before taking a Public Space Protection Order the Council must also be satisfied that the ctivity has a detrimental effect on the quality of life of those in the locality (or its likely that activities will take place and have such an effect); is (or is likely to be persistent or continuing in nature; is (or is likely to be) unreasonable and intenties the restrictions being imposed. The Council must formally consult with the local police and local communities on the proposal to introduce an order.

3 CURRENT POSITION/FINDINGS

3.1 The South Norfolk district enjoys relatively low levels of reports of dog fouling however routine contact with residents tells us that dog fouling remains an issue the public are concerned about.

- 3.2 Dog fouling is unpleasant where it occurs and contact on rare occasions with dog excrement can cause toxocariasis an infection that can lead to dizziness, nausea, asthma and even blindness or seizures.
- 3.3 While most dog owners are caring, responsible individuals, there are still some people who do not clean up after their pets.
- 3.4 Over the previous twelve months the Council has responded to sevent complaints of dog fouling. In this period no fixed penalty notices were issued because offenders could not be identified. However, action was taken a inspect the local areas of concern and reassure local communities as to the council's robust enforcement policy. When offenders are dealt with, a fixed penalty is the may be offered, or the council may decide to prosecute. It small action tends to have the support of the majority of residents.
- 3.5 It should be noted that despite the low rate of fixed penalty notice. Vice, public space protection order signage and bins act as a relinder to dog owners of the penalties of not complying with the order.
- 3.6 A public space protection order allows the council to post anti-fouling signage, place dog waste bins in public areas to issue tred per alty notices or prosecute dog owners who fail to clear up after their pets. The same legal actions can be taken for owners who allow the animal into enclosed children's play areas.

4 PROPOSED ACTION

- 4.1 A public space protect in order calculus for a period of up to 3 years. The Public Spaces Protection Orde No.3 has been drafted as presented in Appendix 1 is made, with a duration for speriod of 3 years. The requirement for a further such Order will be then considered in good time to with a view to future decisions provided for the Anti-social Behaviour, Crime & Policing Act 2014.
- 4.2 Prior to the projection of this report a formal consultation ran from 6th May 2022 until the lune 2021. Parish and Town Councils were consulted with letters sent via chails. Police, Police & Crime Commissioner and Norfolk Highways were consulted via posted letter and the public consultation was carried out via the Council website.
- 4.3 No ejections were raised against the proposed Public Space Protection Order from any consultee or the public via the website. No objections were raised against the proposed public space protection order from any consultee or the public via the website.
- 4.4 Whilst not offering an objection to the proposed public space protection order, Costesssey Town Council did respond expressing views about (a) a perceived absence of dog fouling formal enforcement, (b) notices, signs, and public space protection orders being widely ignored by members of the public, making enforcement essential, and (c) that South Norfolk Council did not have enough enforcement officers to make this public space protection order effective.

- 4.5 Whilst not offering any objection, Hingham Town Council requested that the Council follow the example of some other councils and include in the public space protection order an addition making it an offence not to have sufficient means to clean up after their dog. This suggestion was received after the consultation had closed and would warrant further policy considerations. The Council would need reconsult if wishing to incorporate the suggestion. The existing offence under the Council's previous public space protection order already addresses in its entirety failing to remove dog faeces and, during enforcement, it is not an acceptable excuse that a person in control of dog is not carrying suitable mean of removing the faeces.
- 4.6 No responses were received from the Police Crime & Composioner North Constabulary or Norfolk Highways.
- 4.7 Following the closure of the consultation period, and having considered the responses received, it is proposed that the Public Space Protection of the No.3 is made as set out in Appendix 1.
- 4.8 With the introduction of a new public space protection of a council officers will conduct patrols in areas where reports or hadligence are received that fouling is occurring persistently. Officers will educate uninformated where necessary educate dog owners and will robustly investigate when individuals are identified as not clearing up after their dogs. regulately officers will work with the Council's waste and cleansing services to have or and target any frequently dog fouled areas, with a view to reducing the analysis of public areas that is required.

5 OTHER OPTIONS

The Council could decide to have approve a new public space protection order. This would great the council with limited sanctions or deterrents to deal with irresponsible log owner, tho fail to clear up after their pets. This option is not recommended up to the scale of public concern about dog fouling, the importance of clearliness of the open spaces of South Norfolk, and the fact that dog puling thin such areas can present health issues to residents.

SSUE AND RISKS

- 6.1 **Resturce Implications** Signage is already in place and monitoring/enforcement is business as usual for the Council's Regulatory services.
- 6.2 **Legal Implications** The legislation establishes a particular process for adoption of a Public Space Protection Order. The Public Spaces Protection Order No.3 as proposed is a readily administered legal sanction available to local authorities to tackle irresponsible dog owners with a straightforward enforcement process.
- 6.3 **Equality Implications** No equality implications have been identified. The order would have exemptions for people reliant on assistance dogs.

- 6.4 **Environmental Impact** –The proposed Public Space Protection Order would have a positive environmental impact by establishing clear regulatory offences and penalties, encouraging dog owners keep our open spaces clean and increase compliance, and contributing to cleaner neighbourhoods and environments.
- 6.5 **Crime and Disorder** The proposed Public Space Protection Order will encourage responsible dog owners by providing an easily administered enforcement sanction against irresponsible dog owners.



6.6 **Risks** – Public Space Protection Orders are made under the Anti-smal Behaviour, Crime & Policing Act 2014. Direct offences under the order are difficult to witness however dog fouling is an area where there cone near unversal agreement that public spaces and children's play areas should be kept clearly dog fouling. Having the orders in place allow the council tondvertice the requirement and penalties of a dog owner not clearing up an article animals and to legitimately raise the profile of the authority in the area by regular high usibility patrolling.

7 CONCLUSION

7.1 The adoption of the Public Space Protection Order No.3 as proposed will deter dog fouling offences by irresponsible dog owners and chable enforcement under specific legal requirements. This call protect the pair and wellbeing of our residents and the quality and chapliness of South Norfolk's open spaces.

8 RECOMMENDATIONS

8.1 That Cabinet recommends to Council approval of the Public Space Protection Order No. 3 as proposed in paragraph 4.7 and Appendix 1 over the geographical and as its attified in Appendix 2 for a period of three years.

Background Pape

None

dices

Appendix 🛖 🏲 posed South Norfolk Council Public Space Protection Order No. 3

opendix 7 - Area Map to which the Proposed South Norfolk Council Public Space Protection Order No. 3 would apply.

Appendix 1

South Norfolk District Council 2022

The Anti-Social Behaviour, Crime and Policing Act 2014 Fouling of Land by Dogs

The District of South Norfolk Public Spaces Protection Order No. 3



1. South Norfolk District Council (the Council) hereby makes the following Order:

- a. This Order is made by the Council in exercise of its owers under Section 59 and Chapter 2 of Part 4 of the Anti-Social Behavious Crime and Policing Act 2014 ("the Act") and this Order may be cited at the Social Norfol District Council Public Space Protection Order No.3
- b. The Council is satisfied that:
 - i. activities carried on within the restricted area as defined in Article 2 below, being the fouling a land by logs are for the presence of dogs in enclosed play are a have lad or trackely to have a detrimental effect on the quality blife chose in the area.
 - ii. such activities the bear perestent or continuing nature and the restrictions inposed by this sace are justified.

2. The Restricted Areas

a. This Order relates to all land within the administrative area of the Council, shows the plan in Schedule 1 of this Order, (the Restricted Area). This Order relates to all public/private land open to the air to which the public taye access with or without payment including but not limited to all public highers (to viclude verges, footways, and footpaths), all public parks, learning gruinds, sports grounds, playing fields and play areas.

3. Requirer nts and prohibitions

- a. Fouling failure to remove dog faeces
 - If a dog defecates at any time on land within the restricted area the person who is in control of the dog at that time shall remove the dog's faeces from the land forthwith. This restriction is subject to the exemptions as stated in Article 4.
- b. Exclusion Dog Ban

A person in charge of a dog shall not at any time take the dog into, or permit the dog to enter or remain within, any enclosed play area within the restricted area. This restriction is subject to the exemptions as stated in Article 4.

4. Exemptions

- a. The restrictions and prohibitions defined in Article 3 of this Order shall not apply to a person who:
 - i. is registered as a blind person in a register compiled und Section 29 of the National Assistance Act 1948.
 - ii. is deaf, in respect of a dog trained for deaf pupple are upon which he or she relies for assistance.
 - iii. has a disability that affects their mobility, manual descerie, physical coordination, or ability to lift, carry otherwise move everyday objects, in respect of a dog trained by a mistered parity and upon which they rely for assistance.

5. For the purposes of this Order

- a. A person who habitually has a document their possession shall be considered in charge of the dog at any unless of that time another person is in charge of the dog.
- b. Placing dog factors in a supplie waste disposal receptacle shall be considered officie removal satisfy the requirement of Article 3.
- c. The Council does not consider being unaware of dog defecation (whether by reach or more in the vicinity or otherwise), or not having a device for or otherwise means of removing the faeces as an acceptable reason failing to move the faeces as require by Article 3.

6. Offences

- a. Unter section 67 of the Act, it is an offence for a person, without reasonable xcuse, to do anything that the person is prohibited from doing by a public space protection order or to fail to comply with a requirement to which the person is subject under a public space protection order.
- b. A person failing to comply with a requirement or prohibition set out in Articles 3(a) or 3(b) of this Order shall be guilty of an offence unless he or she has reasonable excuse for failing to do so.
- c. A person guilty of an offence is liable on summary conviction to a fine not exceeding Level 3 on the standard scale.

- d. Pursuant to section 68 of the Act, a Constable or authorised person of the Council, may issue a fixed penalty notice to anyone he or she has reason to believe has committed the offences specified above. This gives the person to whom it is issued the opportunity of discharging any liability to conviction for the offence by payment of a fixed penalty to the Council.
- e. The level of the fixed penalty shall be £100. If the fixed penalty is paid in 10 days following the date of the notice the amount payable is educed to £80.
- f. A person who pays the fixed penalty within the period 14 days for wip the date of the notice may not be convicted of the offer to in represent the fixed penalty notice was issued.

7. Commencement and duration of the Order

a. This Order comes into force on XXXXXXX and sharemattin force until the XXXXX unless extended under section 60 of the Act.

8. Right to Appeal

- a. Any interested person wishing to challenge the validity of this Order must do so within 6 weeks beginning with the date on which this Order is made or, if applicable, valid.
- b. An application under Section 6 of the Anti-Social Behaviour, Crime and Policing Act 2 14 is the High Court.
- c. An irregular that personneans an individual who lives in the restricted area or who works in or visite that area.


Dated

The Conton Council

Was her nto affixed in the presence of

Deputy Monitoring Officer

Officer of the Relevant Service



CABINET CORE AGENDA 2022/23

Date	Key	Title of Report	Responsible Officer	Portfolio Holder	Exempt
26 Sept	Key	Submission of Diss and District Neighbourhood Plan	Richard Squires	John Fuller/ Lisa Neal	_
		Starston Neighbourhood Plan – Consideration of Examiner's Report	Richard Squires	John Fuller Lisa	
		South Norfolk Allocations Scheme – Family Connection	Richard Dunsire	Al' on nas	
	Key	Dog related Public Space Protection Orders	Andrew Grimley Teri Munro	Graid m Minshu	
	Key	Dog Warden Contract Award	Andrew Grin v	araham Minsh	Exempt
	Key	Update of the South Norfolk Local Development Scheme (LDS)	Paul Harris	Jo'r Fuller	
		Tivetshalls Neighbourhood Plan – consideration of examiner's report	Richard quires	John Fuller/ Lisa Neal	
	Key	Annual re-ratification of Strategy for the Norfolk Strategic Flood Alliance	Nick Howard	Graham Minshull	
	Key	Approach to resourcing Fraud ork	Rouge Fincham/ Simon Quilter	Adrian Dearnley	Exempt
	Key	Using Intelligence to achieve a Class Customer Service	Mead Carey / Shaun Crook	Kay Mason Billig	
	Key	Awarding of contract in relation to the mobilisation of the Herizon Centr	Debbie Lorimer	John Fuller	
31 Oct		Submis (Mymo, ham Neighbour and Plan	Richard Squires	John Fuller/Lisa Neal	
	Key	Lance of Development Order Browick Interchalge	Nina Cunningham/ Glen Beaumont	Lisa Neal	Exempt
		Sou Norfolk Co-investment Fund application – Easton Community Centre	Emily Larter	Lisa Neal	
		M Lusiness Case	Corinne Lawrie	Richard Elliott	
		upport the Cost of Living – Part A	Mike Pursehouse	Alison Thomas	
	Key	Business Rates Pool Projects and Expenditure	George Denton	Lisa Neal	
		Findings of the Peer Review team	Sinead Carey/ Ella Howman	John Fuller	

Date	Key	Title of Report	Responsible Officer	Portfolio Holder	Exempt
5 Dec		Best in Class housing phase two development – Temp Accommodation	Richard Dunsire	Alison Thomas	
	Key	Licensing Fees and Charges	Nick Howard	Graham Minshull	Exempt
	Key	Licensing Service Review	Nick Howard	Graham Minshull	Exempt
	Key	Digital Mail Solution	Craig Moore	Kay Mason Billig	=xempt
	Key	Food Safety Service Review	Nick Howard	Grz am I ishull	tbc
		Performance Report Q2 2022/23	Sinead Carey / Helen Hall	Adama Dearley / Koy Mas Billig	
9 Jan		Health and Wellbeing Strategy	Mike vrsehouse	Mison	
	Key	Draft Local Development Order FEP	Nina Cunni, sk.,in/ Glen Beaumont	Thomas Lisa Neal	Exempt
	Key	Commuted Sums Action Plan 3 & CV	Heit Cibley / Sally Hoare	Lisa Neal	
	Key	Housing Development Strategy	elen Skoyles	Lisa Neal	
13 Feb	Key	Greater Norwich, Lyea, ofrastricture Investment Plan	Paul Harris	John Fuller	
20 Mar	Key	Politication Local Development Order	Nina Cunningham/ Glen Beaumont	Lisa Neal	
	Key	Ratification of Local Development Order B wick Interchange	Nina Cunningham/ Glen Beaumont	Lisa Neal	
		P formance Report Q3 2022/23	Sinead Carey / Helen Hall	Adrian Dearnley / Kay Mason Billig	

A key decision is an executive decision which will:

- (a) result in the Council spending, or saving a <u>significant</u> amount compared with the Budget for the service or function the decision relates to; or
- (b) to be <u>significant</u> in terms of its effects on communities living or working in an area, comprising two or more wards in the area of the Council, in that it will:
 - (i) Have a long-term, lasting impact on that community; or
 - (ii) Restrict the ability of individual businesses or residents in that area to undertake particular activities; or
 - (iii) Removes the provision of a service or facility for that community; or
 - (iv) Increases the charges payable by members of the community to provide a rvice or facility by more than 5%; or
 - (v) Have the potential to create significant local controversy or eputational damage to the Council; or
 - (vi) Is a matter that the decision maker considers to be a decision.

When assessing whether or not a decision is a key decision the decision may remute consider all the circumstances of the case. However, a decision which result in a significant at the circumstances of the case. However, a decision which result in a significant at the circumstances of the case. However, a decision which result in a significant at the circumstances of the case. However, a decision which result in a significant at the circumstances of the case. However, a decision which result in a significant at the circumstances of the case. However, a decision which result in a significant at the circumstances of the case.

- (a) the amount spent is £200,000 or more of revenue expenditues:
- (b) savings of £75,000 or more per annum, or
- (c) capital expenditure of £200,000 or more (where decision pakes a commitment for spending over a period of time, it is the total simmitment of the considered to see if it is a key decision).

